Soil Moisture Active Passive (SMAP) Mission

Level 2 Passive Soil Moisture Product Specification Document

Beta Release

Steven Chan R. Scott Dunbar

August 30, 2015

JPL D-72547

Paper copies of this document may not be current and should not be relied on for official purposes. The current version is in the Product Data Management System (PDMS): https://pdms.jpl.nasa.gov/

National Aeronautics and Space Administration



Jet Propulsion Laboratory 4800 Oak Grove Drive Pasadena, California 91109-8099 California Institute of Technology

Copyright 2015 California Institute of Technology. U.S. Government sponsorship acknowledged.

Soil Moisture Active Passive (SMAP) Level 2 Passive Soil Moisture Product Specification Document

Beta Release

Prepared by:		
Steven Chan SMAP L2/3_SM_P Algorithm Lead	Date	
R. Scott Dunbar SMAP Algorithm Development Lead	Date	
Approved by:		
Maher Hanna SMAP SDS Project Element Manager	Date	
Simon Yueh SMAP Project Scientist	Date	

DOCUMENT CHANGE LOG

REVISION	DATE	SECTIONS CHANGED	REASON FOR CHANGE
-	Jun 12, 2014		Initial Release
-	Aug 31, 2015		Beta Release

TBD, TBR, TBS LOG

Section/Page	Description	Due Date
4.3	More accurate estimate of data volume to be determined from simulations	Mar 2013
References	Information on references was updated	Aug 2015

TABLE OF CONTENTS

l	INTRODUCTION	7
	1.1 Identification	7
	1.2 Scope	7
	1.3 THE SMAP MISSION	7
	1.4 Data Products	
	1.5 L2 SM POVERVIEW	
_		
2	DATA PRODUCT ORGANIZATION	
	2.1 FILE FORMAT	
	2.2 HDF5 Notation	
	2.2.1 HDF5 File	
	2.2.2 HDF5 Group	
	2.2.3 HDF5 Dataset	
	2.2.4 HDF5 Datatype	
	2.2.5 HDF5 Dataspace	14
	2.2.6 HDF5 Attribute	14
	2.3 SMAP FILE ORGANIZATION	14
	2.3.1 Structure	14
	2.3.2 Data	14
	2.3.3 Element Types	15
	2.3.4 File Level Metadata	15
	2.3.5 Local Metadata	16
	2.4 Data Definition Standards	17
	2.4.1 Array Representation	18
	2.5 FILL/GAP VALUES	19
	2.6 Flexible Data Design	20
2	EASE-GRID 2.0	22
3		
4	PRODUCT DEFINITION	24
	4.1 Overview	
	4.2 Product Names	24
	4.3 Volume	25
	4.4 L2_SM_P Product Metadata	25
	4.5 Data Structure	36
	4.6 Parameter Definitions	38
	4.6.1 EASE row index	38
	4.6.2 EASE_col_index	38
	4.6.3 latitude	
	4.6.4 longitude	
	4.6.5 tb time seconds	
	4.6.6 tb time utc	
	4.6.7 latitude centroid	
	4.6.8 longitude centroid	
	4.6.9 boresight incidence	
	outsignt_includio	10

	4.6.	tb_h_corrected		
	4.6.	11 tb_v_corrected	41	
	4.6.			
	4.6.13 tb_4_corrected		41	
	4.6.14 tb qual flag h		42	
	4.6.	15 tb_qual_flag_v	43	
	4.6.	16 tb_qual_flag_3	44	
	4.6.	17 tb_qual_flag_4	45	
	4.6.			
	4.6.			
	4.6.2			
	4.6.2	$=1$ $=$ Θ , $=1$ $=$ Θ = 1 $=$ 1		
	4.6.2	_ 0		
	4.6.2			
	4.6.2	_ 1		
	4.6.2			
	4.6.2			
	4.6.2			
	4.6.2			
	4.6.	- -		
	4.6.			
	4.6.	31 roughness_coefficient	53	
5	REF	ERENCES	54	
5.1 Requirements		54		
	5.2 PLANS			
	5.3 ALGORITHM THEORETICAL BASIS DOCUMENTS			
		5.4 PRODUCT SPECIFICATION DOCUMENTS		
	5.5 C	5.5 Others		
6	APP	ENDIX A: ACRONYMS AND ABBREVIATIONS	57	

1 INTRODUCTION

1.1 Identification

This is the Product Specification Document (PSD) for the Level 2 Passive Soil Moisture Product for the Science Data System (SDS) of the Soil Moisture Active Passive (SMAP) project. The product provides gridded data of SMAP radiometer-only soil moisture retrieval, ancillary data, and quality-assessment flags on a 36-km Earth-fixed grid. Only cells that are covered by the actual swath are written into the product.

1.2 Scope

This document describes the file format and data contents of the Level 2 Passive Soil Moisture Product (hereafter referred to as 'L2_SM_P' for brevity) for external software interfaces. The SMAP Science Data Management and Archive Plan Document provides a more comprehensive explanation of this product within the context of the SMAP instrument, algorithms, and software.

1.3 The SMAP Mission

The SMAP mission is a unique mission that combines passive (radiometer) and active (radar) observations to provide global mapping of soil moisture and freeze/thaw state with unprecedented accuracy, resolution, and coverage. The resulting space-based hydrosphere state measurements will improve:

- Understanding of the processes that link the terrestrial water, energy and carbon cycles
- Estimate of global water and energy fluxes at the land surface
- Measurement of net carbon flux in boreal landscapes
- Weather and climate forecast skill
- Flood prediction and drought monitoring capabilities

Table 1 is a summary of the SMAP instrument functional requirements derived from its science measurement needs. The goal is to combine the various positive attributes of the radar and radiometer observations, including spatial resolution, sensitivity to soil moisture, surface roughness, and vegetation, to estimate soil moisture at a resolution of 10 km and freeze-thaw state at a resolution of 1-3 km.

Table 1: SMAP Mission Requirements

Scientific Measurement Requirements	Instrument Functional Requirements	
Soil Moisture:	L-Band Radiometer (1.41 GHz):	
$\sim \pm 0.04 \text{ cm}^3/\text{cm}^3$ volumetric accuracy (1-	Polarization: T _H , T _V , T ₃ , and T ₄	
sigma) in the top 5 cm for vegetation water	Resolution: 40 km	
$content \le 5 \text{ kg/m}^2$	Radiometric Uncertainty*: 1.3 K	
Hydrometeorology at ~10 km resolution	L-Band Radar (1.26 and 1.29 GHz):	
Hydroclimatology at ~40 km resolution	Polarization: VV, HH, HV (or VH)	
	Resolution: 10 km	
	Relative accuracy*: 0.5 dB (VV and	
	HH)	
	Constant incidence angle** between	
	35° and 50°	
Freeze/Thaw State:	L-Band Radar (1.26 GHz & 1.29	
Capture freeze/thaw state transitions in	<u>GHz)</u> :	
integrated vegetation-soil continuum with two-	Polarization: HH	
day precision at the spatial scale of landscape	Resolution: 3 km	
variability (~3 km)	Relative accuracy*: 0.7 dB (1 dB per	
	channel if 2 channels are used)	
	Constant incidence angle** between	
	35° and 50°	
Sample diurnal cycle at consistent time of day	Swath Width: ~1000 km	
(6 am/6 pm Equator crossing);	Minimize Faraday rotation	
Global, ~3 day (or better) revisit;	(degradation factor at L-band)	
Boreal, ~2 day (or better) revisit		
Observation over minimum of three annual	Baseline three-year mission life	
cycles		
* Includes precision and calibration stability		
** Defined without regard to local topographic v	rariation	

The SMAP instrument incorporates an L-band radar and an L-band radiometer that share a single feedhorn and parabolic mesh reflector. As shown in Figure 1, the reflector is offset from nadir and rotates about the nadir axis at 14.6 rpm (nominal), providing a conically scanning antenna beam with a surface incidence angle of approximately 40°. The provision of constant incidence angle across the swath simplifies data processing and enables accurate repeat-pass estimates of soil moisture and freeze/thaw change. The reflector has a diameter of 6 m, providing a radiometer 3 dB antenna footprint of 40 km (root-ellipsoidal-area). The real-aperture radar footprint is 30 km, defined by the two-way antenna beamwidth. The real-aperture radar and radiometer data will be collected globally during both ascending and descending passes.

To obtain the desired high spatial resolution, the radar employs range and Doppler discrimination. The radar data can be processed to yield resolution enhancement to 1-3 km spatial resolution over the outer 70% of the 1000-km swath. Data volume constraints prohibit the downlinking of the entire radar data acquisition. Radar measurements that enable high-

resolution processing will be collected during the morning overpass over all land regions as well as over surrounding coastal oceans. During the evening overpass, data north of 45° N will be collected and processed to support robust detection of landscape freeze/thaw transitions. The SMAP baseline orbit parameters are:

- Orbit altitude: 685 km (2-3 day average revisit globally and 8-day exact repeat)
- Inclination: 98 degrees, sun-synchronous
- Local time of ascending node: 6 pm (6 am descending local overpass time)

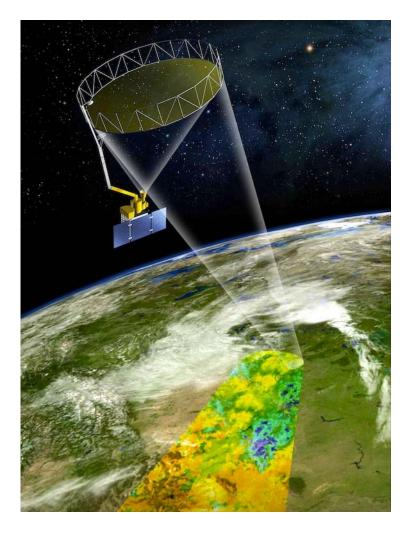


Figure 1: The SMAP mission concept consists of an L-band radar and radiometer sharing a single spinning 6-m mesh antenna in a sun-synchronous dawn / dusk orbit.

The SMAP radiometer measures the four Stokes parameters, T_H , T_V , T_3 , and T_4 at 1.41 GHz. The T_H and T_V channels are the pure horizontally and vertically polarized brightness temperatures. The cross-polarized T_3 -channel measurement can be used to correct for possible Faraday rotation caused by the ionosphere. Mission planners expect that the selection of the 6 am sun-synchronous SMAP orbit should minimize the effect of Faraday rotation.

Anthropogenic Radio Frequency Interference (RFI), principally from ground-based surveillance radars, can contaminate both radar and radiometer measurements at L-band. Early measurements and results from ESA's Soil Moisture and Ocean Salinity (SMOS) mission indicate that in some regions RFI is present and detectable. The SMAP radar and radiometer electronics and algorithms include design features to mitigate the effects of RFI. The SMAP radar utilizes selective filters and an adjustable carrier frequency to tune to predetermined RFI-free portions of the spectrum while on orbit. The SMAP radiometer will implement a combination of time and frequency diversity, kurtosis detection, and use of T₄ thresholds to detect and where possible mitigate RFI.

1.4 Data Products

The SMAP mission will generate 15 different data products. The products represent four levels of data processing. Level 1 products contain instrument related data. Level 1 products appear in granules that are based on half orbits of the SMAP satellite. The Northernmost and Southernmost orbit locations demarcate half orbit boundaries. Level 2 products contain output from geophysical retrievals that are based on instrument data. Level 2 products also appear in half orbit granules. Level 3 products contain global output of the Level 2 geophysical retrievals for an entire day. Level 4 products contain output from geophysical models that employ SMAP data

Table 2 lists the standard SMAP data products. The table specifies two sets of short names. The SMAP Mission product short names were adopted by the SMAP mission to identify products. Users will find those short names in SMAP mission documentation, SMAP product file names and in the product metadata. The Data Centers will use ECS short names to categorize data products in their local databases. ECS short names will also appear in SMAP product metadata.

Table 2: Standard SMAP data products

SMAP Product	ECS	Description	Granularity
Short Name	Short Name	Description	Granularity
L1A_Radar	SPL1AA	Parsed radar instrument telemetry	
L1A_Radiometer	SPL1AP	Parsed radiometer instrument telemetry	
L1B_S0_LoRes	SPL1BS0	Low resolution radar σ_0 in time order	Half orbit
L1C_S0_HiRes	SPL1CS0	High resolution radar σ_0 on swath grid	Half orbit
L1B_TB	SPL1BTB	Radiometer T _B in time order	Half orbit
L1C_TB	SPL1CTB	Radiometer T _B on Earth-fixed grids	Half orbit
L2_SM_A	SPL2SMA	Radar soil moisture	Half orbit
L2_SM_P	SPL2SMP	Radiometer soil moisture	Half orbit
L2_SM_AP	SPL2SMAP	Radar-radiometer soil moisture	Half orbit
L3_FT_A	SPL3FTA	Daily global composite freeze/thaw state	North of 45°N
L3_SM_A	SPL3SMA	Daily global composite radar soil moisture	Global
L3_SM_P	SPL3SMP	Daily global composite radiometer soil moisture	Global

L3_SM_AP	SPL3SMAP	Daily global composite radar-radiometer soil moisture	Global
L4_SM	SPL4TSM	Surface and root-zone soil moisture	Global
L4_C	SPL4C	Carbon net ecosystem exchange	North of 45°N

1.5 L2_SM_P Overview

The SMAP L2_SM_P product is derived from the SMAP L1C_TB product, which represents gridded data of SMAP Level 1B radiometer observations, ancillary data, and quality-assessment flags. To generate the standard L2_SM_P product the processing software ingests half-orbit granules of the L1C_TB product data. The ingested data are then inspected for retrievability according to input data quality, ancillary data availability, and land surface conditions. When retrievability criteria are met, the software invokes the baseline retrieval algorithm along with other option algorithms to generate soil moisture retrieval fields¹. Only cells that are covered by the actual swath for a given projection are written in the product.

The final L2_SM_P product contains gridded data of SMAP passive soil moisture retrieval, ancillary data, and quality-assessment flags on the 36-km global cylindrical Equal-Area Scalable Earth Grid 2.0 (a.k.a. EASE-Grid 2.0) designed by the National Snow and Ice Data Center (NSIDC) for SMAP.

-

¹ As of beta-level release both baseline and option algorithms are executed and their results are stored in separate soil moisture retrieval fields in the product. It is anticipated that once the product meets the expected accuracy requirement only the soil moisture retrieval field from the operational algorithm will be written out in the product.

2 DATA PRODUCT ORGANIZATION

2.1 File Format

All SMAP standard products are in the Hierarchical Data Format version 5 (HDF5). The HDF5 is a general-purpose file format and programming library for storing scientific data. The National Center for Supercomputing Applications (NCSA) at the University of Illinois developed HDF to help scientists share data more easily. Use of the HDF library enables users to read HDF files regardless of the underlying computing environments. HDF files are equally accessible in Fortran, C/C++, and other high-level computation packages such as IDL or MATLAB.

The HDF Group, a spin-off organization of the NCSA, is responsible for development and maintenance of HDF. Users should reference The HDF Group website at http://www.hdfgroup.org to download HDF software and documentation.

2.2 HDF5 Notation

HDF5 represents a significant departure from the conventions of previous versions of HDF. The changes that appear in HDF5 provide flexibility to overcome many of the limitations of previous releases. The basic building blocks have been largely redefined, and are more powerful but less numerous. The key concepts of the HDF5 Abstract Data Model are Files, Groups, Datasets, Datatypes, Attributes and Property Lists. The following sections provide a brief description of each of these key HDF5 concepts.

2.2.1 **HDF5 File**

A File is the abstract representation of a physical data file. Files are containers for HDF5 Objects. These Objects include Groups, Datasets, and Datatypes.

2.2.2 HDF5 Group

Groups provide a means to organize the HDF5 Objects in HDF5 Files. Groups are containers for other Objects, including Datasets, named Datatypes and other Groups. In that sense, groups are analogous to directories that are used to categorize and classify files in standard operating systems.

The notation for files is identical to the notation used for Unix directories. The root Group is "/". A Group contained in root might be called "/myGroup." Like Unix directories, Objects appear in Groups through "links". Thus, the same Object can simultaneously be in multiple Groups.

2.2.3 HDF5 Dataset

The Dataset is the HDF5 component that stores user data. Each Dataset associates with a Dataspace that describes the data dimensions, as well as a Datatype that describes the basic unit of storage element. A Dataset can also have Attributes.

2.2.4 HDF5 Datatype

A Datatype describes a unit of data storage for Datasets and Attributes. Datatypes are subdivided into Atomic and Composite Types.

Atomic Datatypes are analogous to simple basic types in most programming languages. HDF5 Atomic Datatypes include Time, Bitfield, String, Reference, Opaque, Integer, and Float. Each atomic type has a specific set of properties. Examples of the properties associated with Atomic Datatypes are:

- Integers are assigned size, precision, offset, pad byte order, and are designated as signed or unsigned.
- Strings can be fixed or variable length, and may or may not be null-terminated.
- References are constructs within HDF5 Files that point to other HDF5 Objects in the same file.

HDF5 provides a large set of predefined Atomic Datatypes. Table 3 lists the Atomic Datatypes that are used in SMAP data products.

HDF5 Atomic Datatypes	Description
H5T_STD_U8LE	unsigned, 8-bit, little-endian integer
H5T_STD_U16LE	unsigned, 16-bit, little-endian integer
H5T_STD_U32LE	unsigned, 32-bit, little-endian integer
H5T_STD_U64LE	unsigned, 64-bit, little-endian integer
H5T_STD_I8LE	signed, 8-bit, little-endian integer
H5T_STD_I16LE	signed, 16-bit, little-endian integer
H5T_STD_I32LE	signed, 32-bit, little-endian integer
H5T_STD_I64LE	Signed, 64-bit, little-endian integer
H5T_IEEE_F32LE	32-bit, little-endian, IEEE floating point
H5T_IEEE_F64LE	64-bit, little-endian, IEEE floating point
H5T_C_S1	character string made up of one or more bytes

Table 3: HDF5 Atomic Datatypes

Composite Datatypes incorporate sets of Atomic datatypes. Composite Datatypes include Array, Enumeration, Variable Length and Compound.

- The Array Datatype defines a multi-dimensional array that can be accessed atomically.
- Variable Length presents a 1-D array element of variable length. Variable Length Datatypes are useful as building blocks of ragged arrays.

• Compound Datatypes are composed of named fields, each of which may be dissimilar Datatypes. Compound Datatypes are conceptually equivalent to structures in the C programming language.

Named Datatypes are explicitly stored as Objects within an HDF5 File. Named Datatypes provide a means to share Datatypes among Objects. Datatypes that are not explicitly stored as Named Datatypes are stored implicitly. They are stored separately for each Dataset or Attribute they describe. None of the SMAP data products employ Enumeration or Compound data types.

2.2.5 **HDF5 Dataspace**

A Dataspace describes the rank and dimension of a Dataset or Attribute. For example, a "Scalar" Dataspace has a rank of 1 and a dimension of 1. Thus, all subsequent references to "Scalar" Dataspace in this document imply a single dimensional array with a single element.

Dataspaces provide considerable flexibility to HDF5 products. They incorporate the means to subset associated Datasets along any or all of their dimensions. When associated with specific properties, Dataspaces also provide the means for Datasets to expand as the application requires.

2.2.6 HDF5 Attribute

An Attribute is a small aggregate of data that describes Groups or Datasets. Like Datasets, Attributes are also associated with a particular Dataspace and Datatype. Attributes cannot be subsetted or extended. Attributes themselves cannot have Attributes.

2.3 SMAP File Organization

2.3.1 Structure

SMAP data products follow a common convention for all HDF5 Files. Use of this convention provides uniformity of data access and interpretation.

The SMAP Project uses HDF5 Groups to provide an additional level of data organization. All metadata that pertain to the complete data granule are members of the "/Metadata" Group. All other data are organized within Groups that are designed specifically to handle the structure and content of each particular data product.

2.3.2 **Data**

All data in HDF5 files are stored in individual Datasets. All of the Datasets in an SMAP product are assigned to an HDF5 Group. A standard field name is associated with each Dataset. The field name is a unique string identifier. The field name corresponds to the name of the data element the Dataset stores. This document lists these names with the description of each data element that they identify.

Each Dataset is associated with an HDF5 Dataspace and an HDF5 Datatype. They provide a minimally sufficient set of parameters for reading the data using standard HDF5 tools.

2.3.3 Element Types

SMAP HDF5 employs the Data Attribute "Type" to classify every data field as a specific data type. The "Type" is an embellishment upon the standard HDF5 Datatypes that is designed specifically to configure SMAP data products.

Table 4 lists all of the "Type" strings that appear in the SMAP data products. The table maps each SMAP "Type" to a specific HDF5 Datatype in both the HDF5 file and in the data buffer. The table also specifies the common conceptual data type that corresponds to the "Type" in SMAP executable code.

Type	HDF5 Datatype (File)	HDF5 Datatype (Buffer)	Conceptual Type
Unsigned8	H5T_STD_U8LE	H5T_NATIVE_UCHAR	unsigned integer
Unsigned16	H5T_STD_U16LE	H5T_NATIVE_USHORT	unsigned integer
Unsigned24	H5T_STD_U16LE,	H5T_NATIVE_INT	unsigned integer
	with precision set to 24		
	bits, and size set to 3		
	bytes.		
Unsigned32	H5T_STD_U32LE	H5T_NATIVE_UINT	unsigned integer
Unsigned64	H5T_STD_U64LE	H5T_NATIVE_ULLONG	unsigned integer
Signed8	H5T_STD_I8LE	H5T_NATIVE_SCHAR	signed integer
Signed16	H5T_STD_I16LE	H5T_NATIVE_SHORT	signed integer
Signed32	H5T_STD_I32LE	H5T_NATIVE_INT	signed integer
Signed64	H5T_STD_I64LE	H5T_NATIVE_LLONG	signed integer
Float32	H5T_IEEE_F32LE	H5T_NATIVE_FLOAT	floating point
Float64	H5T_IEEE_F64LE	H5T_NATIVE_DOUBLE	floating point
FixLenStr	H5T_C_S1	H5T_NATIVE_CHAR	character string
VarLenStr	H5T_C_S1, where the	H5T_NATIVE_CHAR	character string
	length is set to	_	
	H5T_VARIABLE		

Table 4: Element Type Definitions

SMAP HDF5 files employ two different types of string representation. "VarLenStr" are strings of variable length. "VarLenStr" provides greater flexibility to represent character strings. In an effort to make SMAP HDF5 more friendly to users who wish to use netCDF software, SMAP products restrict the use of "VarLenStr". "FixLenStr" are strings with a prescribed fixed-length. "FixLenStr" are useful for fixed length strings that are stored in large multi-dimension array. UTC time stamps are an excellent example of the type of data that store well in a "FixLenStr".

2.3.4 File Level Metadata

All metadata that describe the full content of each granule of the SMAP data product are stored within the explicitly named "/Metadata" Group. SMAP metadata are handled using exactly the

same procedures as those that are used to handle SMAP data. The contents of each Attribute that stores metadata conform to one of the SMAP Types. Like data, each metadata element is also assigned a shape. Most metadata elements are stored as scalars. A few metadata elements are stored as arrays.

SMAP data products represent file level metadata in two forms. One form appears in one or more Attributes within the Metadata Group. Combined, those Attributes contain a complete representation of the product metadata. The content conforms to the ISO 19115-2 models in ISO 19139 compliant XML.

The second form of the metadata appears in a set of HDF5 Groups under the "/Metadata" Group. Each of these HDF5 Groups represents one of the major classes in the ISO 19115-2 model. These HDF5 Groups contain a set of HDF5 Attributes. Each HDF5 Attributes represents a specific ISO attribute of the associated ISO class. Although this representation inherits design from the ISO model, it does not completely conform to the model. In many cases, the names of the HDF5 Attributes match those used in the ISO model. In some situations, names were changed to provide greater clarity to SMAP users who are not familiar with the ISO model. Furthermore, to ease metadata searches, the structure of Groups within Groups was limited to four levels

2.3.5 Local Metadata

valid min

FillValue

SMAP standards incorporate additional metadata that describe each HDF5 Dataset within the HDF5 file. Each of these metadata elements appear in an HDF5 Attribute that is directly associated with the HDF5 Dataset. Wherever possible, these HDF5 Attributes employ names that conform to the Climate and Forecast (CF) conventions. Table 5 lists the CF names for the HDF5 Attributes that SMAP products typically employ.

 CF Compliant Attribute Name
 Description
 Required?

 units
 Units of measure.
 Yes

 The largest valid value for any element in the Dataset. The data type in valid_max matches the type of the associated Dataset. Thus, if the associated Dataset stores float32 values, the corresponding valid max will also be float32.
 No

The smallest valid value for any element in the Dataset. The data type in valid min matches the

No

Yes for all

numeric

data types

type of the associated Dataset. Thus, if the

associated Dataset stores float32 values, the corresponding valid min will also be float32.

Specification of the value that will appear in the

undefined. The data type of FillValue matches

Table 5: SMAP Specific Local Attributes

Dataset when an element is missing or

CF Compliant Attribute Name	Description	Required?
	the type of the associated Dataset. Thus, if the associated Dataset stores float32 values, the corresponding _FillValue will also be float32.	
long_name	A descriptive name that clearly describes the content of the associated Dataset.	Yes
coordinates	Identifies auxiliary coordinate variables in the data product.	No
flag_values	Provides a list of flag values that appear in bit flag variables. Should be used in conjunction with local HDF5 attribute <i>flag_meanings</i> . Only appears with bit flag variables.	No
flag_masks	Provides a list of bit fields that express Boolean or enumerated flags. Only appears with bit flag variables or enumerated data types.	No
flag_meanings	Provides descriptive words or phrases for each potential bit flag value. Should be used in conjunction with local HDF5 attribute <i>flag_values</i> .	No

2.4 Data Definition Standards

Section 4.6 of this document specifies the characteristics and definitions of every data element stored in this SMAP data product. Table 6 defines each of the specific characteristics that are listed in that section of this document. Some of these characteristics correspond with the SMAP HDF5 Attributes that are associated with each Dataset. Data element characteristics that correspond to SMAP HDF5 Attributes bear the same name. The remaining characteristics are descriptive data that help users better understand the data product content.

In some situations, a standard characteristic may not apply to a data element. In those cases, the field contains the character string 'n/a'. Hexadecimal representation sometimes indicates data content more clearly. Numbers represented in hexadecimal begin with the character string '0x'.

Table 6: Data Element Characteristic Definitions

Characteristic	Definition	
Type	The data representation of the element within the storage medium. The	
	storage class specification must conform to a valid SMAP type. The	
	first column in table 3 lists all of the valid values that correspond to this	
	characteristic.	
Shape	The name of the shape data element that specifies the rank and	
	dimension of a particular data set.	
Valid_max	The expected minimum value for a data element. In most instances,	
	data element values never fall below this limit. However, some data	

Characteristic	Definition
	elements, particularly when they do not reflect normal geophysical
	conditions, may contain values that fall below this limit.
Valid_min	The expected maximum value for a data element. In most instances,
	data element values never exceed this limit. However, some data
	elements, particularly when they do not reflect normal geophysical
	conditions, may contain values that exceed this limit.
Valid Values	Some data elements may store a restricted set of values. In those
	instances, this listing specifies the values that the data element may
	store.
Nominal	Some data elements have an expected value. In those instances, this
Value	listing provides that expected value. Nominal values are particularly
	common among a subset of the metadata elements.
String Length	This characteristic specifies the length of the data string that represents
	a single instance of the data element. This characteristic appears
	exclusively for data elements of FixLenStr type.
Units	Units of measure. Typical values include "deg", "deg C", "Kelvins",
	"m/s", "m", "m**2", "s" and "counts".

2.4.1 **Array Representation**

This document employs array notation to demonstrate and clarify the correspondence among data elements in different product data elements. The array notation adopted in this document is similar to the standards of the Fortran programming language. Indices are one based. Thus, the first index in each dimension is one. This convention is unlike C or C++, where the initial index in each dimension is zero. In multidimensional arrays, the leftmost subscript index changes most rapidly. Thus, in this document, array elements ARRAY(15,1,5) and ARRAY(16,1,5) are stored contiguously.

HDF5 is designed to read data seamlessly regardless of the computer language used to write an application. Thus, elements that are contiguous using the dimension notation in this document will appear in contiguous locations in arrays for reading applications in any language with an HDF5 interface.

This document differentiates among array indices based on relative contiguity of storage of elements referenced with consecutive numbers in that index position. A faster or fastest moving index implies that the elements with consecutive numbers in that index position are stored in relative proximity in memory. A slower or slowest moving index implies that the elements referenced with consecutive indices are stored more remotely in memory. For instance, given array element ARRAY(15,1,5) in Fortran, the first index is the fastest moving index and the third index is the slowest moving index. On the other hand, given array element array[4][0][14] in C, the first index is the slowest moving index and the third index is the fastest moving index.

2.5 Fill/Gap Values

SMAP data products employ fill and gap values to indicate when no valid data appear in a particular data element. Fill values ensure that data elements retain the correct shape. Gap values locate portions of a data stream that do not appear in the output data file.

Fill values appear in the SMAP L2_SM_P Product when the L2_SM_P SPS can process some, but not all, of the input data for a particular swath grid cell. Fill data may appear in the product in any of the following circumstances:

- One of Science Production Software (SPS) executables that generate the SMAP L2_SM_P Product is unable to calculate a particular science or engineering data value. The algorithm encounters an error. The error disables generation of valid output. The SPS reports a fill value instead.
- Some of the required science or engineering algorithmic input are missing. Data over the region that contributes to particular grid cell may appear in only some of the input data streams. Since data are valuable, the L2_SM_P Product records any outcome that can be calculated with the available input. Missing data appear as fill values.
- Non-essential information is missing from the input data stream. The lack of nonessential information does not impair the algorithm from generating needed output. The missing data appear as fill values.
- Fill values appear in the input radiometer L1C_TB product.

SMAP data products employ a specific set of data values to connote that an element is fill. The selected values that represent fill are dependent on the data type. Table 7 lists the values that represent fill in SMAP products based on data type:

Туре	Value	Pattern
Float32, Float64	-9999.0	Large, negative number
Signed8, NormSigned8	-127	Type minimum + 1
Signed16, NormSigned16	-32767	Type minimum + 1
Signed24	-8388607	Type minimum + 1
Signed32	-2147483647	Type minimum + 1
Signed64	-9223372036854775807	Type minimum + 1
Unsigned8	254	Type maximum - 1
Unsigned16	65534	Type maximum - 1
Unsigned24	16777214	Type maximum - 1
Unsigned32	4294967294	Type maximum - 1
Unsigned64	18446744073709551614	Type maximum - 1
FixedLenString, VarLenString	N∖A	Not available

Table 7: Fill Values in SMAP Data Products

No valid value in the L2_SM_P product is equal to the values that represent fill. If any exceptions should exist in the future, the L2_SM_P content will provide a means for users to discern between elements that contain fill and elements that contain genuine data values. This

document will also contain a description of the method used to ascertain which elements are fill and which elements are genuine.

The L2_SM_P product records gaps when entire frames within the time span of a particular data granule do not appear. Gaps can occur under one of two conditions:

- One or more complete frames of data are missing from all data streams.
- The subset of input data that is available for a particular frame is not sufficient to process any frame output.

The L1C_TB Product records gaps in the product level metadata. The following conditions will indicate that no gaps appear in the data product:

- Only one instance of the attributes *Extent/rangeBeginningDateTime* and *Extent/rangeEndingDateTime* will appear in the product metadata.
- The character string stored in metadata element *Extent/rangeBeginningDateTime* will match the character string stored in metadata element *OrbitMeasuredLocation/halfOrbitStartDateTime*.
- The character string stored in metadata element *Extent/rangeEndingDateTime* will match the character string stored in metadata element *OrbitMeasuredLocation/halfOrbitStopDateTime*.

One of two conditions will indicate that gaps appear in the data product:

- The time period covered between *Extent/rangeBeginningDateTime* and *Extent/RangeEndingDateTime* does not cover the entire half orbit as specified in *OrbitMeasuredLocation/halfOrbitStartDateTime* and *OrbitMeasuredLocation/halfOrbitStartDateTime*.
- More than one pair of *Extent/rangeBeginningDateTime* and *Extent/rangeEndingDateTime* appears in the data product. Time periods within the time span of the half orbit that do not fall within the sets of *Extent/rangeBeginningDateTime* and *Extent/rangeEndingDateTime* constitute data gaps.

2.6 Flexible Data Design

HDF5 format gives the SMAP Level Products a high degree of flexibility. This flexibility in turn gives SMAP end product users the capability to write software that does not need to be modified to accommodate unforeseeable changes in the SMAP products. Since changes to the products are certain to take place over the life of the SMAP mission, users are encouraged to use software techniques that take advantage of some of the features in HDF5.

For example, users can write a product reader that selects only those product data elements they wish to read from an SMAP Level Product file. With the appropriate design, this software will not need to change, regardless of the number, the size, or the order of the current data product entries. Indeed, the only changes users need to implement would take place if they should choose to read a newly defined data element after a product upgrade.

For those users who wish to extract a specific subset of the data from an SMAP Product, the HDF5 routines H5Dopen and H5Dread (h5dopen_f and h5dread_f in FORTRAN) are very useful. H5Dopen requires two input parameters, the first is an HDF5 file/group identifier, the

second is a character string that contains the name of a Dataset. H5Dopen returns the identifier for the specified Dataset in the product file. HDF5 routine H5Dread then uses the Dataset identifier to fetch the contents. H5Dread places the contents of the Dataset in a specified output variable.

Once the data element is located and read, users can generate standardized code that reads the metadata associated with each element. Users of the SMAP Level Products should employ the same methods to read metadata and standard data elements.

3 EASE-Grid 2.0

The data in the SMAP L2_SM_P product are presented on a 36-km global cylindrical projection. The projection is based on the NSIDC's EASE-Grid 2.0 specifications for SMAP. The EASE-Grid 2.0 has a flexible formulation. By adjusting one scaling parameter it is possible to generate a family of multi-resolution grids that "nest" within one another. The nesting can be made "perfect" in that smaller grid cells can be tessellated to form larger grid cells, as shown in Fig. 2.

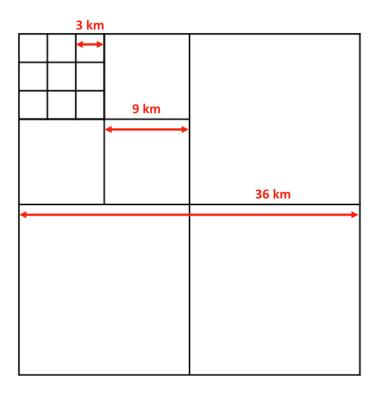


Figure 2: Perfect nesting in EASE-Grid 2.0 – smaller grid cells can be tessellated to form larger grid cells.

This feature of perfect nesting provides SMAP data products with a convenient common projection for both high-resolution radar observations and low-resolution radiometer observations, as well as their derived geophysical products.

A nominal EASE-Grid 2.0 dimension of 36 km has been selected for the L1C_TB and L2/3_SM_P products. This spatial scale is close to the 40-km resolution of the radiometer footprint and it scales conveniently with the 3 km and 9 km grid dimensions that have been selected for the radar (L2/3_SM_A) and combined radar/radiometer (L2/3_SM_AP) soil moisture products, respectively. A comparison of EASE-Grid 2.0 at these three grid resolutions is shown in Fig. 3.

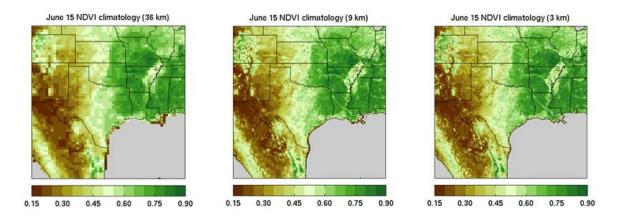


Figure 3: Example of ancillary NDVI climatology data displayed on the SMAP 36-km, 9-km, and 3-km grids.

The 36-km global cylindrical EASE-Grid 2.0 projection is shown in Fig. 4 below. Each grid cell has a nominal area of about $36 \times 36 \text{ km}^2$, regardless of longitudes and latitudes. Under this projection, all global data arrays have dimensions of 406 rows and 964 columns.

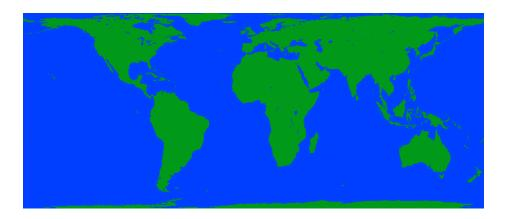


Figure 4: Global Cylindrical EASE-Grid 2.0 projection (Figure credited to NSIDC)

4 PRODUCT DEFINITION

4.1 Overview

The SMAP L2_SM_P product is derived from the SMAP L1C_TB product, which represents gridded data of SMAP Level 1B radiometer observations, ancillary data, and quality-assessment flags. To generate the standard L2_SM_P product the processing software ingests half-orbit granules of the L1C_TB product data. The ingested data are then inspected for retrievability according to input data quality, ancillary data availability, and land surface conditions. When retrievability criteria are met, the software invokes the baseline retrieval algorithm along with other option algorithms to generate soil moisture retrieval fields². Only cells that are covered by the actual swath for a given projection are written in the product.

4.2 Product Names

L2 SM P data product file names conform to the following convention:

SMAP_L2_SM_P_[Orbit Number]_[A|D]_[First Date/Time Stamp]_[Composite Release ID] [Product Counter].[extension]

Example: SMAP L2 SM P 00934 D 20141225T074951 R00400 002.h5

Orbit Number A five-digit sequential number of the orbit flown by the SMAP

spacecraft when the data was acquired. Orbit 0 begins at launch.

Half Orbit Designator

'D' for 6:00 am descending pass; 'A' for 6:00 pm ascending pass

First Date/Time

Stamp

Date/time stamp in Universal Coordinated Time (UTC) of the first data element that appears in the product. The stamp conforms to the

YYYYMMDDThhmmss convention.

Composite Release ID An ID that incorporates changes to any processing condition that might impact product results. The Composite Release ID contains three other shorter ID's: [R][Launch Indicator][Major ID][Minor ID]. The Launch Indicator distinguishes between pre-launch or pre-instrument commissioned data. ('0' for simulated or preliminary observations whereas '1' for observations at or after the time of instrument commissioning) A two-digit Major ID indicates major

² As of beta-level release both baseline and option algorithms are executed and their results are stored in separate soil moisture retrieval fields in the product. It is anticipated that once the product meets the expected accuracy requirement only the soil moisture retrieval field from the operational algorithm will be written out in the product.

releases due to changes in algorithm or processing approach. A two-digit Minor ID indicates minor releases due to changes not

considered by a change in Major ID.

Product A three-digit counter that tracks the number of times that a

Counter particular product type for a specific half orbit has been generated.

Extension '.h5' for science product data and '.qa' for QA product data.

4.3 Volume

The following estimates represent the combined data volume of metadata and the actual science data of the product:

Daily volume: 36.63 MBytes

Yearly volume: 13.05 GBytes

4.4 L2_SM_P Product Metadata

The metadata elements in the L2_SM_P product appear in two forms. One form appears in one or more Attributes within the Metadata Group. Combined, those Attributes contain a complete representation of the product metadata. The content conforms to the ISO 19115-2 models in ISO 19139 compliant XML.

The second form of the metadata appears in a set of HDF5 groups under the Metadata Group. Each of these HDF5 Groups represents one of the major classes in the ISO structure. These groups contain a set of HDF5 attributes. Each HDF5 Attribute set represents a specific ISO attribute of the associated ISO class. Although this representation inherits design from the ISO model, it does not completely conform to the model. In many cases, the names of the HDF5 Attributes match those used in the ISO model. In some situations, names were changed to provide greater clarity to SMAP users who are not familiar with the ISO model. Furthermore, to ease metadata searches, the structure of Groups within Groups was limited to four levels.

Table 8 describes the subgroups of the Metadata group, and the attributes within each group. The first column of table 8 specifies a major class in the ISO 19115 metadata model. The second column provides the name of the HDF5 Group under "/Metadata" where attributes associated with the corresponding class will appear. The third column lists the names of the subgroups and attributes where specific metadata values appear. The fourth column provides valid values for each element. Constant values appear with no diacritical marks. Variable values are encapsulated by carats \Leftrightarrow . All of the metadata elements that appear in table 8 should also appear in every L2 SM P Product file.

Table 8: Granule Level Metadata in the L2_SM_P Product

Representative ISO Class	SMAP HDF5 Metadata Subgroup	SMAP HDF5 Subpath	SMAP HDF5 Attribute	Definition
			antennaRotationRate	<pre><the (rpm)="" antenna="" in="" minute="" per="" rate="" revolution="" rotation=""></the></pre>
		platform	description	The SMAP observatory houses an L-band radiometer that operates at 1.40 GHz and an L-band radar that operates at 1.26 GHz. The instruments share a rotating reflector antenna with a 6 meter aperture that scans over a 1000 km swath. The bus is a 3 axis stabilized spacecraft that provides momentum compensation for the rotating antenna.
			identifier	SMAP
MD_AcquisitionInformation	AcquisitionInformation	radar, radiometer	description	The SMAP radar instrument employs an L-band conically scanned system and SAR processing techniques to achieve moderate resolution (1 km) backscatter measurements over a very wide 1000 km swath.
			identifier	SMAP SAR
			type	L-band Synthetic Aperture Radar
		platformDocument, radarDocument, radiometerDocument	edition	<the available="" document,="" edition="" general="" if="" of="" public.="" publication="" reference="" the="" to=""></the>
			publicationDate	<the date="" of="" publication="" reference<br="" the="">document, if available to the general public.></the>
			title	<the available="" document,="" general="" if="" of="" public.="" publication="" reference="" the="" title="" to=""></the>
DQ_DataQuality	DataQuality	DomainConsistency	evaluationMethodType	<the data="" evaluation<br="" of="" quality="" type="">method. "directInternal" means the method of evaluating the quality of a dataset based</the>

				on inspection of items within the dataset, where all data required is internal to the dataset being evaluated.>
			measureDescription	<the description="" domain<br="" of="" the="">Consistency measurement.></the>
			nameOfMeasure	<the measurements="" name="" of="" the=""></the>
			unitOfMeasure	Percent
			value	<a 0="" 100="" and="" between="" measure="">
			evaluationMethodType	<the "directinternal"="" a="" all="" based="" being="" data="" dataset="" dataset,="" evaluated.="" evaluating="" evaluation="" inspection="" internal="" is="" items="" means="" method="" method.="" of="" on="" quality="" required="" the="" to="" type="" where="" within=""></the>
		CompletenessOmission	measureDescription	<the completeness<="" description="" of="" p="" the=""> Omission measurement.></the>
			nameOfMeasure	Percent of Missing Data
			unitOfMeasure	Percent
			value	<a 0="" 100="" and="" between="" measure="">
			scope	<a data="" elements="" list="" of="" product,<br="" the="">that are used for DataQuality measurement>
			CompositeReleaseID	<smap associated="" composite="" data="" id="" product="" release="" this="" with=""></smap>
			ECSVersionID	<identifier major="" specifies="" that="" version<br="">delivered to ECS (EOSDIS Core System). Value runs from 001 to 999></identifier>
			SMAPShortName	<the data="" mission="" name="" of="" product="" product.="" short="" smap="" this=""></the>
DS_Dataset/ MD_DataIdentification	DatasetIdentification		UUID	
			abstract	
			characterSet	utf8
			creationDate	<date created="" data="" file="" product="" this="" was="" when=""></date>
			credit	<identify authorship="" institutional="" of="" the="" the<br="">product generation software and the data system that automates its production.></identify>

			fileName	<the data="" file.="" name="" of="" product="" this=""></the>
			language	eng
			originatorOrganizationName	Jet Propulsion Laboratory
			purpose	<the data="" description="" file.="" of="" product="" purpose="" the="" this=""></the>
			shortName	<the 8="" characters.="" data="" ecs="" in="" name="" of="" product="" short="" this=""></the>
			spatialRepresentationType	grid
			status	onGoing
			topicCategory	geoscientificInformation
			description	<the and="" data="" description="" extents="" of="" product.="" spatial="" temporal="" the=""></the>
	Extent		eastBoundLongitude	<the boundary="" eastern="" most="" of="" spatial<br="" the="">extent the data product covers (Longitude measure between -180 degrees and 180 degrees)></the>
			northBoundLatitude	<the boundary="" most="" northern="" of="" the<br="">spatial extent the data product covers (Latitude measure between -90 degrees and 90 degrees)></the>
EX_Extent			rangeBeginningDateTime	<character date<br="" indicates="" string="" that="" the="">and time of the initial data element in the product></character>
			rangeEndingDateTime	<character date<br="" indicates="" string="" that="" the="">and time of the final data element in the product.></character>
			southBoundLatitude	<the boundary="" most="" of="" southern="" the<br="">spatial extent the data product covers (Latitude measure between -90 degrees and 90 degrees)></the>
			westBoundLongitude	<the (longitude="" -180="" 180="" and="" between="" boundary="" covers="" data="" degrees="" degrees)="" extent="" measure="" most="" of="" product="" spatial="" the="" western=""></the>
			edition	<pre><the definition="" document="" grid="" of="" the="" version=""></the></pre>
MD_GridSpatialRepresentat	GridSpatialRepresentation	GridDefinitionDocument	publicationDate	<the date="" definition="" document="" grid="" of="" publication="" the=""></the>
Ton			title	<the definition="" document="" grid="" of="" the="" title=""></the>

			description	<the applied="" data="" definition="" description="" for="" generation="" grid="" of="" product="" the=""></the>
		GridDefinition	identifier	The short name identifying the grid definition of this data product>
			cellGeometry	<indication area="" as="" data="" grid="" of="" or="" point=""></indication>
			controlPointAvailability	<indication control<br="" not="" of="" or="" whether="">points are available (0 implies not available and 1 implies available)></indication>
			dimensionSize	<the arrays="" dimension="" in<br="" of="" size="" the="">this specific projection are organized in this data product file></the>
			georeferencedParameters	<the conversion<br="" for="" parameters="" the="" used="">of the geographic location information to the map projection of interest></the>
			numberOfDimensions	<the arrays<br="" dimensions="" number="" of="" the="">in this specific projection are organized in this data product file></the>
			orientationParameterAvailability	<indication not="" of="" or="" orientation<br="" whether="">parameters are available (0 implies not available and 1 implies available)></indication>
			resolution	<the data="" each="" in="" kilometer="" point="" represents,="" resolution="" spatial=""></the>
			transformationParameterAvailability	<the indication="" of="" parameters<br="" the="" whether="">for transformation exists or not (0 implies not available and 1 implies available)></the>
		DEMSLP, LANDCOVER_CLASS,	creationDate	<pre><date ancillary="" corresponding="" created="" file="" input="" the="" was="" when=""></date></pre>
		LANDCOVER_CLASS, FRACTION_TOP3, LANDCOVER_CLASS_TOP3, MetadataConfiguration,	description	May be we should list 3 files in a single record; no need to duplicate the same information
		NDVI,	fileName	<the ancillary="" file.="" input="" name="" of="" the=""></the>
LI_Lineage/LE_Source	Lineage	NDVI_MAX, OutputConfiguration,	version	<the ancillary="" file.="" input="" number="" of="" the="" version=""></the>
		PRECIP, RunConfiguration,		
		SNOW,		
		SOIL_TEXTURE_BULK,		
		SOIL_TEXTURE_CLAY, SOIL_TEXTURE_SAND,		
		SURFACE_ROUGHNESS_COEFF,		
		TSURF,		

ect identifier associated with uct. This field appears only e class that describes the e data product.>
ne corresponding input as created>
of each of the input files used s data product.>
the corresponding input
me associated with the input e data product.>
esolution each data point kilometer>
Composite Version ID h the input data product.>
ne corresponding ancillary created>
of each ancillary input file te this data product.>
the ancillary input file.>
number of the ancillary input
<u> </u>
the orbit plane of SMAP
en the point of perigee and e. The angle is measured in f spacecraft motion.>
i Section 1

			repeats after 117 orbits. This element specifies the cycle of orbits when the data were taken. First cycle is assigned the number 1.>
		eccentricity	<pre><the eccentricity="" of="" orbit.="" satellite="" the=""></the></pre>
		epoch	<the data="" effective="" in="" of="" the="" the<br="" time="">OrbitMeasuredLocation class. This may be identical to the equatorCrossingDateTime.></the>
		equatorCrossingDateTime	<a and<br="" date="" specifies="" stamp="" that="" the="" time="">time of ascending node crossing for the current orbit.>
		equatorCrossingLongitude	<the ascending="" crossing="" current="" for="" longitude="" node="" of="" orbit.="" the=""></the>
		halfOrbitStartDateTime	<a and<br="" date="" specifies="" stamp="" that="" the="" time="">time of the instant the spacecraft crosses either the southernmost point or the northernmost point in its path, marking the beginning of the half orbit.>
		halfOrbitStopDateTime	<a and<br="" date="" specifies="" stamp="" that="" the="" time="">time of the instant the spacecraft crosses either the southernmost point or the northernmost point in its path, marking the end of the half orbit.>
		inclination	<the angle="" between="" of<br="" orbital="" plane="" the="">the spacecraft and the equatorial plane of the Earth. An angle greater than 90 degrees indicates a orbit retrograde path.></the>
		meanMotion	<the angular="" be<br="" constant="" speed="" that="" would="">required for a body travelling in an undisturbed elliptical orbit with the specified semimajor axis to complete one revolution in the actual orbital period, expressed as a number of revolutions per day.></the>
	orbitDirection	<smap 1="" 2="" and="" level="" products<br="">appear in half orbit granules. This element provides direction of orbital path relative to equatorial plane. Values are "ascending" or "descending"></smap>	
	orbitPathNumber	< The SMAP satellite flies in a cycle the repeats after 117 orbits. This element specifies which of the 117 possible paths the spacecraft flew when the data in the file were acquired. The orbitPathNumber	

			varies from 1 to 117.>
		orbitPeriod	<time a="" complete="" orbit.="" required="" spacecraft="" the="" to=""></time>
		referenceCRS	<a coordinate="" description="" of="" reference<br="" the="">system used to describe spacecraft orbital data.>
		revNumber	<the acquired.="" and="" at="" beginning="" begins="" commences="" count="" crosses="" data="" extends="" file="" first="" flew="" for="" from="" in="" instant.="" its="" launch="" mission="" of="" one="" orbit="" orbits="" path="" point="" southernmost="" spacecraft="" that="" the="" time.="" to="" until="" were="" when="" zero=""></the>
		rightAscensionAscendingNode	<the angle="" eastward="" equatorial="" on="" plan<br="" the="">from the vernal equinox to the orbit ascending node.></the>
		semiMajorAxis	<the axis="" length="" of="" orbit.="" semi-major="" spacecraft="" the=""></the>
	ProcessStep	ATBDDate	<time atbd="" date="" of="" release="" specifies="" stamp="" that="" the=""></time>
		ATBDTitle	<the atbd="" of="" the="" title=""></the>
		ATBDVersion	<version atbd.="" for="" identifier="" the=""></version>
		FrozenGroundFractionLowerThreshold	<the algorithm="" in="" scientific="" software="" the="" threshold="" used="" value=""></the>
		FrozenGroundFractionUpperThreshold	<the algorithm="" in="" scientific="" software="" the="" threshold="" used="" value=""></the>
		IceFractionLowerThreshold	<the algorithm="" in="" scientific="" software="" the="" threshold="" used="" value=""></the>
LI_Lineage/LE_ProcessStep		IceFractionUpperThreshold	<the algorithm="" in="" scientific="" software="" the="" threshold="" used="" value=""></the>
		MountainousTerrainLowerThreshold	<the algorithm="" in="" scientific="" software="" the="" threshold="" used="" value=""></the>
		MountainousTerrainUpperThreshold	The threshold value used in the scientific algorithm software>
		RainFractionLowerThreshold	<the algorithm="" in="" scientific="" software="" the="" threshold="" used="" value=""></the>
		RainFractionUpperThreshold	<the algorithm="" in="" scientific="" software="" the="" threshold="" used="" value=""></the>
		SWVersionID	<a 001="" 999="" from="" identifier="" runs="" software="" that="" to="" version="">
		SnowFractionLowerThreshold	<the algorithm="" in="" scientific="" software="" the="" threshold="" used="" value=""></the>

		<the in="" p="" scientific<="" the="" threshold="" used="" value=""></the>
	SnowFractionUpperThreshold	algorithm software>
	UrbanFractionLowerThreshold	<the algorithm="" in="" scientific="" software="" the="" threshold="" used="" value=""></the>
	UrbanFractionUpperThreshold	<the algorithm="" in="" scientific="" software="" the="" threshold="" used="" value=""></the>
	VWCLowerThreshold	<the algorithm="" in="" scientific="" software="" the="" threshold="" used="" value=""></the>
	VWCUpperThreshold	<the algorithm="" in="" scientific="" software="" the="" threshold="" used="" value=""></the>
	WaterFractionLowerThreshold	<the algorithm="" in="" scientific="" software="" the="" threshold="" used="" value=""></the>
	WaterFractionUpperThreshold	<the algorithm="" in="" scientific="" software="" the="" threshold="" used="" value=""></the>
	algorithmDate	<date associated="" current="" of<br="" version="" with="">the algorithm.></date>
	algorithmDescription	<descriptive about="" algorithm(s)="" in<br="" text="" the="">the product generation software for this data product.></descriptive>
	algorithmSelection	<pre><the algorithm(s)="" applied="" data="" generate="" product.="" this="" to=""></the></pre>
	algorithmTitle	<the algorithm="" data="" for="" name="" of="" product.="" representative="" the="" this=""></the>
	algorithmVersionID	<identifier current<br="" specifies="" that="" the="">algorithm version. Value runs from 001 to 999></identifier>
	documentDate	<release date="" description="" document.="" for="" software="" the=""></release>
	documentVersion	<version description="" document.="" for="" identifier="" software="" the=""></version>
	documentation	
	epochJulianDate	<pre><julian 2451545="" date="" epoch="" j2000,="" of="" the=""></julian></pre>
	epochUTCDateTime	<utc date="" epoch="" j2000,<="" li="" of="" the="" time="">2000-01-01T11:58:55.816Z></utc>
	identifier	<name data="" for="" generation="" of="" product="" software="" the="" this=""></name>
	parameterVersionID	<identifier current<br="" specifies="" that="" the="">version of processing parameters. Value runs from 001 to 999.></identifier>
	processDescription	Short description of the data processing concept by the product generation software.>

		processor	<name facility="" generation="" of="" product="" the=""></name>
		softwareDate	<a date="" specifies="" stamp="" that="" when<br="">software used to generate this product was released.>
		softwareTitle	<the facility="" generation="" of="" product="" the="" title=""></the>
		stepDateTime	< A character string that specifies the date and the time when the product was generated.>
		timeVariableEpoch	<the epoch="" for="" mission="" of="" smap="" the="" time="" variable=""></the>
		SMAPShortName	<the data="" mission="" name="" of="" product="" product.="" short="" smap="" this=""></the>
		characterSet	utf8
DS_Series/MD_DataIdentifi	ProductSpecificationDocu	edition	<edition for="" identifier="" product<br="" the="">Specification Document></edition>
cation	ment	language	eng
		publicationDate	<date of="" product<br="" publication="" the="">Specification Document></date>
		title	The title of the product specification document>
		MissingSamples	<the data="" in="" missing="" number="" of="" products="" samples="" this=""></the>
	QA	OutOfBoundsSamples	<the are="" boundary="" exceeding="" number="" of="" predefined="" samples="" that="" the=""></the>
DQ_DataQuality		QAPercentOutOfBoundsData	<percent are="" exceeding<br="" of="" samples="" that="" the="">the predefined boundary with respect tot the total samples in this data product></percent>
		TotalSamples	<pre><the all="" data="" in="" number="" of="" product="" samples="" this=""></the></pre>
DS_Dataset/MD_DataIdenti fication	QADatasetIdentification	abstract	An ASCII product that contains statistical information on data product results. These statistics enable data producers and users to assess the quality of the data in the data product granule.
		creationDate	<the date="" generated.="" product="" qa="" that="" the="" was=""></the>
		 fileName	<the name="" of="" product.="" qa=""></the>

			<smap composite="" id="" release="" th="" that<=""></smap>
		CompositeReleaseID	identifies the release used to generate this data product>
		abstract	
		characterSet	utf8
		credit	<identify authorship="" institutional="" of="" the="" the<br="">product generation software and the data system that automates its production.></identify>
		format	HDF5
		formatVersion	<the for<br="" hdf5="" library="" of="" the="" used="" version="">the product generation></the>
		identifier_product_DOI	<pre><digital 1c="" for="" hires="" identifier="" level="" object="" product="" s0="" the=""></digital></pre>
		language	eng
		longName	<the (up="" 80="" characters="" data="" long="" long)="" name="" of="" product="" this="" to=""></the>
DS_Series/MD_DataIdentifi	SeriesIdentification	maintenanceAndUpdateFrequency	As needed
cation		maintenanceDate	<specifies a="" anticipated="" be="" date="" might="" next="" product="" the="" this="" to="" update="" when=""></specifies>
		mission	Soil Moisture Active Passive (SMAP)
		otherCitiationDetails	JIRA RAD-166
		pointOfContact	<the daac="" data="" distributed="" from.="" is="" name="" of="" product="" the="" this=""></the>
		purpose	<the data="" description="" file.="" of="" product="" purpose="" the="" this=""></the>
		resourceProviderOrganizationName	National Aeronautics and Space Administration
		revisionDate	<date and="" data="" generate="" of="" product.="" release="" software="" that="" the="" this="" time="" to="" used="" was=""></date>
		shortName	<the 8="" characters.="" data="" ecs="" in="" name="" of="" product="" short="" this=""></the>
		spatialRepresentationType	grid
		status	onGoing
		topicCategory	geoscientificInformation

4.5 Data Structure

The L2_SM_P product contains gridded data of SMAP radiometer-based soil moisture retrieval, ancillary data, and quality-assessment flags on the 36-km global EASE2 Grid. This organization is reflected schematically in Fig. 5. All data elements appear in the HDF5 Global Projection Group.

L2_SM_P				
Soil_Moisture_Retrieval_Data				
1-D				
Array1				
1-D				
Array2				
:				
1-D				
ArrayN				

Figure 5: L2_SM_P data organization.

Table 9 describes the output parameters of a typical L2_SM_P half-orbit granule. All data element arrays are one-dimensional with a size *N*, where *N* is the number of valid cells covered by the radiometer swath on the grid.

Table 9: L2 SM P output parameters

Output Parameter	Precision	Byte	Unit	Note	Section
EASE_row_index	Uint16	2	N\A	2	4.6.1
EASE_col_index	Uint16	2	N\A	2	4.6.2
latitude	Float32	4	Degree	2	4.6.3
longitude	Float32	4	Degree	2	4.6.4
tb_time_seconds	Float64	8	Second	1	4.6.5
tb_time_utc	Char24	24	N\A	1	4.6.6
latitude_centroid	Float32	4	Degree	1	4.6.7
longitude_centroid	Float32	4	Degree	1	4.6.8
boresight_incidence	Float32	4	Degree	1	4.6.9
tb_h_corrected	Float32	4	Kelvin	3	4.6.10
tb_v_corrected	Float32	4	Kelvin	3	4.6.11
tb_3_corrected	Float32	4	Kelvin	N\A	4.6.12
tb_4_corrected	Float32	4	Kelvin	N\A	4.6.13
tb_qual_flag_h	Uint16	2	N\A	4	4.6.14
tb_qual_flag_v	Uint16	2	N\A	4	4.6.15
tb_qual_flag_3	Uint16	2	N\A	4	4.6.16
tb_qual_flag_4	Uint16	2	N\A	4	4.6.17

l		3, 3		
				4.6.18
Float32	4			4.6.19
Float32	4		4	4.6.19
Float32	4		4	4.6.19
Float32	4	cm ³ /cm ³	4	4.6.19
Float32	4		4	4.6.19
Float32	4	cm ³ /cm ³	4	4.6.19
Float32	4	N\A	6	4.6.20
Float32	4	N\A	6	4.6.20
Float32	4	N\A	6	4.6.20
Float32	4	N\A	5	4.6.20
Float32	4	N\A		4.6.20
Float32	4	N\A	5	4.6.20
Uint16	2	N\A	4	4.6.21
Uint16	2	N\A	4	4.6.21
Uint16	2	N\A	4	4.6.21
Uint16	2	N\A	4	4.6.21
Uint16	2	N\A	4	4.6.21
Uint16	2	N\A	4	4.6.21
Uint16	2	N\A	4	4.6.22
Float32	4	kg/m ²	6	4.6.23
Float32	4	Kelvin	6	4.6.24
Float32	4	N\A	6	4.6.25
Float32	4	N\A	7	4.6.26
Float32	4	N∖A	6, 7	4.6.27
Uint8	1	N∖A	6	4.6.28
Float32	4	N∖A	6	4.6.29
Float32	4	N∖A	6	4.6.30
Float32	4	N\A	6	4.6.31
	Float32 Uint16 Uint16 Uint16 Uint16 Uint16 Float32	Float32 4 Uint16 2 Uint16 2 Uint16 2 Uint16 2 Uint16 2 Float32 4	Float32 4 cm³/cm³ Float32 4 N\A Uint16 2 N\A Float32 4 Kelvin Float32 4 N\A Float32 4 N\A	Float32 4 cm³/cm³ 4 Float32 4 N\A 6 Float32 4 N\A 6 Float32 4 N\A 5 Float32 4 N\A 5 Float32 4 N\A 5 Float32 4 N\A 5 Float32 4 N\A 4 Uint16 2 N\A 4 Float32 4 Kelvin 6 Float32 4 N\A </td

Method:

- 1. From L1C TB.
- 2. From 36-km EASE-Grid 2.0 array definition.
- 3. Value corrected for the presence of water wherever water/land areal fraction is below a threshold. When the fraction is zero, no correction is performed.
- 4. Determined by L2_SM_P processing software.
- 5. Available only with option algorithms that use two polarization channels.
- 6. From external ancillary data whose location and time stamp coincide with those of the input data.
- 7. From L2 SM A.

4.6 Parameter Definitions

4.6.1 **EASE_row_index**

Zero-based row index of a 36-km EASE-Grid 2.0 cell. In most grid cells, both fore-looking L1C_TB data and aft-looking L1C_TB data are available for soil moisture retrieval. But when one group (e.g., fore-looking group) is not available, the row index parameter of the other group (i.e., aft-looking group) will be written into this parameter.

Precision: Uint16

Dimension: N = Number of grid cells covered by the swath

Valid min: 1

Valid max: 405 (Global Cylindrical projection)

Unit: N\A

4.6.2 **EASE_col_index**

Zero-based column index of a 36-km EASE-Grid 2.0 cell. In most grid cells, both fore-looking L1C_TB data and aft-looking L1C_TB data are available for soil moisture retrieval. But when one group (*e.g.*, fore-looking group) is not available, the row index parameter of the other group (i.e., aft-looking group) will be written into this parameter.

Precision: Uint16

Dimension: N = Number of grid cells covered by the swath

Valid min: 1

Valid max: 963 (Global Cylindrical projection)

Unit: N\A

4.6.3 **latitude**

Latitude of the center of a 36-km EASE-Grid 2.0 cell.

Precision: Float32

Dimension: N = Number of grid cells covered by the swath

Valid_min: -90.0 Valid_max: +90.0 Unit: Degree

4.6.4 **longitude**

Longitude of the center of a 36-km EASE-Grid 2.0 cell.

Precision: Float32

Beta Release JPL D-72547 August 31, 2015 SMAP L2 Passive Soil Moisture Product Specification Document

Dimension: N = Number of grid cells covered by the swath

Valid_min: -180.0 Valid_max: +180.0 Unit: Degree

4.6.5 **tb time seconds**

Arithmetic average of the same parameters found in the fore- and aft-looking groups in the input L1C_TB granule. The resulting parameter thus describes the average of UTC acquisition times of L1B_TB observations whose boresights fall within a 36-km EASE-Grid 2.0 cell. The result is then expressed in J2000 seconds (the number of seconds since 11:58:55.816 on January 1, 2000 UT).

Precision: Float64

Dimensions: N = Number of grid cells covered by the swath

 $\begin{array}{lll} Valid_min: & 0 \\ Valid_max: & N \backslash A \\ Unit: & Second \end{array}$

4.6.6 **tb_time_utc**

Arithmetic average of the same parameters found in the fore- and aft-looking groups in the input L1C_TB granule. The resulting parameter thus describes the average of UTC acquisition times, in ASCII representation, of L1B_TB observations whose boresights fall within a 36-km EASE-Grid 2.0 cell.

Precision: Char24

Dimensions: N = Number of grid cells covered by the swath

Valid min: '2014-10-31T00:00:00.000Z'

Valid_max: N\A Unit: N\A

4.6.7 **latitude_centroid**

Arithmetic average of the same parameters found in the fore- and aft-looking groups in the input L1C_TB granule. The resulting parameter thus describes the weighted average of latitudes of L1B_TB observations whose boresights fall within a 36-km EASE-Grid 2.0 cell.

Precision: Float32

Dimensions: N = Number of grid cells covered by the swath

Valid_min: -90.0 Valid max: +90.0 Unit: Degree

4.6.8 **longitude_centroid**

Arithmetic average of the same parameters found in the fore- and aft-looking groups in the input L1C_TB granule. The resulting parameter thus describes the weighted average of longitudes of L1B_TB observations whose boresights fall within a 36-km EASE-Grid 2.0 cell.

Precision: Float32

Dimensions: N = Number of grid cells covered by the swath

Valid_min: -180.0 Valid_max: +180.0 Unit: Degree

4.6.9 **boresight_incidence**

Arithmetic average of the same parameters found in the fore- and aft-looking groups in the input L1C_TB granule. The resulting parameter thus describes the weighted average of incidence angles of L1B_TB observations whose boresights fall within a 36-km EASE-Grid 2.0 cell. The incidence angle is defined as the included angle between the antenna boresight vector and the normal to the Earth's surface.

Precision: Float32

Dimensions: N = Number of grid cells covered by the swath

Valid_min: 0.0 Valid_max: 90.0 Unit: Degree

4.6.10 **tb_h_corrected**

Arithmetic average of the same parameters found in the fore- and aft-looking groups in the input L1C_TB granule. The resulting parameter thus describes the weighted average of L1B_TB horizontally polarized brightness temperatures whose boresights fall within a 36-km EASE-Grid 2.0 cell. Wherever water fraction is below a threshold, water brightness temperature correction is applied to this parameter prior to L2_SM_P inversion.

Precision: Float32

Dimensions: N = Number of grid cells covered by the swath

Valid_min: 0.0 Valid_max: 330.0 Unit: Kelvin

4.6.11 **tb_v_corrected**

Arithmetic average of the same parameters found in the fore- and aft-looking groups in the input L1C_TB granule. The resulting parameter thus describes the weighted average of L1B_TB vertically polarized brightness temperatures whose boresights fall within a 36-km EASE-Grid 2.0 cell. Wherever water fraction is below a threshold, water brightness temperature correction is applied to this parameter prior to L2_SM_P inversion.

Precision: Float32

Dimensions: N = Number of grid cells covered by the swath

Valid_min: 0.0 Valid_max: 330.0 Unit: Kelvin

4.6.12 tb_3_corrected

Arithmetic average of the same parameters found in the fore- and aft-looking groups in the input L1C_TB granule. The resulting parameter thus describes the weighted average of L1B_TB vertically polarized brightness temperatures whose boresights fall within a 36-km EASE-Grid 2.0 cell. Wherever water fraction is below a threshold, water brightness temperature correction is applied to this parameter prior to L2_SM_P inversion.

Precision: Float32

Dimensions: N = Number of grid cells covered by the swath

Valid_min: -50.0 Valid_max: +50.0 Unit: Kelvin

4.6.13 **tb_4_corrected**

Arithmetic average of the same parameters found in the fore- and aft-looking groups in the input L1C_TB granule. The resulting parameter thus describes the weighted average of L1B_TB vertically polarized brightness temperatures whose boresights fall within a 36-km EASE-Grid 2.0 cell. Wherever water fraction is below a threshold, water brightness temperature correction is applied to this parameter prior to L2_SM_P inversion.

Precision: Float32

Dimensions: N = Number of grid cells covered by the swath

Valid min: −50.0

Valid_max: +50.0 Unit: Kelvin

4.6.14 **tb_qual_flag_h**

A 16-bit or two-byte binary number formed by applying a Boolean 'AND' operation between the same parameters from both fore- and aft-looking groups in the input L1C_TB granule. A '0' indicates that both the fore-looking and aft-looking L1C_TB observations satisfy a given quality criterion described in L1B_TB's tb_qual_flag_h output parameter; a '1' indicates that the same criterion is violated by either fore-looking or aft-looking (or both) L1C_TB observations. Bit position '0' refers to the least significant digit.

Precision: Uint16

Dimensions: N = Number of grid cells covered by the swath

Bit Position	Bit Value and Interpretation
0	0 = Observation has acceptable quality
U	1 = Observation does not have acceptable quality
1	0 = Observation within physical range
1	1 = Observation beyond physical range
2	0 = RFI was not detected in the observation
2	1 = RFI was detected in the observation
3	0 = RFI was detected and corrected in the observation
3	1 = RFI was detected but not correctable in the observation
4	0 = Observation had acceptable NEDT
4	1 = Observation did not have acceptable NEDT
5	0 = Direct sun correction was successful
3	1 = Direct sun correction was not successful
6	0 = Reflected sun correction was successful
O	1 = Reflected sun correction was not successful
7	0 = Reflected moon correction was successful
/	1 = Reflected moon correction was not successful
8	0 = Direct galaxy correction was successful
O	1 = Direct galaxy correction was not successful
9	0 = Reflected galaxy correction was successful
9	1 = Reflected galaxy correction was not successful
10	0 = Atmosphere correction was successful
10	1 = Atmosphere correction was not successful
11	0 = Faraday rotation correction was successful
11	1 = Faraday rotation correction was not successful

12	0 = Observation was a valid value
12	1 = Observation was a null value
13	0 = Observation was within half orbit
13	1 = Observation was outside half orbit
14	0 = TA minus TA_FILTERED was less than a threshold
14	1 = TA minus TA_FILTERED was greater than a threshold
15	0 = Observation was free of RFI
13	1 = Observation was RFI contaminated

4.6.15 **tb_qual_flag_v**

A 16-bit or two-byte binary number formed by applying a Boolean 'AND' operation between the same parameters from both fore- and aft-looking groups in the input L1C_TB granule. A '0' indicates that both the fore-looking and aft-looking L1C_TB observations satisfy a given quality criterion described in L1B_TB's tb_qual_flag_v output parameter; a '1' indicates that the same criterion is violated by either fore-looking or aft-looking (or both) L1C_TB observations. Bit position '0' refers to the least significant digit.

Precision: Uint16

Dimensions: N = Number of grid cells covered by the swath

Bit Position	Bit Value and Interpretation			
0	0 = Observation has acceptable quality			
U	1 = Observation does not have acceptable quality			
1	0 = Observation within physical range			
1	1 = Observation beyond physical range			
2	0 = RFI was not detected in the observation			
2	1 = RFI was detected in the observation			
3	0 = RFI was detected and corrected in the observation			
3	1 = RFI was detected but not correctable in the observation			
4	0 = Observation had acceptable NEDT			
4	1 = Observation did not have acceptable NEDT			
5	0 = Direct sun correction was successful			
3	1 = Direct sun correction was not successful			
6	0 = Reflected sun correction was successful			
O	1 = Reflected sun correction was not successful			
7	0 = Reflected moon correction was successful			
/	1 = Reflected moon correction was not successful			
8	0 = Direct galaxy correction was successful			
8	1 = Direct galaxy correction was not successful			

9	0 = Reflected galaxy correction was successful
9	1 = Reflected galaxy correction was not successful
10	0 = Atmosphere correction was successful
10	1 = Atmosphere correction was not successful
11	0 = Faraday rotation correction was successful
11	1 = Faraday rotation correction was not successful
12	0 = Observation was a valid value
12	1 = Observation was a null value
13	0 = Observation was within half orbit
13	1 = Observation was outside half orbit
14	0 = TA minus TA_FILTERED was less than a threshold
14	1 = TA minus TA_FILTERED was greater than a threshold
15	0 = Observation was free of RFI
13	1 = Observation was RFI contaminated

4.6.16 **tb_qual_flag_3**

A 16-bit or two-byte binary number formed by applying a Boolean 'AND' operation between the same parameters from both fore- and aft-looking groups in the input L1C_TB granule. A '0' indicates that both the fore-looking and aft-looking L1C_TB observations satisfy a given quality criterion described in L1B_TB's tb_qual_flag_3 output parameter; a '1' indicates that the same criterion is violated by either fore-looking or aft-looking (or both) L1C_TB observations. Bit position '0' refers to the least significant digit.

Precision: Uint16

Dimensions: N = Number of grid cells covered by the swath

Bit Position	Bit Value and Interpretation		
0	0 = Observation has acceptable quality		
U	1 = Observation does not have acceptable quality		
1	0 = Observation within physical range		
1	1 = Observation beyond physical range		
2.	0 = RFI was not detected in the observation		
2	1 = RFI was detected in the observation		
3	0 = RFI was detected and corrected in the observation		
3	1 = RFI was detected but not correctable in the observation		
4	0 = Observation had acceptable NEDT		
4	1 = Observation did not have acceptable NEDT		
5	0 = Direct sun correction was successful		
3	1 = Direct sun correction was not successful		

6	0 = Reflected sun correction was successful
0	1 = Reflected sun correction was not successful
7	0 = Reflected moon correction was successful
/	1 = Reflected moon correction was not successful
8	0 = Direct galaxy correction was successful
0	1 = Direct galaxy correction was not successful
9	0 = Reflected galaxy correction was successful
9	1 = Reflected galaxy correction was not successful
10	0 = Atmosphere correction was successful
10	1 = Atmosphere correction was not successful
11	intentionally left undefined
	intentionally left undefined 0 = Observation was a valid value
11	·
12	0 = Observation was a valid value
	0 = Observation was a valid value 1 = Observation was a null value
12	0 = Observation was a valid value 1 = Observation was a null value 0 = Observation was within half orbit
12	0 = Observation was a valid value 1 = Observation was a null value 0 = Observation was within half orbit 1 = Observation was outside half orbit 0 = TA minus TA_FILTERED was less than a threshold 1 = TA minus TA_FILTERED was greater than a threshold
12	0 = Observation was a valid value 1 = Observation was a null value 0 = Observation was within half orbit 1 = Observation was outside half orbit 0 = TA minus TA_FILTERED was less than a threshold

4.6.17 **tb_qual_flag_4**

A 16-bit or two-byte binary number formed by applying a Boolean 'AND' operation between the same parameters from both fore- and aft-looking groups in the input L1C_TB granule. A '0' indicates that both the fore-looking and aft-looking L1C_TB observations satisfy a given quality criterion described in L1B_TB's tb_qual_flag_4 output parameter; a '1' indicates that the same criterion is violated by either fore-looking or aft-looking (or both) L1C_TB observations. Bit position '0' refers to the least significant digit.

Precision: Uint16

Dimensions: N = Number of grid cells covered by the swath

Bit Position	Bit Value and Interpretation				
0	0 = Observation has acceptable quality				
U	1 = Observation does not have acceptable quality				
1	0 = Observation within physical range				
1	1 = Observation beyond physical range				
2	0 = RFI was not detected in the observation				
2	1 = RFI was detected in the observation				

3	0 = RFI was detected and corrected in the observation
3	1 = RFI was detected but not correctable in the observation
4	0 = Observation had acceptable NEDT
4	1 = Observation did not have acceptable NEDT
5	0 = Direct sun correction was successful
3	1 = Direct sun correction was not successful
6	0 = Reflected sun correction was successful
6	1 = Reflected sun correction was not successful
7	0 = Reflected moon correction was successful
/	1 = Reflected moon correction was not successful
8	0 = Direct galaxy correction was successful
8	1 = Direct galaxy correction was not successful
9	0 = Reflected galaxy correction was successful
9	1 = Reflected galaxy correction was not successful
10	0 = Atmosphere correction was successful
10	1 = Atmosphere correction was not successful
11	intentionally left undefined
12	0 = Observation was a valid value
12	1 = Observation was a null value
12	0 = Observation was within half orbit
13	1 = Observation was outside half orbit
14	0 = TA minus TA_FILTERED was less than a threshold
14	1 = TA minus TA_FILTERED was greater than a threshold
15	0 = Observation was free of RFI
13	1 = Observation was RFI contaminated

4.6.18 **soil_moisture_error**

Estimated '1-sigma' error of the soil_moisture output parameter. The valid minimum and maximum below are subject to further analysis on real data.

Precision: Float32

Dimensions: N = Number of grid cells covered by the swath

Valid min: 0.00

Valid_max: Soil porosity Unit: cm³/cm³

As of beta release this data field is filled with FillValue.

4.6.19 soil_moisture, soil_moisture_option[1-5]

Estimated soil moisture at 36-km spatial scale, as returned by the L2_SM_P processing software. The valid minimum and maximum below are subject to further analysis on real data. As of beta-level release the *soil_moisture* field is currently internally linked to the soil moisture field produced by the baseline algorithm.

Precision: Float32

Dimensions: N = Number of grid cells covered by the swath

Valid min: 0.02

Valid_max: Soil porosity Unit: cm³/cm³

Legend: Option 1: Single Channel Algorithm (H-pol)

Option 2: Single Channel Algorithm (V-pol)

Option 3: Dual Channel Algorithm

Option 4: Microwave Polarization Ratio Algorithm Option 5: Extended Dual Channel Algorithm

4.6.20 vegetation_opacity, vegetation_opacity_option[1-5]

Estimated vegetation opacity at 36-km spatial scale, as returned by the L2_SM_P processing software when one of the option algorithms is used. Note that this parameter is the same 'tau' parameter normalized by the cosine of the incidence angle in the 'tau-omega' model.

$$\tau = \frac{b * VWC}{\cos \theta}$$

where b is a landcover-based parameter described in the SMAP Level 2/3 Passive Soil Moisture Product ATBD, VWC is vegetation water content in kg/m² derived from NDVI climatology, and θ is the incidence angle (= 40 deg) for SMAP. The valid minimum and maximum below are subject to further analysis on real data. As of beta-level release the *vegetation_opacity* field is currently internally linked to the vegetation opacity field associated with the baseline algorithm.

Precision: Float32

Dimensions: N = Number of grid cells covered by the swath

 Valid_min:
 0.00

 Valid_max:
 2.00

 Unit:
 N\A

Legend: Option 1: Single Channel Algorithm (H-pol)

Option 2: Single Channel Algorithm (V-pol)

Option 3: Dual Channel Algorithm

Option 4: Microwave Polarization Ratio Algorithm Option 5: Extended Dual Channel Algorithm

4.6.21 retrieval_qual_flag, retrieval_qual_flag_option[1-5]

A 16-bit integer field whose binary representation consists of bits that indicate whether retrieval is performed or not at a given grid cell. When retrieval is performed, it contains additional bits to further indicate the exit status and quality of the retrieval. The quality of retrieval is determined by the outcome of the inversion convergence test as well as the surface conditions as reported in the *surface_flag* field in Section 4.6.22. A summary of bit definition of the *retrieval_qual_flag* field is listed below. As of beta-level release the *retrieval_qual_flag* field is currently internally linked to the retrieval quality flag produced by the baseline algorithm.

Precision: Uint16

Dimensions: N = Number of grid cells covered by the swath

 Valid_min:
 0

 Valid_max:
 65,536

 Unit:
 N\A

Legend: Option 1: Single Channel Algorithm (H-pol)

Option 2: Single Channel Algorithm (V-pol)

Option 3: Dual Channel Algorithm

Option 4: Microwave Polarization Ratio Algorithm

Option 5: Extended Dual Channel Algorithm

Bit	Retrieval Information	Bit Value and Interpretation	
0	D 1 - 1 O 1 :	0: Retrieval has recommended quality	
0	Recommended Quality	1: Retrieval does not have recommended quality	
1	Datriaval Attampted	0: Retrieval was attempted	
1	Retrieval Attempted	1: Retrieval was skipped	
2	D - 4i 1 C 1	0: Retrieval was successful	
2	Retrieval Successful	1: Retrieval was not successful	
3-15	Undefined	0 (not used in L2_SM_P)	

4.6.22 surface_flag

A 16-bit integer field whose binary representation consists of bits that indicate the presence or absence of certain surface conditions at a grid cell. In Table 10, a '0' indicates the presence of a surface condition favorable to soil moisture retrieval. Each surface condition is numerically compared against two non-negative thresholds: T1 and T2, where T1 < T2. In most cases, when a surface condition is found to be below T1, retrieval is attempted and flagged for recommended quality. Between T1 and T2, retrieval is still attempted but flagged for uncertain quality. Above T2, retrieval is skipped. A summary of surface conditions and their thresholds are listed below. The

surface_flag field is internally linked to the *surface_flag* field associated with the baseline algorithm.

Precision: Uint16

Dimensions: N = Number of grid cells covered by the swath

 Valid_min:
 0

 Valid_max:
 65,536

 Unit:
 N\A

Legend: Option 1: Single Channel Algorithm (H-pol)

Option 2: Single Channel Algorithm (V-pol)

Option 3: Dual Channel Algorithm

Option 4: Microwave Polarization Ratio Algorithm

Option 5: Extended Dual Channel Algorithm

Table 10: L2_SM_P surface condition bit flag definition. Bit position '0' refers to the least significant bit. Final bit positions and definitions are subject to future revision and expansion as needed.

Bit	Surface Condition	T1	T2	Bit Value and Interpretation
0	Static water	0.05	0.50	O: Water areal fraction less than T2: Less than T1: Retrieval attempted and flagged for recommended quality Between T1 and T2: Retrieval attempted and flagged for uncertain quality 1: Otherwise: Above T2: Retrieval skipped
1	Radar-derived Water Fraction	0.05	0.10	O: Water areal fraction less than T2: Less than T1: Retrieval attempted and flagged for recommended quality Between T1 and T2: Retrieval attempted and flagged for uncertain quality 1: Otherwise: Above T2: Retrieval skipped
2	Urban Area	0.25	1.00	O: Urban areal fraction less than T2: Less than T1: Retrieval attempted and flagged for recommended quality Between T1 and T2: Retrieval attempted and flagged for uncertain quality 1: Otherwise: Above T2: Retrieval skipped
3	Coastal Proximity	N\A	1.0	O: Distance to nearby significant water bodies greater than T2 (number of 36-km grid cells) • Greater than T2: Retrieval attempted and flagged for recommended quality • Less than T2: Retrieval attempted and flagged for uncertain quality 1: Otherwise

4	Precipitation	2.78e-04 (equivalent to 1 mm/hr)	7.06e-03 (equivalent to 25.4 mm/hr)	O: Precipitation rate ³ (in kg/m²/s) less than T2: • Less than T1: Retrieval attempted and flagged for recommended quality • Between T1 and T2: Retrieval attempted and flagged for uncertain quality 1: Otherwise: • Above T2: Retrieval skipped
5	Snow	0.05	0.50	O: Snow areal fraction less than T2: Less than T1: Retrieval attempted and flagged for recommended quality Between T1 and T2: Retrieval attempted and flagged for uncertain quality 1: Otherwise: Above T2: Retrieval skipped
6	Permanent Ice	0.05	0.50	O: Ice areal fraction less than T2: Less than T1: Retrieval attempted and flagged for recommended quality Between T1 and T2: Retrieval attempted and flagged for uncertain quality 1: Otherwise: Above T2: Retrieval skipped
7	Frozen Ground (from radar- derived FT state)	0.05	0.50	O: Freeze/thaw areal fraction less than T2: • Less than T1: Retrieval attempted and flagged for recommended quality • Between T1 and T2: Retrieval attempted and flagged for uncertain quality 1: Otherwise: • Above T2: Retrieval skipped
8	Frozen Ground (from model)	0.05	0.50	O: Freeze/thaw areal fraction less than T2: • Less than T1: Retrieval attempted and flagged for recommended quality • Between T1 and T2: Retrieval attempted and flagged for uncertain quality 1: Otherwise: • Above T2: Retrieval skipped
9	Mountainous Terrain	3°	6°	O: Slope standard deviation less than T2: • Less than T1: Retrieval attempted and flagged for recommended quality • Between T1 and T2: Retrieval attempted and flagged for uncertain quality 1: Otherwise: • Above T2: Retrieval skipped
10	Dense Vegetation	5.0	30.0	O: VWC less than T2: Less than T1 kg/m²: Retrieval attempted and flagged for recommended quality Between T1 and T2: Retrieval attempted and flagged for uncertain quality 1: Otherwise: Above T2: Retrieval skipped

 $^{^3}$ To convert from kg/m 2 /s to mm/hr, multiply the precipitation rate field by a factor of 3600.

11	Nadir Region / Undefined	0 (not used in L2_SM_P)
12-15	Undefined	0

4.6.23 vegetation_water_content

Vegetation water content at 36-km spatial scale. This parameter is used as input ancillary data parameter to the L2_SM_P processing software when the baseline algorithm is used. The valid minimum and maximum below are subject to further analysis on real data.

Precision: Float32

Dimensions: N = Number of grid cells covered by the swath

Valid_min: 0.0 Valid_max: 30.0 Unit: kg/m²

4.6.24 **surface_temperature**

Depth-corrected soil temperature at 36-km spatial scale. This parameter is used as input ancillary data parameter to the L2_SM_P processing software for both baseline and option algorithms. The valid minimum and maximum below are subject to further analysis on real data.

Precision: Float32

Dimensions: N = Number of grid cells covered by the swath

Valid_min: 253.15 Valid_max: 313.15 Unit: Kelvin

4.6.25 static_water_body_fraction

Static water body areal fraction at 36-km spatial scale. The fraction is computed based on the number of water pixels and land pixels reported on a 250-meter grid. If there are NW water pixels and NL land pixels within a 36-km grid cell, this parameter refers to the fraction of NW / (NW + NL). Note that NW is the number of water pixels regardless of their temporal span - NW captures both static water pixels and transient water pixels when the original data was acquired.

Precision: Float32

Dimensions: N = Number of grid cells covered by the swath

Valid_min: 0.0
Valid_max: 1.0
Unit: N\A

4.6.26 radar_water_body_fraction

Radar-derived water body areal fraction at 36-km spatial scale. The fraction is computed based on the number of water pixels and land pixels reported on the 3-km global cylindrical EASE-Grid 2.0 projection in the SMAP Level 2 Active Soil Moisture Product (L2_SM_A). If there are NW water pixels and NL land pixels within a 36-km grid cell, this parameter refers to the fraction of NW / (NW + NL). Note that NW is the number of water pixels regardless of their temporal span – NW captures both static water pixels and transient water pixels.

Precision: Float32

Dimensions: N = Number of grid cells covered by the swath

Valid_min: 0.0 Valid_max: 1.0 Unit: N\A

4.6.27 freeze_thaw_fraction

Freeze/thaw areal fraction at 36-km spatial scale. The fraction is computed based on the number of frozen land pixels and thawed land pixels reported on the 3-km global cylindrical EASE-Grid 2.0 projection in the SMAP Level 2 Active Soil Moisture Product (L2_SM_A). If there are NF frozen ground pixels and NT thawed land pixels within a 36-km grid cell, this parameter refers to the fraction of NF / (NF + NT). At present the L2_SM_P processing software can be configured to provide this parameter from a dynamic ancillary data database or from the SMAP L2_SM_A product.

Precision: Float32

Dimensions: N = Number of grid cells covered by the swath

Valid_min: 0.0 Valid_max: 1.0 Unit: N\A

4.6.28 landcover class

The first three most dominant land cover classes according to the IGBP land cover map. The relative dominance is determined based on ranking among land cover classes using statistical mode.

Precision: Uint8

Dimensions: $N \times 3 = \text{Number of grid cells covered by the swath}$

Valid_min: 0
Valid_max: 16
Unit: N\A

4.6.29 landcover class fraction

The areal fractions of the first three most dominant land cover classes according to a 500-meter MODIS IGBP land cover map. The relative dominance is determined based on ranking among all land cover classes using statistical mode. For example, if there are N1 pixels that correspond to first class and there are NT pixels comprising all land cover classes within a 36-km grid cells, the corresponding percentage refers to (N1 / NT).

Precision: Float32

Dimensions: $N \times 3 = \text{Number of grid cells covered by the swath}$

Valid_min: 0
Valid_max: 1.0
Unit: N\A

4.6.30 **albedo**

Single-scattering albedo at 36-km spatial scale. Note that this parameter is the same 'omega' parameter in the 'tau-omega' model for a given polarization channel.

Precision: Float32

Dimensions: N = Number of grid cells covered by the swath

Valid_min: 0.0
Valid_max: 1.0
Unit: N\A

4.6.31 roughness_coefficient

Roughness coefficient at 36-km spatial scale. Note that this parameter is the same 'h' coefficient in the 'tau-omega' model for a given polarization channel.

Precision: Float32

Dimensions: N = Number of grid cells covered by the swath

Valid_min: 0.0
Valid_max: 3.0
Unit: N\A

5 REFERENCES

5.1 Requirements

- SMAP Level 1 Mission Requirements and Success Criteria. (Appendix O to the Earth Systematic Missions Program Plan: Program-Level Requirements on the Soil Moisture Active Passive Project.). NASA Headquarters/Earth Science Division, Washington, DC.
- SMAP Level 2 Science Requirements. SMAP Project, JPL D-45955, Jet Propulsion Laboratory, Pasadena, CA.
- SMAP Level 3 Science Algorithms and Validation Requirements. SMAP Project, JPL D-45993, Jet Propulsion Laboratory, Pasadena, CA.
- SMAP Level 3 Mission System Requirements. SMAP Project, JPL D-45962, Jet Propulsion Laboratory, Pasadena, CA.
- SMAP Level 4 Science Data System Requirements. SMAP Project, JPL D-61680, Jet Propulsion Laboratory, Pasadena, CA.

5.2 Plans

- SMAP Science Data Management and Archive Plan. SMAP Project, JPL D-45973, Jet Propulsion Laboratory, Pasadena, CA.
- SMAP Science Data Calibration and Validation Plan. SMAP Project, JPL D-52544, Jet Propulsion Laboratory, Pasadena, CA.
- SMAP Applications Plan. SMAP Project, JPL D-53082, Jet Propulsion Laboratory, Pasadena, CA.
- SMAP Science Data System Operation Plan. SMAP Project, JPL D-80765, Jet Propulsion Laboratory, Pasadena, CA.
- SMAP Project Implementation Plan. SMAP Project, JPL D-45939, Jet Propulsion Laboratory, Pasadena, CA.

5.3 Algorithm Theoretical Basis Documents

- SMAP Algorithm Theoretical Basis Document: L1B and L1C Radar Products.
 SMAP Project, JPL D-53052, Jet Propulsion Laboratory, Pasadena, CA.
- SMAP Algorithm Theoretical Basis Document: L1B Radiometer Product. SMAP Project, GSFC-SMAP-006, NASA Goddard Space Flight Center, Greenbelt, MD.
- SMAP Algorithm Theoretical Basis Document: L1C Radiometer Product. SMAP Project, JPL D-53053, Jet Propulsion Laboratory, Pasadena, CA.
- SMAP Algorithm Theoretical Basis Document: L2 & L3 Radar Soil Moisture (Active) Products. SMAP Project, JPL D-66479, Jet Propulsion Laboratory, Pasadena, CA.
- SMAP Algorithm Theoretical Basis Document: L2 & L3 Radiometer Soil Moisture (Passive) Products. SMAP Project, JPL D-66480, Jet Propulsion Laboratory, Pasadena, CA.

- SMAP Algorithm Theoretical Basis Document: L2 & L3 Radar/Radiometer Soil Moisture (Active/Passive) Products. SMAP Project, JPL D-66481, Jet Propulsion Laboratory, Pasadena, CA.
- SMAP Algorithm Theoretical Basis Document: L3 Radar Freeze/Thaw (Active)
 Product. SMAP Project, JPL D-66482, Jet Propulsion Laboratory, Pasadena, CA.
- SMAP Algorithm Theoretical Basis Document: L4 Surface and Root-Zone Soil Moisture Product. SMAP Project, JPL D-66483, Jet Propulsion Laboratory, Pasadena, CA.
- SMAP Algorithm Theoretical Basis Document: L4 Carbon Product. SMAP Project, JPL D-66484, Jet Propulsion Laboratory, Pasadena, CA.

5.4 Product Specification Documents

- SMAP Level 1A Radar Product Specification Document. SMAP Project, JPL D-72543, Jet Propulsion Laboratory, Pasadena, CA.
- SMAP Level 1B Radar (L1C_S0_LoRes) Product Specification Document.
 SMAP Project, JPL D-72544, Jet Propulsion Laboratory, Pasadena, CA.
- SMAP Level 1A Radiometer Product Specification Document. SMAP Project, JPL D-72554, Jet Propulsion Laboratory, Pasadena, CA.
- SMAP Level 1B Radiometer (L1B_TB) Product Specification Document. SMAP Project, JPL D-72552, Jet Propulsion Laboratory, Pasadena, CA.
- SMAP Level 1C Radiometer (L1C_TB) Product Specification Document. SMAP Project, JPL D-72545, Jet Propulsion Laboratory, Pasadena, CA.
- SMAP Level 2 Active Soil Moisture (L2_SM_A) Product Specification Document. SMAP Project, JPL D-72546, Jet Propulsion Laboratory, Pasadena, CA.
- SMAP Level 2 Passive Soil Moisture (L2_SM_P) Product Specification Document. SMAP Project, JPL D-72547, Jet Propulsion Laboratory, Pasadena, CA.
- SMAP Level 2 Active/Passive Soil Moisture (L2_SM_AP) Product Specification Document. SMAP Project, JPL D-72548, Jet Propulsion Laboratory, Pasadena, CA.
- SMAP Level 3 Freeze-Thaw (L3_FT_A) Product Specification Document.
 SMAP Project, JPL D-72549, Jet Propulsion Laboratory, Pasadena, CA.
- SMAP Level 3 Active Soil Moisture (L3_SM_A) Product Specification Document. SMAP Project, JPL D-72550, Jet Propulsion Laboratory, Pasadena, CA.
- SMAP Level 3 Passive Soil Moisture (L3_SM_P) Product Specification Document. SMAP Project, JPL D-72551, Jet Propulsion Laboratory, Pasadena, CA.
- SMAP Level 3 Active/Passive Soil Moisture (L3_SM_AP) Product Specification Document. SMAP Project, JPL D-72552, Jet Propulsion Laboratory, Pasadena, CA.
- SMAP Level 4 Carbon (L4_C) Product Specification Document. SMAP Project, University of Montana, Missoula, MT.

 SMAP Level 4 Soil Moisture (L4_SM) Product Specification Document. SMAP Project, Global Modeling and Assimilation Office, Goddard Space Flight Center, Greenbelt, MD.

5.5 Others

- Interface Control Document Between the Soil Moisture Active Passive (SMAP) Science Data System (SDS) and the Alaska Satellite Facility (ASF) and National Snow and Ice Data Center (NSIDC) Distributed Active Archive Centers (DAACs), Goddard Space Flight Center.
- SMAP Pointing, Positioning, Phasing and Coordinate Systems, Volume 0: Definitions and Principle Coordinate Systems. SMAP Project, JPL D-46018, Jet Propulsion Laboratory, Pasadena, CA.
- ISO 19115:2003(E) International Standard Geographic Information Metadata, May 1, 2003.
- ISO 19115-2:2009 International Standard Geographic Information Part 2:Extensions for imagery and gridded data, December 12, 2009.
- ISO 19139:2007 International Standard Geographic Information Metadata XML schema implementation, May 14 2009.
- Introduction to HDF5, The HDF Group. URL: http://www.hdfgroup.org/HDF5/doc/H5.intro.html
- HDF5: API Specification Reference Manual, The HDF Group. URL: http://www.hdfgroup.org/HDF5/doc/RM/RM H5Front.html
- HDF5 User's Guide Release 1.8.9, The HDF Group. URL: http://hdfgroup.com/HDF5/doc/UG
- NetCDF Climate and Forecast (CF) Metadata Conventions, Version 1.6, December 5, 2011.
- EASE-Grid 2.0: Incremental but Significant Improvements for Earth-Gridded Data Sets, Brodzik, M.J., et. al., National Snow and Ice Data Center, Cooperative Institute of Environmental Sciences, University of Colorado, ISPRS International Journal of Geo-Information, ISSN 2220-9964, DOI: 10.3390/igji1010032.

6 APPENDIX A: ACRONYMS AND ABBREVIATIONS

This is the standard Soil Moisture Active Passive (SMAP) Science Data System (SDS) list of acronyms and abbreviations. Not all of these acronyms and abbreviations appear in every SMAP SDS document.

ADT Algorithm Development Team

AMSR Advanced Microwave Scanning Radiometer
ANSI American National Standards Institute

APF Algorithm Parameter File
ARS Agricultural Research Service
ASF Alaska Satellite Facility

ATBD Algorithm Theoretical Basis Document
ATLO Assembly Test Launch and Operations
BFPQ Block Floating Point Quantization

BIC Beam Index Crossing

CARA Criticality and Risk Assessment

CBE Current Best Estimate

CCB Configuration Control Board

CCSDS Consultative Committee on Space Data Systems

CDR Critical Design Review

CEOS Committee on Earth Observing Systems
CF Climate and Forecast (metadata convention)

CM Configuration Management

CM Center of Mass

CONUS Continental United States
COTS Commercial Off the Shelf

CR Change Request

DAAC Distributed Active Archive Center

DB Database

DBA Database Administrator

dB Decibels deg Degrees

deg/secDegrees per seconddeg CDegrees Celsius

DEM Digital Elevation Model
DFM Design File Memorandum
DIU Digital Interface Unit

DN Data Number

DOORS Dynamic Object Oriented Requirements

DQC
DSK
Digital Skin Kernel
DVD
Digital Versatile Disc
EASE
Equal Area Scalable Earth

ECMWF European Centre for Medium Range Weather Forecasts

ECHO EOS Clearing House

Beta Release August 31, 2015

ECI Earth Centered Inertial Coordinate System Earth Centered Rotating Coordinate System **ECR**

Engineering Change Request ECR ECS **EOSDIS Core System**

EOS Data Operations System EDOS

Engineering Model EM **EOS** Earth Observing System

EOSDIS Earth Observing System Data and Information System

EPO Education and Public Outreach

ESDIS Earth Science Data and Information System Project

Earth Science Data Type **ESDT**

ESSP Earth Science System Pathfinder

ET **Ephemeris Time** EU **Engineering Units** Field of View FOV

FRB Functional Requirements Baseline

Flight System FS **FSW** Flight Software Freeze/Thaw F/T

FTP File Transfer Protocol

Gbyte Gigabyte

GDS Ground Data System Greenwich Hour Angle GHA

Gigahertz GHz

Global Simulation GLOSIM

Government Modeling and Assimilation Office **GMAO**

Greenwich Mean Time **GMT** GN Ground Network

GPMC Governing Program Management Council

GPP Gross Primary Production Global Positioning System **GPS** Ground Support Equipment **GSE** Goddard Space Flight Center **GSFC HDF** Hierarchical Data Format HK Housekeeping (telemetry)

Hertz Hz

HSD Health and Status Data

ICE Integrated Control Electronics

Ice, Cloud and Land Elevation Satellite **ICESat**

Interactive Data Language **IDL Integration and Test** I&T

Interface Control Document ICD

Institute of Electrical and Electronics Engineers **IEEE**

IFOV Instantaneous Field of View

I/O Input/Output **IOC** In-Orbit Checkout Beta Release August 31, 2015

IRU Inertial Reference Unit

ISO International Organization for Standardization IV&V Independent Verification and Validation ITAR International Traffic in Arms Regulations

I&T Integration and Test
JPL Jet Propulsion Laboratory

kHz Kilohertz km Kilometers

LAN Local Area Network
LBT Loopback Trap
LEO Low Earth Orbit

LEOP Launch and Early Operations

LOE Level Of Effort
LOM Life Of Mission
LOS Loss of Signal
LSK Leap Seconds Kernel

LZPF Level Zero Processing Facility

m Meters MHz Megahertz

MIT Massachusetts Institute of Technology

MMR Monthly Management Review MOA Memorandum of Agreement MOC Mission Operations Center

MODIS Moderate Resolution Imaging Spectroradiometer

MOS Mission Operations System

m/s Meters per second ms Milliseconds MS Mission System

NAIF Navigation and Ancillary Information Facility
NASA National Aeronautics and Space Administration
NCEP National Centers for Environmental Protection

NCP North Celestial Pole

NCSA National Center for Supercomputing Applications

NEDT Noise Equivalent Diode Temperature

NEE Net Ecosystem Exchange
NEN Near Earth Network

netCDF Network Common Data Form NFS Network File System/Server

NISN NASA Integrated Services Network

NRT Near Real Time

NOAA National Oceanic and Atmospheric Administration

NSIDC National Snow and Ice Data Center

NVM Non-Volatile Memory

NWP Numerical Weather Prediction

N\A Not applicable

OCO Orbiting Carbon Observatory

ORBNUM Orbit Number File

Object Oriented Data Technology OODT Operational Readiness Review ORR **ORT Operational Readiness Test**

Observing System Simulation Experiment **OSSE**

One Second Time Command **OSTC** PALS Passive and Active L-Band System

PALSAR Phased Array L-Band Synthetic Aperture Radar

Planetary Constants Kernel PcK **PDR** Preliminary Design Review

Pointing, Position, Phasing and Coordinate System **PPPCS**

PR Problem Report

PRF Pulse Repetition Frequency PRI Pulse Repetition Interval

Programmable Read Only Memory PROM **PSD Product Specification Document**

Quality Assurance QA

Radians rad

Random Access Memory RAM Reflector Boom Assembly **RBA**

Rate Buffered Data RBD **RBE** Radiometer Back End

RDD Release Description Document Radiometer Digital Electronics **RDE**

RF Radio Frequency **Request For Action RFA** Radiometer Front End **RFE**

Radio Frequency Interference RFI

Root mean square **RMS** Root sum square RSS Read Only Memory **ROM** revolutions per minute **RPM** Radar Vegetation Index RVI System Administrator SA SAR Synthetic Aperture Radar

Spacecraft S/C

Spin Control Electronics SCE

SCLK Spacecraft Clock

Software Development Plan SDP

Science Data System SDS Science Definition Team SDT **International System** SI

SITP System Integration and Test Plan **SMAP** Soil Moisture Active Passive **SMEX** Soil Moisture Experiment

Soil Moisture and Ocean Salinity Mission **SMOS**

August 31, 2015

SMP Software Management Plan

Signal to noise ratio **SNR** SOC Soil Organic Carbon

SOM Software Operators Manual Software Quality Assurance SOA

SPDM Science Process and Data Management

SPG Standards Process Group **SPK** Spacecraft Kernel

SQA Software Quality Assurance SPS Science Production Software

SRF Science Orbit Reference Frame SRR System Requirements Review **SRTM** Shuttle Radar Topography Mission SSM/I Special Sensor Microwave/Imager

Software Test Plan STP

Seconds sec

TAI International Atomic Time **Brightness Temperature** TB

TBC To Be Confirmed To Be Determined **TBD TBR** To Be Resolved

TCP/IP Transmission Control Protocol/Internet Protocol

TEC **Total Electron Content**

TM Trademark TOA Time of Arrival **TPS** Third Party Software

Unified Modeling Language **UML** University of Montana U-MT

United States Department of Agriculture **USDA**

Coordinated Universal Time UTC V&V Verification and Validation VWC Vegetation Water Content