Soil Moisture Active Passive (SMAP) Mission

Enhanced Level 3 Passive Soil Moisture Product Specification Document

Initial Release

Steven Chan

Nov 15, 2016

JPL D-56292

National Aeronautics and Space Administration



Jet Propulsion Laboratory 4800 Oak Grove Drive Pasadena, California 91109-8099 California Institute of Technology

Copyright 2016 California Institute of Technology. U.S. Government sponsorship acknowledged. The research was carried out at the Jet Propulsion Laboratory, California Institute of Technology, under a contract with the National Aeronautics and Space Administration.

Soil Moisture Active Passive (SMAP) Enhanced Level 3 Passive Soil Moisture Product Specification Document

Initial Release

| Prepared by: | | |
|--|------|--|
| Steven Chan SMAP Algorithm Development Team | Date | |
| Approved by: | | |
| R. Scott Dunbar SMAP Algorithm Development Lead | Date | |
| Maher Hanna SMAP SDS Project Element Manager | Date | |
| Simon Yueh SMAP Project Scientist | Date | |

DOCUMENT CHANGE LOG

| REVISION | DATE | SECTIONS CHANGED | REASON FOR CHANGE (ECR #) |
|----------|-------------|---------------------|------------------------------|
| - | Nov 5, 2016 | | Initial Release |
| | | | |
| | | | |
| | | | |
| | | | |
| | | | |
| | | | |
| | | | |
| | | | |
| | | | |
| | | | |
| | | | |
| | | | |
| | | | |
| | | | |
| | | | |
| | | | |
| | | | |
| | | | |
| | | | |
| | | | |
| | | | |
| | | | |

TABLE OF CONTENTS

| 1 | INTE | RODUCTION | . 6 |
|---|-------|----------------------------|-----|
| | 1.1 I | DENTIFICATION | . 6 |
| | | SCOPE | |
| | | THE SMAP MISSION | |
| | | Data Products | |
| | 1.5 I | L3_SM_P_E OVERVIEW | 10 |
| 2 | DAT | A PRODUCT ORGANIZATION | 12 |
| | | FILE FORMAT | |
| | 2.2 I | HDF5 Notation | 12 |
| | 2.2.1 | HDF5 File | 12 |
| | 2.2.2 | HDF5 Group | 12 |
| | 2.2.3 | HDF5 Dataset | 13 |
| | 2.2.4 | HDF5 Datatype | 13 |
| | 2.2.5 | HDF5 Dataspace | 14 |
| | 2.2.6 | HDF5 Attribute | 14 |
| | 2.3 | SMAP FILE ORGANIZATION | 14 |
| | 2.3.1 | Structure | 14 |
| | 2.3.2 | Data | 14 |
| | 2.3.3 | Element Types | 15 |
| | 2.3.4 | File Level Metadata | 16 |
| | 2.3.5 | Local Metadata | |
| | 2.4 I | DATA DEFINITION STANDARDS | 17 |
| | 2.4.1 | Array Representation | |
| | | FILL/GAP VALUES | |
| | 2.6 I | FLEXIBLE DATA DESIGN | 21 |
| 3 | EASI | E 2.0 GRID | 22 |
| 4 | PRO | DUCT DEFINITION | 24 |
| - | | Overview | |
| | | PRODUCT NAMES | |
| | | VOLUME | |
| | 4.4 I | L3_SM_P_E Product Metadata | 25 |
| | 4.5 I | Data Structure | 32 |
| | 4.6 I | PARAMETER DEFINITIONS | 33 |
| | 4.6.1 | latitude | 33 |
| | 4.6.2 | longitude | 34 |
| | 4.6.3 | tb_time_seconds | 34 |
| | 4.6.4 | tb_time_utc | 34 |
| | 4.6.5 | latitude_centroid | 34 |
| | 4.6.6 | longitude_centroid | 35 |
| | 4.6.7 | boresight_incidence | 35 |
| | 4.6.8 | tb_h_corrected | 35 |
| | | | |

| 6 | APPE | NDIX A: ACRONYMS AND ABBREVIATIONS | 48 |
|---|------------------|--|----|
| | | THERS | |
| | | NHANCED PRODUCTS (DECEMBER 2016) | |
| | | RODUCT SPECIFICATION DOCUMENTS | |
| | | LGORITHM THEORETICAL BASIS DOCUMENTS | |
| | | LANS | |
| | | EQUIREMENTS | |
| 5 | REFE | RENCES | 45 |
| | 4.6.27 | roughness_coefficient | 43 |
| | 4.6.26 | | |
| | 4.6.25 | | |
| | 4.6.24 | = | |
| | 4.6.23 | ***** *= * * * > = * * * > = * * * * * * * * * * * * * * * * * * | |
| | 4.6.22 | surface_temperature | 42 |
| | 4.6.21 | vegetation_water_content | |
| | 4.6.20 | | |
| | 4.6.19 | | |
| | 4.6.18 | | |
| | 4.6.17 | | |
| | 4.6.16 | | |
| | 4.6.15 | | |
| | 4.6.13 | | |
| | 4.6.12 4.6.13 | $=1$ $=$ $\mathcal{C}=$ | |
| | 4.6.11 | tb_4_corrected | |
| | 4.6.10 | = = | |
| | | tb_v_corrected | |
| | | | _ |

1 INTRODUCTION

1.1 Identification

This is the Product Specification Document (PSD) for the SMAP Enhanced Level 3 Passive Soil Moisture Data Product for the Science Data System (SDS) of the Soil Moisture Active Passive (SMAP) project. The product provides gridded data of 6:00 am (descending) and 6:00 pm (ascending) SMAP radiometer-based soil moisture retrieval, ancillary data, and quality-assessment flags on a 9-km Earth-fixed grid.

1.2 Scope

This document describes the file format and data contents of the SMAP Enhanced Level 3 Passive Soil Moisture Data Product (hereafter referred to as 'L3_SM_P_E' for brevity) for external software interfaces. The SMAP Science Data Management and Archive Plan Document provides a more comprehensive explanation of this product within the context of the SMAP instrument, algorithms, and software.

1.3 The SMAP Mission

The SMAP mission is a unique mission that combines passive (radiometer) and active (radar) observations to provide global mapping of soil moisture and freeze/thaw state with unprecedented accuracy, resolution, and coverage. The resulting space-based hydrosphere state measurements will improve:

- Understanding of the processes that link the terrestrial water, energy and carbon cycles
- Estimate of global water and energy fluxes at the land surface
- Measurement of net carbon flux in boreal landscapes
- Weather and climate forecast skill
- Flood prediction and drought monitoring capabilities

Table 1 is a summary of the SMAP instrument functional requirements derived from its science measurement needs. The goal is to combine the various positive attributes of the radar and radiometer observations, including spatial resolution, sensitivity to soil moisture, surface roughness, and vegetation, to estimate soil moisture at a resolution of 10 km and freeze-thaw state at a resolution of 1-3 km.

Table 1: SMAP Mission Requirements

| Scientific Measurement Requirements | Instrument Functional Requirements | | |
|--|---|--|--|
| Soil Moisture: | L-Band Radiometer (1.41 GHz): | | |
| $\sim \pm 0.04 \text{ cm}^3/\text{cm}^3$ volumetric accuracy (1- | Polarization: V, H, T ₃ , and T ₄ | | |
| sigma) in the top 5 cm for vegetation water | Resolution: 40 km | | |
| content $\leq 5 \text{ kg/m}^2$ | Radiometric Uncertainty*: 1.3 K | | |
| Hydrometeorology at ~10 km resolution | L-Band Radar (1.26 and 1.29 GHz): | | |
| Hydroclimatology at ~40 km resolution | Polarization: VV, HH, HV (or VH) | | |
| | Resolution: 10 km | | |
| | Relative accuracy*: 0.5 dB (VV and | | |
| | HH) | | |
| | Constant incidence angle** between | | |
| | 35° and 50° | | |
| Freeze/Thaw State: | L-Band Radar (1.26 GHz & 1.29 | | |
| Capture freeze/thaw state transitions in | <u>GHz)</u> : | | |
| integrated vegetation-soil continuum with two- | Polarization: HH | | |
| day precision at the spatial scale of landscape | Resolution: 3 km | | |
| variability (~3 km) | Relative accuracy*: 0.7 dB (1 dB per | | |
| | channel if 2 channels are used) | | |
| | Constant incidence angle** between | | |
| | 35° and 50° | | |
| Sample diurnal cycle at consistent time of day | Swath Width: ~1000 km | | |
| (6 am/6 pm Equator crossing); | Minimize Faraday rotation | | |
| Global, ~3 day (or better) revisit; | (degradation factor at L-band) | | |
| Boreal, ~2 day (or better) revisit | | | |
| Observation over minimum of three annual | Baseline three-year mission life | | |
| cycles | | | |
| * Includes precision and calibration stability | | | |
| ** Defined without regard to local topographic v | ariation | | |

The SMAP instrument incorporates an L-band radar and an L-band radiometer that share a single feedhorn and parabolic mesh reflector. As shown in Figure 1, the reflector is offset from nadir and rotates about the nadir axis at 14.6 rpm (nominal), providing a conically scanning antenna beam with a surface incidence angle of approximately 40°. The provision of constant incidence angle across the swath simplifies data processing and enables accurate repeat-pass estimates of soil moisture and freeze/thaw change. The reflector has a diameter of 6 m, providing a radiometer 3 dB antenna footprint of 40 km (root-ellipsoidal-area). The real-aperture radar footprint is 30 km, defined by the two-way antenna beamwidth. The real-aperture radar and radiometer data will be collected globally during both ascending and descending passes.

To obtain the desired high spatial resolution, the radar employs range and Doppler discrimination. The radar data can be processed to yield resolution enhancement to 1-3 km spatial resolution over the outer 70% of the 1000-km swath. Data volume constraints prohibit

the downlinking of the entire radar data acquisition. Radar measurements that enable high-resolution processing will be collected during the morning overpass over all land regions as well as over surrounding coastal oceans. During the evening overpass, data north of 45° N will be collected and processed to support robust detection of landscape freeze/thaw transitions. The SMAP baseline orbit parameters are:

- Orbit altitude: 685 km (2-3 day average revisit globally and 8-day exact repeat)
- Inclination: 98 degrees, sun-synchronous
- Local time of ascending node: 6 pm (6 am descending local overpass time)

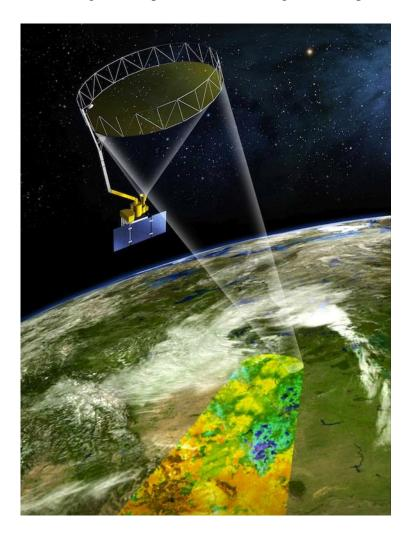


Figure 1: The SMAP mission concept consists of an L-band radar and radiometer sharing a single spinning 6-m mesh antenna in a sun-synchronous dawn / dusk orbit.

The SMAP radiometer measures the four Stokes parameters, T_H , T_V , T_3 , and T_4 at 1.41 GHz. The T_H and T_V channels are the pure horizontally and vertically polarized brightness temperatures. The cross-polarized T_3 -channel measurement can be used to correct for possible

Faraday rotation caused by the ionosphere. Mission planners expect that the selection of the 6 am sun-synchronous SMAP orbit should minimize the effect of Faraday rotation.

Anthropogenic Radio Frequency Interference (RFI), principally from ground-based surveillance radars, can contaminate both radar and radiometer measurements at L-band. Early measurements and results from ESA's Soil Moisture and Ocean Salinity (SMOS) mission indicate that in some regions RFI is present and detectable. The SMAP radar and radiometer electronics and algorithms include design features to mitigate the effects of RFI. The SMAP radar utilizes selective filters and an adjustable carrier frequency to tune to predetermined RFI-free portions of the spectrum while on orbit. The SMAP radiometer will implement a combination of time and frequency diversity, kurtosis detection, and use of T₄ thresholds to detect and where possible mitigate RFI.

On July 7, 2015 the SMAP stopped operating, leaving the SMAP radiometer as the only operating instrument on the spacecraft. The following sections have been revised accordingly from the original PSD to acknowledge the current status of the SMAP observatory.

1.4 Data Products

The SMAP mission generates 22 different distributable data products. The products represent four levels of data processing. Level 1 products contain instrument related data. Level 1 products appear in granules that are based on half orbits of the SMAP satellite. The Northernmost and Southernmost orbit locations demarcate half orbit boundaries. Level 2 products contain output from geophysical retrievals that are based on instrument data. Level 2 products also appear in half orbit granules. Level 3 products contain global output of the Level 2 geophysical retrievals for an entire day. Level 4 products contain output from geophysical models that employ SMAP data.

Table 2 lists the standard SMAP data products. The table specifies two sets of short names. The SMAP Mission product short names were adopted by the SMAP mission to identify products. Users will find those short names in SMAP mission documentation, SMAP product file names and in the product metadata. The Data Centers will use ECS short names to categorize data products in their local databases. ECS short names will also appear in SMAP product metadata.

Table 2: Standard and Enhanced SMAP data products

| Product | Description | Gridding (Resolution) | Latency** | |
|----------------|---|--------------------------|---------------|--------------------------------|
| L1A_Radiometer | Radiometer Data in Time-Order | - | 12 <u>hrs</u> | |
| L1A_Radar | Radar Data in Time-Order | - | 12 <u>hrs</u> | |
| L1B_TB | Radiometer T _B in Time-Order | (36x47 km) | 12 <u>hrs</u> | |
| L1B_TB_E | Radiometer T_B Optimally Interpolated on EASE2.0 grid | 9 km | 12 <u>hrs</u> | Instrument Data |
| L1B_S0_LoRes | Low Resolution Radar ge in Time-Order | (5x30 km) | 12 <u>hrs</u> | |
| L1C_S0_HiRes | High Resolution Radar 🙇 in Half-Orbits | 1 km (1-3 km) | 12 <u>hrs</u> | |
| L1C_TB | Radiometer T _B in Half-Orbits | 36 km | 12 hrs | |
| L1C_TB_E | Radiometer T _B in Half-Orbits, Enhanced | 9 km | 12 hrs | |
| L2_SM_A | Soil Moisture (Radar) | 3 km | 24 <u>hrs</u> | |
| L2_SM_P | Soil Moisture (Radiometer) | 36 km | 24 <u>hrs</u> | |
| L2_SM_P_E | Soil Moisture (Radiometer, Enhanced)) | 9 km | 24 <u>hrs</u> | Science Data (Half-Orbit) |
| L2_SM_AP | Soil Moisture (Radar + Radiometer) | 9 km | 24 <u>hrs</u> | |
| L2_SM_SP | Soil Moisture (Sentinel Radar + Radiometer) 3 km | | Best effort | |
| L3_FT_A | Freeze/Thaw State (Radar) | 3 km | 50 <u>hrs</u> | |
| L3_FT_P | Freeze/Thaw State (Radiometer) | 36 km | 50 <u>hrs</u> | |
| L3_FT_P_E | Freeze/Thaw State (Radiometer, Enhanced) | 9 km | 50 <u>hrs</u> | |
| L3_SM_A | Soil Moisture (Radar) | 3 km | 50 <u>hrs</u> | Science Data (Daily Composite) |
| L3_SM_P | Soil Moisture (Radiometer) | 36 km | 50 <u>hrs</u> | |
| L3_SM_P_E | Soil Moisture (Radiometer, Enhanced) | 9 km | 50 <u>hrs</u> | |
| L3_SM_AP | Soil Moisture (Radar + Radiometer) | 9 km | 50 <u>hrs</u> | |
| L4_SM | Soil Moisture (Surface and Root Zone) | 9 km | 7 days | Science |
| L4_C | Carbon Net Ecosystem Exchange (NEE) | 9 km | 14 days | Value-Added |

1.5 L3_SM_P_E Overview

The enhanced SMAP L3_SM_P_E product is a daily global composite of the enhanced SMAP L2_SM_P_E product, which contains gridded data of 6:00 am (descending) and 6:00 pm (ascending) SMAP radiometer-based soil moisture retrieval, ancillary data, and quality-assessment flags on the global 9-km Equal-Area Scalable Earth (EASE 2.0) Grid designed by the

National Snow and Ice Data Center (NSIDC). To generate the enhanced SMAP L3_SM_P_E product the processing software ingests one day's worth of L2_SM_P_E granules and create individual global composites as two-dimensional arrays for each output parameter defined in the L2_SM_P_E product. Descending (6:00 am) and ascending (6:00 pm) data are stored in separate arrays. Wherever data overlap occurs (typically at high latitudes), data point whose acquisition time is closest to the 6:00 am local solar time (for descending passes) or 6:00 pm local solar time (for ascending passes) is chosen.

2 DATA PRODUCT ORGANIZATION

2.1 File Format

All SMAP standard products are in the Hierarchical Data Format version 5 (HDF5). The HDF5 is a general-purpose file format and programming library for storing scientific data. The National Center for Supercomputing Applications (NCSA) at the University of Illinois developed HDF to help scientists share data more easily. Use of the HDF library enables users to read HDF files regardless of the underlying computing environments. HDF files are equally accessible in Fortran, C/C++, and other high-level computation packages such as IDL or MATLAB.

The HDF Group, a spin-off organization of the NCSA, is responsible for development and maintenance of HDF. Users should reference The HDF Group website at http://www.hdfgroup.org to download HDF software and documentation.

2.2 HDF5 Notation

HDF5 represents a significant departure from the conventions of previous versions of HDF. The changes that appear in HDF5 provide flexibility to overcome many of the limitations of previous releases. The basic building blocks have been largely redefined, and are more powerful but less numerous. The key concepts of the HDF5 Abstract Data Model are Files, Groups, Datasets, Datatypes, Attributes and Property Lists. The following sections provide a brief description of each of these key HDF5 concepts.

2.2.1 **HDF5 File**

A File is the abstract representation of a physical data file. Files are containers for HDF5 Objects. These Objects include Groups, Datasets, and Datatypes.

2.2.2 **HDF5 Group**

Groups provide a means to organize the HDF5 Objects in HDF5 Files. Groups are containers for other Objects, including Datasets, named Datatypes and other Groups. In that sense, groups are analogous to directories that are used to categorize and classify files in standard operating systems.

The notation for files is identical to the notation used for Unix directories. The root Group is "/". A Group contained in root might be called "/myGroup." Like Unix directories, Objects appear in Groups through "links". Thus, the same Object can simultaneously be in multiple Groups.

2.2.3 HDF5 Dataset

The Dataset is the HDF5 component that stores user data. Each Dataset associates with a Dataspace that describes the data dimensions, as well as a Datatype that describes the basic unit of storage element. A Dataset can also have Attributes.

2.2.4 HDF5 Datatype

A Datatype describes a unit of data storage for Datasets and Attributes. Datatypes are subdivided into Atomic and Composite Types.

Atomic Datatypes are analogous to simple basic types in most programming languages. HDF5 Atomic Datatypes include Time, Bitfield, String, Reference, Opaque, Integer, and Float. Each atomic type has a specific set of properties. Examples of the properties associated with Atomic Datatypes are:

- Integers are assigned size, precision, offset, pad byte order, and are designated as signed or unsigned.
- Strings can be fixed or variable length, and may or may not be null-terminated.
- References are constructs within HDF5 Files that point to other HDF5 Objects in the same file.

HDF5 provides a large set of predefined Atomic Datatypes. Table 3 lists the Atomic Datatypes that are used in SMAP data products.

| HDF5 Atomic | Description | |
|----------------|---|--|
| Datatypes | Description | |
| H5T_STD_U8LE | unsigned, 8-bit, little-endian integer | |
| H5T_STD_U16LE | unsigned, 16-bit, little-endian integer | |
| H5T_STD_U32LE | unsigned, 32-bit, little-endian integer | |
| H5T_STD_U64LE | unsigned, 64-bit, little-endian integer | |
| H5T_STD_I8LE | signed, 8-bit, little-endian integer | |
| H5T_STD_I16LE | signed, 16-bit, little-endian integer | |
| H5T_STD_I32LE | signed, 32-bit, little-endian integer | |
| H5T_STD_I64LE | Signed, 64-bit, little-endian integer | |
| H5T_IEEE_F32LE | 32-bit, little-endian, IEEE floating point | |
| H5T_IEEE_F64LE | 64-bit, little-endian, IEEE floating point | |
| H5T_C_S1 | character string made up of one or more bytes | |

Table 3: HDF5 Atomic Datatypes

Composite Datatypes incorporate sets of Atomic datatypes. Composite Datatypes include Array, Enumeration, Variable Length and Compound.

• The Array Datatype defines a multi-dimensional array that can be accessed atomically.

- Variable Length presents a 1-D array element of variable length. Variable Length Datatypes are useful as building blocks of ragged arrays.
- Compound Datatypes are composed of named fields, each of which may be dissimilar Datatypes. Compound Datatypes are conceptually equivalent to structures in the C programming language.

Named Datatypes are explicitly stored as Objects within an HDF5 File. Named Datatypes provide a means to share Datatypes among Objects. Datatypes that are not explicitly stored as Named Datatypes are stored implicitly. They are stored separately for each Dataset or Attribute they describe. None of the SMAP data products employ Enumeration or Compound data types.

2.2.5 HDF5 Dataspace

A Dataspace describes the rank and dimension of a Dataset or Attribute. For example, a "Scalar" Dataspace has a rank of 1 and a dimension of 1. Thus, all subsequent references to "Scalar" Dataspace in this document imply a single dimensional array with a single element.

Dataspaces provide considerable flexibility to HDF5 products. They incorporate the means to subset associated Datasets along any or all of their dimensions. When associated with specific properties, Dataspaces also provide the means for Datasets to expand as the application requires.

2.2.6 HDF5 Attribute

An Attribute is a small aggregate of data that describes Groups or Datasets. Like Datasets, Attributes are also associated with a particular Dataspace and Datatype. Attributes cannot be subsetted or extended. Attributes themselves cannot have Attributes.

2.3 SMAP File Organization

2.3.1 Structure

SMAP data products follow a common convention for all HDF5 Files. Use of this convention provides uniformity of data access and interpretation.

The SMAP Project uses HDF5 Groups to provide an additional level of data organization. All metadata that pertain to the complete data granule are members of the "/Metadata" Group. All other data are organized within Groups that are designed specifically to handle the structure and content of each particular data product.

2.3.2 **Data**

All data in HDF5 files are stored in individual Datasets. All of the Datasets in an SMAP product are assigned to an HDF5 Group. A standard field name is associated with each Dataset. The field name is a unique string identifier. The field name corresponds to the name of the data

element the Dataset stores. This document lists these names with the description of each data element that they identify.

Each Dataset is associated with an HDF5 Dataspace and an HDF5 Datatype. They provide a minimally sufficient set of parameters for reading the data using standard HDF5 tools.

2.3.3 Element Types

SMAP HDF5 employs the Data Attribute "Type" to classify every data field as a specific data type. The "Type" is an embellishment upon the standard HDF5 Datatypes that is designed specifically to configure SMAP data products.

Table 4 lists all of the "Type" strings that appear in the SMAP data products. The table maps each SMAP "Type" to a specific HDF5 Datatype in both the HDF5 file and in the data buffer. The table also specifies the common conceptual data type that corresponds to the "Type" in SMAP executable code.

Table 4: Element Type Definitions

| Туре | HDF5 Datatype (File) | HDF5 Datatype (Buffer) | Conceptual Type |
|------------|--|------------------------|---------------------|
| Unsigned8 | H5T_STD_U8LE | H5T_NATIVE_UCHAR | unsigned integer |
| Unsigned16 | H5T_STD_U16LE | H5T_NATIVE_USHORT | unsigned integer |
| Unsigned24 | H5T_STD_U16LE, with precision set to 24 bits, and size set to 3 bytes. | H5T_NATIVE_INT | unsigned integer |
| Unsigned32 | H5T_STD_U32LE | H5T_NATIVE_UINT | unsigned integer |
| Unsigned64 | H5T_STD_U64LE | H5T_NATIVE_ULLONG | unsigned integer |
| Signed8 | H5T_STD_I8LE | H5T_NATIVE_SCHAR | signed integer |
| Signed16 | H5T_STD_I16LE | H5T_NATIVE_SHORT | signed integer |
| Signed32 | H5T_STD_I32LE | H5T_NATIVE_INT | signed integer |
| Signed64 | H5T_STD_I64LE | H5T_NATIVE_LLONG | signed integer |
| Float32 | H5T_IEEE_F32LE | H5T_NATIVE_FLOAT | floating point |
| Float64 | H5T_IEEE_F64LE | H5T_NATIVE_DOUBLE | floating point |
| FixLenStr | H5T_C_S1 | H5T_NATIVE_CHAR | character string |
| VarLenStr | H5T_C_S1, where the length is set to H5T_VARIABLE | H5T_NATIVE_CHAR | character string |

SMAP HDF5 files employ two different types of string representation. "VarLenStr" are strings of variable length. "VarLenStr" provides greater flexibility to represent character strings. In an effort to make SMAP HDF5 more friendly to users who wish to use netCDF software, SMAP products restrict the use of "VarLenStr". "FixLenStr" are strings with a prescribed fixed-length. "FixLenStr" are useful for fixed length strings that are stored in large multi-dimension array. UTC time stamps are an excellent example of the type of data that store well in a "FixLenStr".

2.3.4 File Level Metadata

All metadata that describe the full content of each granule of the SMAP data product are stored within the explicitly named "/Metadata" Group. SMAP metadata are handled using exactly the same procedures as those that are used to handle SMAP data. The contents of each Attribute that stores metadata conform to one of the SMAP Types. Like data, each metadata element is also assigned a shape. Most metadata elements are stored as scalars. A few metadata elements are stored as arrays.

SMAP data products represent file level metadata in two forms. One form appears in one or more Attributes within the Metadata Group. Combined, those Attributes contain a complete representation of the product metadata. The content conforms to the ISO 19115-2 models in ISO 19139 compliant XML.

The second form of the metadata appears in a set of HDF5 Groups under the "/Metadata" Group. Each of these HDF5 Groups represents one of the major classes in the ISO 19115-2 model. These HDF5 Groups contain a set of HDF5 Attributes. Each HDF5 Attributes represents a specific ISO attribute of the associated ISO class. Although this representation inherits design from the ISO model, it does not completely conform to the model. In many cases, the names of the HDF5 Attributes match those used in the ISO model. In some situations, names were changed to provide greater clarity to SMAP users who are not familiar with the ISO model. Furthermore, to ease metadata searches, the structure of Groups within Groups was limited to four levels.

2.3.5 Local Metadata

SMAP standards incorporate additional metadata that describe each HDF5 Dataset within the HDF5 file. Each of these metadata elements appear in an HDF5 Attribute that is directly associated with the HDF5 Dataset. Wherever possible, these HDF5 Attributes employ names that conform to the Climate and Forecast (CF) conventions. Table 5 lists the CF names for the HDF5 Attributes that SMAP products typically employ.

Table 5: SMAP Specific Local Attributes

| CF Compliant Attribute Name | Description | Required? |
|-----------------------------|--|-----------|
| units | Units of measure. Appendix E lists applicable units for various data elements in this product. | Yes |

| CF Compliant Attribute Name | Description | Required? |
|--------------------------------|---|--------------------------------------|
| valid_max | The largest valid value for any element in the Dataset. The data type in valid_max matches the type of the associated Dataset. Thus, if the associated Dataset stores float32 values, the corresponding valid_max will also be float32. | No |
| valid_min | The smallest valid value for any element in the Dataset. The data type in valid_min matches the type of the associated Dataset. Thus, if the associated Dataset stores float32 values, the corresponding valid_min will also be float32. | No |
| _FillValue | Specification of the value that will appear in the Dataset when an element is missing or undefined. The data type of _FillValue matches the type of the associated Dataset. Thus, if the associated Dataset stores float32 values, the corresponding _FillValue will also be float32. | Yes for all numeric data types |
| long_name | A descriptive name that clearly describes the content of the associated Dataset. | Yes |
| coordinates | Identifies auxiliary coordinate variables in the data product. | No |
| flag_values | Provides a list of flag values that appear in bit flag variables. Should be used in conjunction with local HDF5 attribute <i>flag_meanings</i> . Only appears with bit flag variables. | No |
| flag_masks | Provides a list of bit fields that express Boolean or enumerated flags. Only appears with bit flag variables or enumerated data types. | No |
| flag_meanings | Provides descriptive words or phrases for each potential bit flag value. Should be used in conjunction with local HDF5 attribute <i>flag_values</i> . | No |

2.4 Data Definition Standards

Section 4.6 of this document specifies the characteristics and definitions of every data element stored in this SMAP data product. Table 6 defines each of the specific characteristics that are listed in that section of this document. Some of these characteristics correspond with the SMAP HDF5 Attributes that are associated with each Dataset. Data element characteristics that correspond to SMAP HDF5 Attributes bear the same name. The remaining characteristics are descriptive data that help users better understand the data product content.

In some situations, a standard characteristic may not apply to a data element. In those cases, the field contains the character string 'n/a'. Hexadecimal representation sometimes indicates data content more clearly. Numbers represented in hexadecimal begin with the character string '0x'.

Table 6: Data Element Characteristic Definitions

| Characteristic | Definition |
|------------------|---|
| Туре | The data representation of the element within the storage medium. The storage class specification must conform to a valid SMAP type. The first column in table 3 lists all of the valid values that correspond to this characteristic. |
| Shape | The name of the shape data element that specifies the rank and dimension of a particular data set. |
| Valid_max | The expected minimum value for a data element. In most instances, data element values never fall below this limit. However, some data elements, particularly when they do not reflect normal geophysical conditions, may contain values that fall below this limit. |
| Valid_min | The expected maximum value for a data element. In most instances, data element values never exceed this limit. However, some data elements, particularly when they do not reflect normal geophysical conditions, may contain values that exceed this limit. |
| Valid Values | Some data elements may store a restricted set of values. In those instances, this listing specifies the values that the data element may store. |
| Nominal Value | Some data elements have an expected value. In those instances, this listing provides that expected value. Nominal values are particularly common among a subset of the metadata elements. |
| String Length | This characteristic specifies the length of the data string that represents a single instance of the data element. This characteristic appears exclusively for data elements of FixLenStr type. |
| Units | Units of measure. Typical values include "deg", "degC", "Kelvins", "m/s", "m", "m**2", "s" and "counts". Appendix A and Appendix E include references to important data measurement unit symbols. |

2.4.1 Array Representation

This document employs array notation to demonstrate and clarify the correspondence among data elements in different product data elements. The array notation adopted in this document is similar to the standards of the Fortran programming language. Indices are one based. Thus, the first index in each dimension is one. This convention is unlike C or C++, where the initial index in each dimension is zero. In multidimensional arrays, the leftmost subscript index changes most rapidly. Thus, in this document, array elements ARRAY(15,1,5) and ARRAY(16,1,5) are stored contiguously.

HDF5 is designed to read data seamlessly regardless of the computer language used to write an application. Thus, elements that are contiguous using the dimension notation in this document will appear in contiguous locations in arrays for reading applications in any language with an HDF5 interface.

This document differentiates among array indices based on relative contiguity of storage of elements referenced with consecutive numbers in that index position. A faster or fastest moving index implies that the elements with consecutive numbers in that index position are stored in relative proximity in memory. A slower or slowest moving index implies that the elements referenced with consecutive indices are stored more remotely in memory. For instance, given array element ARRAY(15,1,5) in Fortran, the first index is the fastest moving index and the third index is the slowest moving index. On the other hand, given array element array[4][0][14] in C, the first index is the slowest moving index and the third index is the fastest moving index.

2.5 Fill/Gap Values

SMAP data products employ fill and gap values to indicate when no valid data appear in a particular data element. Fill values ensure that data elements retain the correct shape. Gap values locate portions of a data stream that do not appear in the output data file.

Fill values appear in the SMAP L3_SM_P_E Product when the L3_SM_P_E SPS can process some, but not all, of the input data for a particular swath grid cell. Fill data may appear in the product in any of the following circumstances:

- One of Science Production Software (SPS) executables that generate the SMAP
 L3_SM_P_E Product is unable to calculate a particular science or engineering data value.
 The algorithm encounters an error. The error disables generation of valid output. The
 SPS reports a fill value instead.
- Some of the required science or engineering algorithmic input are missing. Data over the region that contributes to particular grid cell may appear in only some of the input data streams. Since data are valuable, the L3_SM_P_E Product records any outcome that can be calculated with the available input. Missing data appear as fill values.
- Non-essential information is missing from the input data stream. The lack of nonessential information does not impair the algorithm from generating needed output. The missing data appear as fill values.
- Fill values appear in the input radiometer L1C_TB_E product.

SMAP data products employ a specific set of data values to connote that an element is fill. The selected values that represent fill are dependent on the data type. Table 7 lists the values that represent fill in SMAP products based on data type:

| Туре | Value | Pattern |
|------------------------------|----------------------|------------------------|
| Float32, Float64 | -999999 | Large, negative number |
| Signed8, NormSigned8 | -127 | Type minimum + 1 |
| Signed16, NormSigned16 | -32767 | Type minimum + 1 |
| Signed24 | -8388607 | Type minimum + 1 |
| Signed32 | -2147483647 | Type minimum + 1 |
| Signed64 | -9223372036854775807 | Type minimum + 1 |
| Unsigned8 | 254 | Type maximum - 1 |
| Unsigned16 | 65534 | Type maximum - 1 |
| Unsigned24 | 16777214 | Type maximum - 1 |
| Unsigned32 | 4294967294 | Type maximum - 1 |
| Unsigned64 | 18446744073709551614 | Type maximum - 1 |
| FixedLenString, VarLenString | NA | Not available |

Table 7: Fill Values in SMAP Data Products

No valid value in the L3_SM_P_E product is equal to the values that represent fill. If any exceptions should exist in the future, the L3_SM_P_E content will provide a means for users to discern between elements that contain fill and elements that contain genuine data values. This document will also contain a description of the method used to ascertain which elements are fill and which elements are genuine.

The L3_SM_P_E product records gaps when entire frames within the time span of a particular data granule do not appear. Gaps can occur under one of two conditions:

- One or more complete frames of data are missing from all data streams.
- The subset of input data that is available for a particular frame is not sufficient to process any frame output.

The L1C_TB_E Product records gaps in the product level metadata. The following conditions will indicate that no gaps appear in the data product:

- Only one instance of the attributes *Extent/rangeBeginningDateTime* and *Extent/rangeEndingDateTime* will appear in the product metadata.
- The character string stored in metadata element *Extent/rangeBeginningDateTime* will match the character string stored in metadata element *OrbitMeasuredLocation/halfOrbitStartDateTime*.
- The character string stored in metadata element *Extent/rangeEndingDateTime* will match the character string stored in metadata element *OrbitMeasuredLocation/halfOrbitStopDateTime*.

One of two conditions will indicate that gaps appear in the data product:

• The time period covered between *Extent/rangeBeginningDateTime* and *Extent/RangeEndingDateTime* does not cover the entire half orbit as specified in *OrbitMeasuredLocation/halfOrbitStartDateTime* and *OrbitMeasuredLocation/halfOrbitStartDateTime*.

• More than one pair of Extent/rangeBeginningDateTime and Extent/rangeEndingDateTime appears in the data product. Time periods within the time span of the half orbit that do not fall within the sets of Extent/rangeBeginningDateTime and Extent/rangeEndingDateTime constitute data gaps.

2.6 Flexible Data Design

HDF5 format gives the SMAP Level Products a high degree of flexibility. This flexibility in turn gives SMAP end product users the capability to write software that does not need to be modified to accommodate unforeseeable changes in the SMAP products. Since changes to the products are certain to take place over the life of the SMAP mission, users are encouraged to use software techniques that take advantage of some of the features in HDF5.

For example, users can write a product reader that selects only those product data elements they wish to read from an SMAP Level Product file. With the appropriate design, this software will not need to change, regardless of the number, the size, or the order of the current data product entries. Indeed, the only changes users need to implement would take place if they should choose to read a newly defined data element after a product upgrade.

For those users who wish to extract a specific subset of the data from an SMAP Product, the HDF5 routines H5Dopen and H5Dread (h5dopen_f and h5dread_f in FORTRAN) are very useful. H5Dopen requires two input parameters, the first is an HDF5 file/group identifier, the second is a character string that contains the name of a Dataset. H5Dopen returns the identifier for the specified Dataset in the product file. HDF5 routine H5Dread then uses the Dataset identifier to fetch the contents. H5Dread places the contents of the Dataset in a specified output variable.

Once the data element is located and read, users can generate standardized code that reads the metadata associated with each element. Users of the SMAP Level Products should employ the same methods to read metadata and standard data elements.

3 EASE 2.0 Grid

The data in the SMAP L2_SM_P_E product are presented on a 9-km global projection. The projection is based on NSIDC EASE 2.0 Grid specifications for SMAP. The EASE 2.0 Grid has a flexible formulation. By adjusting one scaling parameter it is possible to generate a family of multi-resolution grids that "nest" within one another. The nesting can be made "perfect" in that smaller grid cells can be tessellated to form larger grid cells, as shown in Fig. 2.

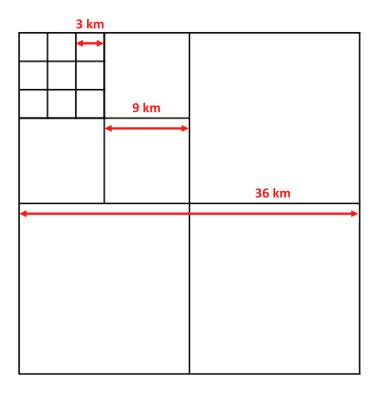


Figure 2: Perfect nesting in EASE 2.0 Grid – smaller grid cells can be tessellated to form larger grid cells.

This feature of perfect nesting provides SMAP data products with a convenient common projection for both high-resolution radar observations (now unavailable) and low-resolution radiometer observations, as well as their derived geophysical products.

A nominal EASE 2.0 Grid dimension of 9 km has been selected for the enhanced L1C_TB_E and L2/3_SM_P_E products. A comparison of EASE 2.0 Grid at these three grid resolutions is shown in Fig. 3.

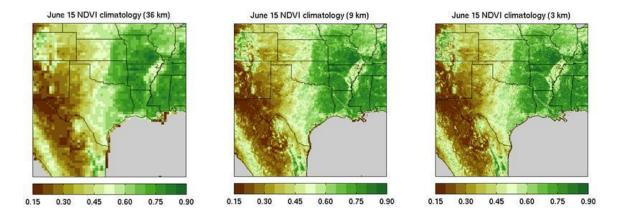


Figure 3: Example of ancillary NDVI climatology data displayed on the SMAP 36-km, 9-km, and 3-km grids.

For brevity, the 9-km global EASE 2.0 Grid projection used by the enhanced L2/3_SM_P_E is denoted as M09 thereafter in this document. An example of this projection is shown in Fig. 4. Each grid cell has a nominal area of about $9 \times 9 \text{ km}^2$, regardless of longitudes and latitudes. Under this projection, all global data arrays have dimensions of 1624 rows and 3856 columns.

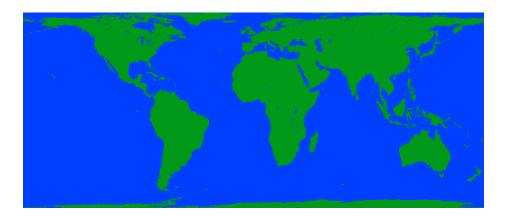


Figure 4: Global Cylindrical EASE 2.0 Grid projection (Figure credited to NSIDC)

4 PRODUCT DEFINITION

4.1 Overview

The enhanced SMAP L3_SM_P_E product is a daily global composite of the enhanced SMAP L2 SM P E product, which contains gridded data of 6:00 am (descending) and 6:00 pm (ascending) SMAP radiometer-based soil moisture retrieval, ancillary data, and qualityassessment flags on the global 9-km Equal-Area Scalable Earth (EASE 2.0) Grid designed by the National Snow and Ice Data Center (NSIDC). To generate the enhanced SMAP L3 SM P E product the processing software ingests one day's worth of L2 SM P_E granules and create individual global composites as two-dimensional arrays for each output parameter defined in the L2_SM_P_E product. Descending (6:00 am) and ascending (6:00 pm) data are stored in separate arrays. Wherever data overlap occurs (typically at high latitudes), data point whose acquisition time is closest to the 6:00 am local solar time (for descending passes) or 6:00 pm local solar time (for ascending passes) is chosen.

4.2 Product Names

L3_SM_P_E data product file names conform to the following convention:

SMAP_L3_SM_P_E[Date Stamp] [Composite Release ID] [Product Counter].[extension]

Example: SMAP_L3_SM_P_E_20141225_ R00400_002.h5

Orbit Number A five-digit sequential number of the orbit flown by the SMAP

spacecraft when the data was acquired. Orbit 0 begins at launch.

Date stamp in Universal Coordinated Time (UTC) of the date that Date Stamp

corresponds to the product. The date stamp conforms to the

YYYYMMDD convention.

Composite Release ID An ID that incorporates changes to any processing condition that might impact product results. The Composite Release ID contains three other shorter ID's: [R][Launch Indicator][Major ID][Minor ID]. The Launch Indicator distinguishes between pre-launch or preinstrument commissioned data. ('0' for simulated or preliminary observations whereas '1' for observations at or after the time of instrument commissioning) A two-digit Major ID indicates major releases due to changes in algorithm or processing approach. A two-digit Minor ID indicates minor releases due to changes not

considered by a change in Major ID.

Product A three-digit counter that tracks the number of times that a

Counter particular product type for a specific half orbit has been generated. Extension '.h5' for science product data and '.qa' for QA product data.

4.3 Volume

The following estimates represent the combined data volume of metadata and the actual science data of the product:

Daily volume: 703.70 MBytes

Yearly volume: 256.85 GBytes

4.4 L3 SM P E Product Metadata

The metadata elements in the L3_SM_P_E product appear in two forms. One form appears in one or more Attributes within the Metadata Group. Combined, those Attributes contain a complete representation of the product metadata. The content conforms to the ISO 19115-2 models in ISO 19139 compliant XML.

The second form of the metadata appears in a set of HDF5 groups under the Metadata Group. Each of these HDF5 Groups represents one of the major classes in the ISO structure. These groups contain a set of HDF5 attributes. Each HDF5 Attribute set represents a specific ISO attribute of the associated ISO class. Although this representation inherits design from the ISO model, it does not completely conform to the model. In many cases, the names of the HDF5 Attributes match those used in the ISO model. In some situations, names were changed to provide greater clarity to SMAP users who are not familiar with the ISO model. Furthermore, to ease metadata searches, the structure of Groups within Groups was limited to four levels.

Table 8 describes the subgroups of the Metadata group, and the attributes within each group. The first column of table 8 specifies a major class in the ISO 19115 metadata model. The second column provides the name of the HDF5 Group under "/Metadata" where attributes associated with the corresponding class will appear. The third column lists the names of the subgroups and attributes where specific metadata values appear. The fourth column provides valid values for each element. Constant values appear with no diacritical marks. Variable values are encapsulated by carats <>. All of the metadata elements that appear in table 8 should also appear in every L3_SM_P_E Product file.

Table 8: Granule Level Metadata in the L3_SM_P_E Product

| Representative ISO Class | SMAP HDF5 Metadata Subgroup | SMAP HDF5 Subpath | SMAP HDF5 Attribute | Definition | |
|---------------------------|--------------------------------|---|----------------------|---|--|
| | | | | | |
| | | | antennaRotationRate | <the (rpm)="" antenna="" in="" minute="" per="" rate="" revolution="" rotation=""></the> | |
| | | platform | description | The SMAP observatory houses an L-band radiometer that operates at 1.40 GHz and an L-band radar that operates at 1.26 GHz. The instruments share a rotating reflector antenna with a 6 meter aperture that scans over a 1000 km swath. The bus is a 3 axis stabilized spacecraft that provides momentum compensation for the rotating antenna. | |
| | | | identifier | SMAP | |
| | | | | | |
| MD_AcquisitionInformation | AcquisitionInformation | radar, radiometer | description | The SMAP radar instrument employs an L-band conically scanned system and SAR processing techniques to achieve moderate resolution (1 km) backscatter measurements over a very wide 1000 km swath. | |
| | | | identifier | SMAP SAR | |
| | | | type | L-band Synthetic Aperture Radar | |
| | | | | | |
| | | platformDocument, radarDocument, radiometerDocument | edition | <the document,="" edition="" if<br="" of="" publication="" reference="" the="">available to the general public.></the> | |
| | | | publicationDate | <the available="" date="" document,="" general="" if="" of="" public.="" publication="" reference="" the="" to=""></the> | |
| | | | title | <the document,="" if<br="" of="" publication="" reference="" the="" title="">available to the general public.></the> | |
| | | | | | |
| | | | | | |
| | | | evaluationMethodType | <the "directinternal"="" a="" all="" based="" being="" data="" dataset="" dataset,="" evaluated.="" evaluating="" evaluation="" inspection="" internal="" is="" items="" means="" method="" method.="" of="" on="" quality="" required="" the="" to="" type="" where="" within=""></the> | |
| | | DomainConsistency | measureDescription | <the consistency="" description="" domain="" measurement.="" of="" the=""></the> | |
| DQ_DataQuality | DataQuality | DomainConsistency | nameOfMeasure | <the measurements="" name="" of="" the=""></the> | |
| | | | unitOfMeasure | Percent | |
| | | | value | <a 0="" 100="" and="" between="" measure=""> | |
| | | | | | |
| | | CompletenessOmission | evaluationMethodType | <the "directinternal"<="" data="" evaluation="" method.="" of="" p="" quality="" type=""></the> | |

| | | | means the method of evaluating the quality of a dataset based on inspection of items within the dataset, where all data required is internal to the dataset being evaluated.> |
|-----------------------|-----------------------|----------------------------|--|
| | | measureDescription | <the completeness="" description="" measurement.="" of="" omission="" the=""></the> |
| | | nameOfMeasure | Percent of Missing Data |
| | | unitOfMeasure | Percent |
| | | value | <a 0="" 100="" and="" between="" measure=""> |
| | | | |
| | | scope | <a are="" data="" elements="" for<br="" list="" of="" product,="" that="" the="" used="">DataQuality measurement> |
| | | CompositeReleaseID | <smap associated="" composite="" data="" id="" product="" release="" this="" with=""></smap> |
| | | ECSVersionID | <identifier delivered="" ecs<br="" major="" specifies="" that="" to="" version="">(EOSDIS Core System). Value runs from 001 to 999></identifier> |
| | | SMAPShortName | <the data="" mission="" name="" of="" product="" product.="" short="" smap="" this=""></the> |
| | | UUID | |
| | | abstract | |
| | | characterSet | utf8 |
| | | creationDate | <date created="" data="" file="" product="" this="" was="" when=""></date> |
| DS_Dataset/ | DatasetIdentification | credit | <identify authorship="" generation<br="" institutional="" of="" product="" the="">software and the data system that automates its production.></identify> |
| MD_DataIdentification | Datasettdentmeation | fileName | <the data="" file.="" name="" of="" product="" this=""></the> |
| | | language | eng |
| | | originatorOrganizationName | Jet Propulsion Laboratory |
| | | otherCitationDetails | <the description="" generation="" of="" product="" software<br="" state="" the="">for this data product file.></the> |
| | | purpose | <the data="" description="" file.="" of="" product="" purpose="" the="" this=""></the> |
| | | shortName | <the 8="" characters.="" data="" ecs="" in="" name="" of="" product="" short="" this=""></the> |
| | | spatialRepresentationType | grid |
| | | status | onGoing |
| | | topicCategory | geoscientificInformation |
| | | description | <the and="" data="" description="" extents="" of="" product.="" spatial="" temporal="" the=""></the> |
| EX_Extent | Extent | eastBoundLongitude | <the (longitude="" -180="" 180="" and="" between="" boundary="" covers="" data="" degrees="" degrees)="" eastern="" extent="" measure="" most="" of="" product="" spatial="" the=""></the> |

| | | T | | <the boundary="" data<="" extent="" most="" northern="" of="" spatial="" th="" the=""></the> |
|-------------------------------|---------------------------|------------------------|-------------------------------------|--|
| | | | northBoundLatitude | product covers (Latitude measure between -90 degrees and 90 degrees)> |
| | | | rangeBeginningDateTime | <character and="" data="" date="" element="" in="" indicates="" initial="" of="" product="" string="" that="" the="" time=""></character> |
| | | | rangeEndingDateTime | <character and="" data="" date="" element="" final="" in="" indicates="" of="" product.="" string="" that="" the="" time=""></character> |
| | | | southBoundLatitude | <the boundary="" data<br="" extent="" most="" of="" southern="" spatial="" the="">product covers (Latitude measure between -90 degrees and 90 degrees)></the> |
| | | | westBoundLongitude | <the boundary="" data<br="" extent="" most="" of="" spatial="" the="" western="">product covers (Longitude measure between -180 degrees and 180 degrees)></the> |
| | | | | |
| | | | edition | <the definition="" document="" grid="" of="" the="" version=""></the> |
| | | GridDefinitionDocument | publicationDate | <the date="" definition="" document="" grid="" of="" publication="" the=""></the> |
| | | GriddennitionDocument | title | <the definition="" document="" grid="" of="" the="" title=""></the> |
| | | | | |
| | GridSpatialRepresentation | Column, Row | dimensionSize | <the arrays="" dimension="" in="" of="" size="" specific<br="" the="" this="">projection are organized in this data product file></the> |
| | | | resolution | <the data="" each="" in="" kilometer="" point="" represents,="" resolution="" spatial=""></the> |
| | | GridDefinition | description | <the applied="" data="" definition="" description="" for="" generation="" grid="" of="" product="" the=""></the> |
| MD_GridSpatialRepresentat ion | | | identifier | <the data="" definition="" grid="" identifying="" name="" of="" product="" short="" the="" this=""></the> |
| | | | | |
| | | | cellGeometry | <indication area="" as="" data="" grid="" of="" or="" point=""></indication> |
| | | | controlPointAvailability | <indication (0="" 1="" and="" are="" available="" available)="" control="" implies="" not="" of="" or="" points="" whether=""></indication> |
| | | | georeferencedParameters | <the conversion="" for="" geographic="" information="" interest="" location="" map="" of="" parameters="" projection="" the="" to="" used=""></the> |
| | | | numberOfDimensions | <the arrays="" dimensions="" in="" number="" of="" specific<br="" the="" this="">projection are organized in this data product file></the> |
| | | | orientationParameterAvailability | <indication are<br="" not="" of="" or="" orientation="" parameters="" whether="">available (0 implies not available and 1 implies available)></indication> |
| | | | transformationParameterAvailability | <the for="" indication="" of="" parameters="" the="" transformation<br="" whether="">exists or not (0 implies not available and 1 implies available)></the> |
| | | | | |
| LI_Lineage/LE_Source | Lineage | L2_SM_P | DOI | <a associated="" digital="" identifier="" input="" object="" p="" product.<="" the="" with=""> This field appears only for the Lineage class that describes the |

| | | | | SMAP science data product.> |
|----------------------------|-----------------------|--|----------------------|--|
| | | | creationDate | <date corresponding="" created="" file="" input="" product="" the="" was="" when=""></date> |
| | | | description | <description data="" each="" files="" generate="" input="" of="" product.="" the="" this="" to="" used=""></description> |
| | | | fileName | <the corresponding="" file.="" input="" name="" of="" product="" the=""></the> |
| | | | identifier | <the associated="" data="" input="" name="" product.="" science="" short="" smap="" the="" with=""></the> |
| | | | resolution | <the data="" each="" in="" kilometer="" point="" represents,="" resolution="" spatial=""></the> |
| | | | version | <the associated="" composite="" data="" id="" input="" product.="" smap="" the="" version="" with=""></the> |
| | | | creationDate | <date ancillary="" corresponding="" created="" file="" input="" the="" was="" when=""></date> |
| | | EASEGRID_LON_M, | description | Date when the corresponding animary input file was created <description ancillary="" data="" each="" file="" generate="" input="" of="" product.="" this="" to="" used=""></description> |
| | | InputConfiguration, MetadataConfiguration, | fileName | <the ancillary="" file.="" input="" name="" of="" the=""></the> |
| | | OutputConfiguration, | version | <the ancillary="" file.="" input="" number="" of="" the="" version=""></the> |
| | | RunConfiguration | | |
| | | | | |
| | | | | |
| SD OrbitMeasuredLocation | OrbitMeasuredLocation | | startRevNumber | <the among="" granules="" input="" lowest="" number="" orbit="" product="" the=""></the> |
| SD_OrbitivieasuredLocation | | | stopRevNumber | <the among="" granules="" highest="" input="" number="" orbit="" product="" the=""></the> |
| | | | | |
| | | | ATBDDate | <time atbd="" date="" of="" release="" specifies="" stamp="" that="" the=""></time> |
| | | | ATBDTitle | <the atbd="" of="" the="" title=""></the> |
| | | | ATBDVersion | <version atbd.="" for="" identifier="" the=""></version> |
| | | | SWVersionID | <a 001="" 999="" from="" identifier="" runs="" software="" that="" to="" version=""> |
| | | | algorithmDate | <date algorithm.="" associated="" current="" of="" the="" version="" with=""></date> |
| LI_Lineage/LE_ProcessStep | D 0. | | algorithmDescription | <descriptive about="" algorithm(s)="" in="" product<br="" text="" the="">generation software for this data product.></descriptive> |
| | ProcessStep | | algorithmTitle | <the algorithm="" data="" for="" name="" of="" product.="" representative="" the="" this=""></the> |
| | | | algorithmVersionID | <identifier 001="" 999="" algorithm="" current="" from="" runs="" specifies="" that="" the="" to="" value="" version.=""></identifier> |
| | | | documentDate | <release date="" description="" document.="" for="" software="" the=""></release> |
| | | | documentVersion | <version description="" document.="" for="" identifier="" software="" the=""></version> |
| | | | documentation | |
| | | | epochJulianDate | <julian 2451545="" date="" epoch="" j2000,="" of="" the=""></julian> |

| | | epochUTCDateTime | <utc 2000-01-<br="" date="" epoch="" j2000,="" of="" the="" time="">01T11:58:55.816Z></utc> |
|--------------------------------------|-------------------------------|--------------------------|---|
| | | identifier | <name data="" for="" generation="" of="" product="" software="" the="" this=""></name> |
| | | parameterVersionID | <identifier current="" of="" processing<br="" specifies="" that="" the="" version="">parameters. Value runs from 001 to 999.></identifier> |
| | | processDescription | <short by="" concept="" data="" description="" of="" processing="" product<br="" the="">generation software.></short> |
| | | processor | <name facility="" generation="" of="" product="" the=""></name> |
| | | softwareDate | |
| 1 | | softwareTitle | <the facility="" generation="" of="" product="" the="" title=""></the> |
| | | stepDateTime | < A character string that specifies the date and the time when the product was generated.> |
| | | timeVariableEpoch | <the epoch="" for="" mission="" of="" smap="" the="" time="" variable=""></the> |
| | | | |
| | | SMAPShortName | <the data="" mission="" name="" of="" product="" product.="" short="" smap="" this=""></the> |
| | | characterSet | utf8 |
| DS_Series/MD_DataIdentifi | ProductSpecificationDocum ent | edition | <edition document="" for="" identifier="" product="" specification="" the=""></edition> |
| cation | | language | eng |
| | | publicationDate | <date document="" of="" product="" publication="" specification="" the=""></date> |
| | | title | <the document="" of="" product="" specification="" the="" title=""></the> |
| | | | |
| | | MissingSamples | <the data="" in="" missing="" number="" of="" products="" samples="" this=""></the> |
| DQ_DataQuality | OA | OutOfBoundsSamples | <the are="" boundary="" exceeding="" number="" of="" predefined="" samples="" that="" the=""></the> |
| DQ_DataQuanty | QA . | QAPercentOutOfBoundsData | <percent are="" exceeding="" of="" predefined<br="" samples="" that="" the="">boundary with respect to the total samples in this data product></percent> |
| | | TotalSamples | <the all="" data="" in="" number="" of="" product="" samples="" this=""></the> |
| | | | |
| DS_Dataset/MD_DataIdenti fication | QADatasetIdentification | abstract | An ASCII product that contains statistical information on data product results. These statistics enable data producers and users to assess the quality of the data in the data product granule. |
| | Q/ IDatasetidentification | creationDate | <the date="" generated.="" product="" qa="" that="" the="" was=""></the> |
| | | fileName | <the name="" of="" product.="" qa=""></the> |
| DS_Series/MD_DataIdentifi | SeriesIdentification - | CompositeReleaseID | <smap composite="" data="" generate="" id="" identifies="" product="" release="" that="" the="" this="" to="" used=""></smap> |
| cation | Screendentineation | ECSVersionID | <identifier 001="" 999="" delivered="" ecs.="" from="" major="" runs="" specifies="" that="" to="" value="" version=""></identifier> |

| abstract | |
|----------------------------------|--|
| characterSet | utf8 |
| cnaracterSet | |
| credit | <identify authorship="" generation<br="" institutional="" of="" product="" the="">software and the data system that automates its production.></identify> |
| format | HDF5 |
| formatVersion | <the for="" generation="" hdf5="" library="" of="" product="" the="" used="" version=""></the> |
| identifier_product_DOI | < digital object identifier for the Level 1C S0 HiRes Product> |
| language | eng |
| longName | <the (up="" 80="" characters="" data="" long="" long)="" name="" of="" product="" this="" to=""></the> |
| maintenanceAndUpdateFrequency | As needed |
| maintenanceDate | <specifies a="" anticipated="" be="" date="" might="" next="" product="" the="" this="" to="" update="" when=""></specifies> |
| mission | Soil Moisture Active Passive (SMAP) |
| otherCitationDetails | <the description="" generation="" of="" product="" software<br="" state="" the="">for this data product file.></the> |
| pointOfContact | <the daac="" data="" distributed="" from.="" is="" name="" of="" product="" the="" this=""></the> |
| purpose | <the data="" description="" file.="" of="" product="" purpose="" the="" this=""></the> |
| resourceProviderOrganizationName | National Aeronautics and Space Administration |
| revisionDate | <date and="" generate<br="" of="" release="" software="" that="" the="" time="" to="" used="" was="">this data product.></date> |
| shortName | <the 8="" characters.="" data="" ecs="" in="" name="" of="" product="" short="" this=""></the> |
| spatialRepresentationType | grid |
| status | Ongoing |
| topicCategory | geoscientificInformation |

4.5 Data Structure

The enhanced SMAP L3_SM_P_E product is a daily global composite of the enhanced SMAP L2_SM_P_E product, which contains gridded data of 6:00 am (descending) and 6:00 pm (ascending) SMAP radiometer-based soil moisture retrieval, ancillary data, and quality-assessment flags on the global 9-km Equal-Area Scalable Earth (EASE 2.0) Grid designed by the National Snow and Ice Data Center (NSIDC). To generate the enhanced SMAP L3_SM_P_E product the processing software ingests one day's worth of L2_SM_P_E granules and create individual global composites as two-dimensional arrays for each output parameter defined in the L2_SM_P_E product. Descending (6:00 am) and ascending (6:00 pm) data are stored in separate arrays. This organization is reflected schematically in Fig. 5. All data elements appear in the HDF5 Global Projection Group.

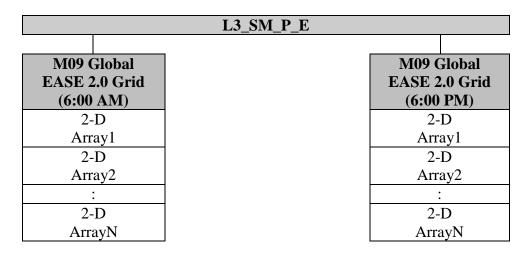


Figure 5: L3_SM_P_E data organization.

Table 9 describes the output parameters of a typical L3_SM_P_E granule based on its associated L2_SM_P_E half-orbit granules acquired within a day. All data element arrays are two-dimensional with 1624 rows and 3658 columns.

| 0 1 1 1 | | D (| T T •/ | 35 (3.3) | G |
|---------------------|-----------|------|---------------|----------|---------|
| Output Parameter | Precision | Byte | Unit | Method | Section |
| latitude | Float32 | 4 | Degree | 2 | 4.6.1 |
| longitude | Float32 | 4 | Degree | 2 | 4.6.2 |
| tb_time_seconds | Float64 | 8 | Second | 1 | 4.6.3 |
| tb_time_utc | Char24 | 24 | N∖A | 1 | 4.6.4 |
| latitude_centroid | Float32 | 4 | Degree | 1 | 4.6.5 |
| longitude_centroid | Float32 | 4 | Degree | 1 | 4.6.6 |
| boresight_incidence | Float32 | 4 | Degree | 1 | 4.6.7 |
| tb_h_corrected | Float32 | 4 | Kelvin | 3 | 4.6.8 |
| tb_v_corrected | Float32 | 4 | Kelvin | 3 | 4.6.9 |

Table 9: L3_SM_P_E output parameters

| tb_3_corrected | Float32 | 4 | Kelvin | 3 | 4.6.10 |
|----------------------------|---------|---|-----------------|--------|--------|
| tb_4_corrected | Float32 | 4 | Kelvin | 3 | 4.6.11 |
| tb_qual_flag_h | Uint16 | 2 | N∖A | 4 | 4.6.12 |
| tb_qual_flag_v | Uint16 | 2 | $N \setminus A$ | 4 | 4.6.13 |
| tb_qual_flag_3 | Uint16 | 2 | N∖A | 4 | 4.6.14 |
| tb_qual_flag_4 | Uint16 | 2 | N∖A | 4 | 4.6.15 |
| soil_moisture_error | Float32 | 4 | m3/m3 | 4 or 6 | 4.6.16 |
| soil_moisture | Float32 | 4 | m3/m3 | 4 | 4.6.17 |
| vegetation_opacity | Float32 | 4 | N∖A | 5 | 4.6.18 |
| retrieval_qual_flag | Uint16 | 2 | N∖A | 4 | 4.6.19 |
| surface_flag | Uint16 | 2 | N∖A | 4 | 4.6.20 |
| vegetation_water_content | Float32 | 4 | kg/m2 | 6 | 4.6.21 |
| surface_temperature | Float32 | 4 | Kelvin | 6 | 4.6.22 |
| static_water_body_fraction | Float32 | 4 | N∖A | 6 | 4.6.23 |
| radar_water_body_fraction | Float32 | 4 | N∖A | 6 | 4.6.24 |
| freeze_thaw_fraction | Float32 | 4 | N∖A | 6 | 4.6.25 |
| albedo | Float32 | 4 | N\A | 6 | 4.6.26 |
| roughness_coefficient | Float32 | 4 | N∖A | 6 | 4.6.27 |

Method:

- 1. From L1C_TB_E.
- 2. From 9-km EASE 2.0 Grid array definition.
- 3. Value corrected for the presence of water wherever water/land areal fraction is below a threshold. When the fraction is zero, no correction is performed.
- 4. Determined by L2_SM_P_E processing software.
- 5. Available only with option algorithms that use two polarization channels.
- 6. From external ancillary data whose location and time stamp coincide with those of the input data.

4.6 Parameter Definitions

4.6.1 latitude

Latitude of the center of a 9-km EASE 2.0 grid cell.

Precision: Float32 Dimensions: 3856 × 1624

Valid_min: -90.0 Valid_max: +90.0 Unit: Degree

4.6.2 **longitude**

Longitude of the center of a 9-km EASE 2.0 grid cell.

Precision: Float32

Dimensions: 3856×1624

Valid_min: -180.0 Valid_max: +180.0 Unit: Degree

4.6.3 **tb_time_seconds**

Arithmetic average of the UTC acquisition times as reported in the fore- and aft-looking groups in the input L1C_TB_E granule. The result is expressed in J2000 seconds (the number of seconds since 11:58:55.816 on January 1, 2000 UT).

Precision: Float64

Dimensions: 3856×1624

Valid_min: 0
Valid_max: N\A
Unit: Second

4.6.4 **tb_time_utc**

Arithmetic average of the UTC acquisition times in ASCII string representation as reported in the fore- and aft-looking groups in the input L1C_TB_E granule. The result is expressed in J2000 seconds (the number of seconds since 11:58:55.816 on January 1, 2000 UT).

Precision: Char24

Dimensions: 3856×1624

Valid_min: '2015-01-31T00:00:00.000Z'

 $Valid_max: N\A$ Unit: $N\A$

4.6.5 latitude_centroid

Arithmetic average of the latitudes of L1B_TB observations interpolated at a 9-km EASE 2.0 grid cell as reported in the fore- and aft-looking groups in the input L1C_TB_E granule.

Precision: Float32

Dimensions: 3856×1624

Valid_min: -90.0

Nov 15, 2016 SMAP Enhanced Level 3 Passive Soil Moisture Data Product Specification Document

Valid_max: +90.0 Unit: Degree

4.6.6 **longitude_centroid**

Arithmetic average of the longitudes of L1B_TB observations interpolated at a 9-km EASE 2.0 grid cell as reported in the fore- and aft-looking groups in the input L1C_TB_E granule.

Precision: Float32

Dimensions: 3856×1624

Valid_min: -180.0 Valid_max: +180.0 Unit: Degree

4.6.7 **boresight_incidence**

Arithmetic average of the boresight incidence of L1B_TB observations interpolated at a 9-km EASE 2.0 grid cell as reported in the fore- and aft-looking groups in the input L1C_TB_E granule. The incidence angle is defined as the included angle between the antenna boresight vector and the normal to the Earth's surface.

Precision: Float32

Dimensions: 3856×1624

Valid_min: 0.0
Valid_max: 90.0
Unit: Degree

4.6.8 **tb_h_corrected**

Arithmetic average of L1B_TB's horizontally polarized brightness temperature interpolated at a 9-km EASE 2.0 grid cell as reported in the fore- and aft-looking groups in the input L1C_TB_E granule. Wherever water fraction is below a threshold, water brightness temperature correction is applied to this parameter prior to L2_SM_P_E inversion.

Precision: Float32

Dimensions: 3856×1624

Valid_min: 0.0 Valid_max: 340.0 Unit: Kelvin

4.6.9 **tb_v_corrected**

Arithmetic average of L1B_TB's vertically polarized brightness temperature interpolated at a 9-km EASE 2.0 grid cell as reported in the fore- and aft-looking groups in the input L1C_TB_E granule. Wherever water fraction is below a threshold, water brightness temperature correction is applied to this parameter prior to L2_SM_P_E inversion.

Precision: Float32

Dimensions: 3856×1624

Valid_min: 0.0 Valid_max: 340.0 Unit: Kelvin

4.6.10 **tb_3_corrected**

Arithmetic average of L1B_TB's 3rd Stokes parameter interpolated at a 9-km EASE 2.0 grid cell as reported in the fore- and aft-looking groups in the input L1C_TB_E granule. Wherever water fraction is below a threshold, water brightness temperature correction is applied to this parameter prior to L2_SM_P_E inversion.

Precision: Float32

Dimensions: 3856×1624

Valid_min: -50.0 Valid_max: 50.0 Unit: Kelvin

4.6.11 **tb 4 corrected**

Arithmetic average of L1B_TB's 4th Stokes parameter interpolated at a 9-km EASE 2.0 grid cell as reported in the fore- and aft-looking groups in the input L1C_TB_E granule. Wherever water fraction is below a threshold, water brightness temperature correction is applied to this parameter prior to L2_SM_P_E inversion.

Precision: Float32

Dimensions: 3856×1624

Valid_min: -50.0 Valid_max: 50.0 Unit: Kelvin

4.6.12 **tb_qual_flag_h**

A 16-bit binary string of 1's and 0's formed by applying a Boolean 'OR' operation between the same data fields from both the fore- and aft-looking groups in the input L1C_TB_E granule. A '0' indicates that both the fore-looking and aft-looking observations in L1C_TB_E met a given quality criterion as described in L1B_TB_E's tb_qual_flag_h data field; a '1' indicates that the same criterion was not met by either the fore-looking or aft-looking (or both) observations in L1C_TB_E. Bit position '0' refers to the least significant digit.

Precision: Uint16

Dimensions: 3856×1624

 $\begin{array}{lll} Valid_min: & 0 \\ Valid_max: & 65,536 \\ Unit: & N \backslash A \end{array}$

4.6.13 **tb_qual_flag_v**

A 16-bit binary string of 1's and 0's formed by applying a Boolean 'OR' operation between the same data fields from both the fore- and aft-looking groups in the input L1C_TB_E granule. A '0' indicates that both the fore-looking and aft-looking observations in L1C_TB_E met a given quality criterion as described in L1B_TB_E's tb_qual_flag_v data field; a '1' indicates that the same criterion was not met by either the fore-looking or aft-looking (or both) observations in L1C_TB_E. Bit position '0' refers to the least significant digit.

Precision: Uint16

Dimensions: 3856×1624

 Valid_min:
 0

 Valid_max:
 65,536

 Unit:
 N\A

4.6.14 **tb_qual_flag_3**

A 16-bit binary string of 1's and 0's formed by applying a Boolean 'OR' operation between the same data fields from both the fore- and aft-looking groups in the input L1C_TB_E granule. A '0' indicates that both the fore-looking and aft-looking observations in L1C_TB_E met a given quality criterion as described in L1B_TB_E's tb_qual_flag_3 data field; a '1' indicates that the same criterion was not met by either the fore-looking or aft-looking (or both) observations in L1C_TB_E. Bit position '0' refers to the least significant digit.

Precision: Uint16

Dimensions: 3856×1624

 Valid_min:
 0

 Valid_max:
 65,536

 Unit:
 N\A

4.6.15 **tb qual flag 4**

A 16-bit binary string of 1's and 0's formed by applying a Boolean 'OR' operation between the same data fields from both the fore- and aft-looking groups in the input L1C_TB_E granule. A '0' indicates that both the fore-looking and aft-looking observations in L1C_TB_E met a given quality criterion as described in L1B_TB_E's tb_qual_flag_4 data field; a '1' indicates that the same criterion was not met by either the fore-looking or aft-looking (or both) observations in L1C_TB_E. Bit position '0' refers to the least significant digit.

Precision: Uint16

Dimensions: 3856×1624

 Valid_min:
 0

 Valid_max:
 65,536

 Unit:
 N\A

4.6.16 soil_moisture_error

Estimated '1-sigma' error of the retrieved soil moisture using the baseline retrieval algorithm.

Precision: Float32

Dimensions: 3856×1624

Valid_min: 0.02

Valid_max: Soil porosity

Unit: m3/m3

4.6.17 soil_moisture

Estimated soil moisture as returned by the L2_SM_P_E processing software. The *soil_moisture* field is internally linked to the output produced by the baseline algorithm (option 2 as of now).

Precision: Float32

Dimensions: 3856×1624

Valid min: 0.02

Valid_max: Soil porosity

Unit: m3/m3

4.6.18 vegetation_opacity

Estimated vegetation opacity as returned by the L2_SM_P_E processing software. Note that this parameter is the same 'tau' parameter normalized by the cosine of the incidence angle in the 'tau-omega' model. That's,

$$\tau = \frac{b \ VWC}{\cos \theta}$$

The *vegetation_opacity* field is internally linked to the output produced by the baseline algorithm (option 2 as of now).

Precision: Float32

Dimensions: 3856×1624

 $\begin{array}{lll} Valid_min: & 0.01 \\ Valid_max: & 5.00 \\ Unit: & N \hspace{-0.5mm} \backslash A \end{array}$

4.6.19 retrieval_qual_flag

A 16-bit binary string of 1's and 0's that indicate whether retrieval was performed or not at a given grid cell. When retrieval was performed, it contains additional bits to further indicate the exit status and quality of the retrieval. A summary of bit definition of the *retrieval_qual_flag* field is listed below. The *retrieval_qual_flag* field is internally linked to the output produced by the baseline algorithm (option 2 as of now).

Precision: Uint16

Dimensions: 3856×1624

 Valid_min:
 0

 Valid_max:
 65,536

 Unit:
 N\A

| Bit | Retrieval Information | Bit Value and Interpretation |
|------|-----------------------|---|
| 0 | Recommended Quality | 0: Soil moisture retrieval has recommended quality |
| | | 1: Soil moisture retrieval doesn't have recommended quality |
| 1 | Retrieval Attempted | 0: Soil moisture retrieval was attempted |
| | | 1: Soil moisture retrieval was skipped |
| 2 | Retrieval Successful | 0: Soil moisture retrieval was successful |
| | | 1: Soil moisture retrieval was not successful |
| 3 | Retrieval Successful | 0: Freeze/thaw state retrieval was successful |
| | | 1: Freeze/thaw state retrieval was not successful |
| 4-15 | Undefined | 0 (not used in L2_SM_P_E) |

4.6.20 surface_flag

A 16-bit binary string of 1's and 0's that indicate the presence or absence of certain surface conditions at a grid cell. In Table 10, a '0' indicates the presence of a surface condition favorable to soil moisture retrieval. Each surface condition is numerically compared against two non-negative thresholds: T1 and T2, where T1 < T2. In most cases, when a surface condition is found to be below T1, retrieval is attempted and flagged for recommended quality. Between T1 and T2, retrieval is still attempted but flagged for uncertain quality. Above T2, retrieval is skipped. A summary of surface conditions and their thresholds are listed below. The *surface_flag* field is internally linked to the output produced by the baseline algorithm (option 2 as of now).

Precision: Uint16

Dimensions: 3856×1624

 Valid_min:
 0

 Valid_max:
 65,536

 Unit:
 N\A

Table 10: L3_SM_P_E surface condition bit flag definition. Bit position '0' refers to the least significant bit. Final bit positions and definitions are subject to future revision and expansion as needed.

| Bit | Surface Condition | T1 | T2 | Bit Value and Interpretation |
|-----|------------------------------------|------|------|--|
| 0 | Static water | 0.05 | 0.10 | O: Water fraction less than T2: • Less than T1: Retrieval attempted and flagged for recommended quality • Between T1 and T2: Retrieval attempted and flagged for uncertain quality 1: Otherwise: • Above T2: Retrieval skipped |
| 1 | Radar-derived Water Fraction | 0.05 | 0.10 | O: Water fraction less than T2: • Less than T1: Retrieval attempted and flagged for recommended quality • Between T1 and T2: Retrieval attempted and flagged for uncertain quality 1: Otherwise: • Above T2: Retrieval skipped |
| 2 | Nearby Significant Water Bodies | N∖A | 1.00 | O: Distance to nearby significant water bodies greater than T2 (number of 36-km grid cells) • Greater than T2: Retrieval attempted and flagged for recommended quality Less than T2: Retrieval attempted and flagged for uncertain quality 1: Otherwise |
| 3 | Urban Area | 0.50 | 1.00 | O: Urban fraction less than T2: Less than T1: Retrieval attempted and flagged for recommended quality Between T1 and T2: Retrieval attempted |

| | | | | and flagged for uncertain quality |
|----|-----------------------------------|--------------------|--------------------|--|
| | | | | and flagged for uncertain quality |
| | | | | 1: Otherwise: |
| | | | | Above T2: Retrieval skipped O. Parainitation for this place than T2: On the province of the place than T2: |
| 4 | Precipitation | 2.77 78e- 04 | 7.06 00e- 03 | 0: Precipitation fraction less than T2: Less than T1: Retrieval attempted and flagged for recommended quality Between T1 and T2: Retrieval attempted and flagged for uncertain quality 1: Otherwise: Above T2: Retrieval skipped |
| 5 | Snow | 0.05 | 0.10 | O: Snow fraction less than T2: • Less than T1: Retrieval attempted and flagged for recommended quality • Between T1 and T2: Retrieval attempted and flagged for uncertain quality 1: Otherwise: • Above T2: Retrieval skipped |
| 6 | Permanent Ice | 0.05 | 0.10 | O: Ice fraction less than T2: • Less than T1: Retrieval attempted and flagged for recommended quality • Between T1 and T2: Retrieval attempted and flagged for uncertain quality 1: Otherwise: • Above T2: Retrieval skipped |
| 7 | Radiometer-based Frozen Ground | 0.05 | 0.10 | O: Freeze/thaw fraction less than T2: • Less than T1: Retrieval attempted and flagged for recommended quality • Between T1 and T2: Retrieval attempted and flagged for uncertain quality 1: Otherwise: • Above T2: Retrieval skipped |
| 8 | Model-based Frozen Ground | 0.05 | 0.10 | O: Freeze/thaw fraction less than T2: • Less than T1: Retrieval attempted and flagged for recommended quality Between T1 and T2: Retrieval attempted and flagged for uncertain quality 1: Otherwise: Above T2: Retrieval skipped |
| 9 | Mountainous Terrain | 3° | 6° | O: Slope standard deviation less than T2: • Less than T1: Retrieval attempted and flagged for recommended quality • Between T1 and T2: Retrieval attempted and flagged for uncertain quality 1: Otherwise: • Above T2: Retrieval skipped |
| 10 | Dense | 5.0 | 30.0 | 0: VWC less than T2: |

| | Vegetation | | | Less than T1 kg/m2: Retrieval attempted and flagged for recommended quality Between T1 and T2: Retrieval attempted and flagged for uncertain quality 1: Otherwise: Above T2: Retrieval skipped |
|-------|--------------|-----------------|----|---|
| 11 | Nadir Region | $N\backslash A$ | NA | 0 (not used in L2_SM_P) |
| 12-15 | Undefined | | | 0 (not used in L2_SM_P) |

4.6.21 vegetation_water_content

Estimated vegetation water content. This parameter is used as an input ancillary data parameter to the L2_SM_P_E processing software when the baseline algorithm is used.

Precision: Float32

Dimensions: 3856×1624

Valid_min: 0.0 Valid_max: 30.0 Unit: kg/m2

4.6.22 **surface_temperature**

Estimated effective soil temperature (averaged over the top 5-cm soil layer). This parameter is used as an input ancillary data parameter to the L2_SM_P_E processing software for both the baseline and option algorithms.

Precision: Float32

Dimensions: 3856×1624

Valid_min: 253.15 Valid_max: 313.15 Unit: Kelvin

4.6.23 static_water_body_fraction

Static water body fraction. If there are NW water pixels and NL land pixels within a 36-km grid cell, this parameter refers to the fraction of NW / (NW + NL).

Precision: Float32

Dimensions: 3856×1624

 Valid_min:
 0.0

 Valid_max:
 1.0

 Unit:
 N\A

4.6.24 radar_water_body_fraction

Radar-derived water body fraction. If there are NW water pixels and NL land pixels within a 36-km grid cell, this parameter refers to the fraction of NW / (NW + NL). Since the failure of the SMAP radar this field has been set to the $static_water_body_fraction$ field.

Precision: Float32

Dimensions: 3856×1624

 $\begin{array}{lll} Valid_min: & 0.0 \\ Valid_max: & 1.0 \\ Unit: & N \backslash A \\ \end{array}$

4.6.25 freeze thaw fraction

Freeze/thaw fraction. If there are NF frozen ground pixels and NT thawed land pixels within a 36-km grid cell, this parameter refers to the fraction of NF / (NF + NT). Since the failure of the SMAP radar this field has been derived from external soil temperature ancillary data.

Precision: Float32

Dimensions: 3856 × 1624

 Valid_min:
 0.0

 Valid_max:
 1.0

 Unit:
 N\A

4.6.26 **albedo**

Single-scattering albedo. Note that this parameter is the same 'omega' parameter in the 'tau-omega' model for a given polarization channel.

Precision: Float32

Dimensions: 3856×1624

 $\begin{array}{lll} Valid_min: & 0.0 \\ Valid_max: & 1.0 \\ Unit: & N \hspace{-0.5em} \backslash A \\ \end{array}$

4.6.27 roughness_coefficient

Roughness coefficient. Note that this parameter is the same 'h' coefficient in the 'tau-omega' model for a given polarization channel.

Initial Release
Nov 15, 2016
SMAP Enhanced Level 3 Passive Soil Moisture Data Product Specification Document

Precision: Float32

Dimensions: 3856×1624

 $\begin{array}{lll} Valid_min: & 0.0 \\ Valid_max: & 3.0 \\ Unit: & N \hspace{-0.5em} \backslash A \end{array}$

5 REFERENCES

5.1 Requirements

- SMAP Level 1 Mission Requirements and Success Criteria. (Appendix O to the Earth Systematic Missions Program Plan: Program-Level Requirements on the Soil Moisture Active Passive Project.). NASA Headquarters/Earth Science Division, Washington, DC.
- SMAP Level 2 Science Requirements. SMAP Project, JPL D-45955, Jet Propulsion Laboratory, Pasadena, CA.
- SMAP Level 3 Science Algorithms and Validation Requirements. SMAP Project, JPL D-45993, Jet Propulsion Laboratory, Pasadena, CA.
- SMAP Level 3 Mission System Requirements. SMAP Project, JPL D-45962, Jet Propulsion Laboratory, Pasadena, CA.
- SMAP Level 4 Science Data System Requirements. SMAP Project, JPL D-61680, Jet Propulsion Laboratory, Pasadena, CA.

5.2 Plans

- SMAP Science Data Management and Archive Plan. SMAP Project, JPL D-45973, Jet Propulsion Laboratory, Pasadena, CA.
- SMAP Science Data Calibration and Validation Plan. SMAP Project, JPL D-52544, Jet Propulsion Laboratory, Pasadena, CA.
- SMAP Applications Plan. SMAP Project, JPL D-53082, Jet Propulsion Laboratory, Pasadena, CA.
- SMAP Science Data System Management Plan. SMAP Project, Propulsion Laboratory, Pasadena, CA.
- SMAP Project Implementation Plan. SMAP Project, JPL D-45939, Jet Propulsion Laboratory, Pasadena, CA.

5.3 Algorithm Theoretical Basis Documents

- SMAP Algorithm Theoretical Basis Document: L1B and L1C Radar Products. SMAP Project, JPL D-53052, Jet Propulsion Laboratory, Pasadena, CA.
- SMAP Algorithm Theoretical Basis Document: L1B Radiometer Product. SMAP Project, GSFC-SMAP-006, NASA Goddard Space Flight Center, Greenbelt, MD.
- SMAP Algorithm Theoretical Basis Document: L1C Radiometer Product. SMAP Project, JPL D-53053, Jet Propulsion Laboratory, Pasadena, CA.
- SMAP Algorithm Theoretical Basis Document: L2 & L3 Radar Soil Moisture (Active)
 Products. SMAP Project, JPL D-66479, Jet Propulsion Laboratory, Pasadena, CA.
- SMAP Algorithm Theoretical Basis Document: L2 & L3 Radiometer Soil Moisture (Passive) Products. SMAP Project, JPL D-66480, Jet Propulsion Laboratory, Pasadena, CA.

- SMAP Algorithm Theoretical Basis Document: L2 & L3 Radar/Radiometer Soil Moisture (Active/Passive) Products. SMAP Project, JPL D-66481, Jet Propulsion Laboratory, Pasadena, CA.
- SMAP Algorithm Theoretical Basis Document: L3 Radar Freeze/Thaw (Active) Product.
 SMAP Project, JPL D-66482, Jet Propulsion Laboratory, Pasadena, CA.
- SMAP Algorithm Theoretical Basis Document: L4 Surface and Root-Zone Soil Moisture Product. SMAP Project, JPL D-66483, Jet Propulsion Laboratory, Pasadena, CA.
- SMAP Algorithm Theoretical Basis Document: L4 Carbon Product. SMAP Project, JPL D-66484, Jet Propulsion Laboratory, Pasadena, CA.

5.4 Product Specification Documents

- SMAP Level 1A Radar Product Specification Document. SMAP Project, JPL D-72543, Jet Propulsion Laboratory, Pasadena, CA.
- SMAP Level 1B Radar (L1C_S0_LoRes) Product Specification Document. SMAP Project, JPL D-72544, Jet Propulsion Laboratory, Pasadena, CA.
- SMAP Level 1A Radiometer Product Specification Document. SMAP Project, JPL D-92340, Jet Propulsion Laboratory, Pasadena, CA.
- SMAP Level 1B Radiometer (L1B_TB) Product Specification Document. SMAP Project, JPL D-72552, Jet Propulsion Laboratory, Pasadena, CA.
- SMAP Level 1C Radiometer (L1C_TB) Product Specification Document. SMAP Project, JPL D-72545, Jet Propulsion Laboratory, Pasadena, CA.
- SMAP Level 2 Active Soil Moisture (L2_SM_A) Product Specification Document. SMAP Project, JPL D-72546, Jet Propulsion Laboratory, Pasadena, CA.
- SMAP Level 2 Passive Soil Moisture (L2_SM_P) Product Specification Document.
 SMAP Project, JPL D-72547, Jet Propulsion Laboratory, Pasadena, CA.
- SMAP Level 2 Active/Passive Soil Moisture (L2_SM_AP) Product Specification Document. SMAP Project, JPL D-72548, Jet Propulsion Laboratory, Pasadena, CA.
- SMAP Level 3 Freeze-Thaw (L3_FT_A) Product Specification Document. SMAP Project, JPL D-72549, Jet Propulsion Laboratory, Pasadena, CA.
- SMAP Level 3 Active Soil Moisture (L3_SM_A) Product Specification Document.
 SMAP Project, JPL D-72550, Jet Propulsion Laboratory, Pasadena, CA.
- SMAP Level 3 Passive Soil Moisture (L3_SM_P) Product Specification Document. SMAP Project, JPL D-72551, Jet Propulsion Laboratory, Pasadena, CA.
- SMAP Level 3 Active/Passive Soil Moisture (L3_SM_AP) Product Specification Document. SMAP Project, JPL D-72552, Jet Propulsion Laboratory, Pasadena, CA.
- SMAP Level 4 Carbon (L4_C) Product Specification Document. SMAP Project, Jet Propulsion Laboratory, Pasadena, CA.
- SMAP Level 4 Soil Moisture (L4_SM) Product Specification Document. SMAP Project, Jet Propulsion Laboratory, Pasadena, CA.

5.5 Enhanced Products (December 2016)

SMAP Level 1B_TB_E Product Specification Document, JPL D-56289, Jet Propulsion

- Laboratory, Pasadena, CA.
- SMAP Level 1C_TB_E Product Specification Document. SMAP Project, JPL D-56290, Jet Propulsion Laboratory, Pasadena, CA.
- SMAP Level 2_SM_P_E Product Specification Document. SMAP Project, JPL D-56291, Jet Propulsion Laboratory, Pasadena, CA.
- SMAP Level 3_SM_P_E Product Specification Document. SMAP Project, JPL D-56292, Jet Propulsion Laboratory, Pasadena, CA.
- SMAP Level 3 Freeze-Thaw Passive Product Specification Document (L3_FT_P).
 SMAP Project, JPL D-56293, Jet Propulsion Laboratory, Pasadena, CA.
- SMAP Level 3 Enhanced Freeze-Thaw Passive Product Specification Document (L3_FT_P_E). SMAP Project, JPL D-56294, Jet Propulsion Laboratory, Pasadena, CA.

5.6 Others

- Interface Control Document Between the Soil Moisture Active Passive (SMAP) Science Data System (SDS) and the Alaska Satellite Facility (ASF) and National Snow and Ice Data Center (NSIDC) Distributed Active Archive Centers (DAACs), Goddard Space Flight Center.
- SMAP Pointing, Positioning, Phasing and Coordinate Systems, Volume 0: Definitions and Principle Coordinate Systems. SMAP Project, JPL D-46018, Jet Propulsion Laboratory, Pasadena, CA.
- ISO 19115:2003(E) International Standard Geographic Information Metadata, May 1, 2003.
- ISO 19115-2:2009 International Standard Geographic Information Part 2:Extensions for imagery and gridded data, December 12, 2009.
- ISO 19139:2007 International Standard Geographic Information Metadata XML schema implementation, May 14 2009.
- Introduction to HDF5, The HDF Group. URL: http://www.hdfgroup.org/HDF5/doc/H5.intro.html
- HDF5: API Specification Reference Manual, The HDF Group. URL: http://www.hdfgroup.org/HDF5/doc/RM/RM_H5Front.html
- HDF5 User's Guide Release 1.8.9, The HDF Group. URL: http://hdfgroup.com/HDF5/doc/UG
- NetCDF Climate and Forecast (CF) Metadata Conventions, Version 1.6, December 5, 2011.
- EASE-Grid 2.0: Incremental but Significant Improvements for Earth-Gridded Data Sets, Brodzik, M.J., et. al., National Snow and Ice Data Center, Cooperative Institute of Environmental Sciences, University of Colorado, ISPRS International Journal of Geo-Information, ISSN 2220-9964, DOI: 10.3390/igji1010032.

6 APPENDIX A: ACRONYMS AND ABBREVIATIONS

This is the standard Soil Moisture Active Passive (SMAP) Science Data System (SDS) list of acronyms and abbreviations. Not all of these acronyms and abbreviations appear in every SMAP SDS document.

ADT Algorithm Development Team

AMSR Advanced Microwave Scanning Radiometer
ANSI American National Standards Institute

APF Algorithm Parameter File
ARS Agricultural Research Service
ASF Alaska Satellite Facility

ATBD Algorithm Theoretical Basis Document
ATLO Assembly Test Launch and Operations
BFPQ Block Floating Point Quantization

BIC Beam Index Crossing

CARA Criticality and Risk Assessment

CBE Current Best Estimate

CCB Configuration Control Board

CCSDS Consultative Committee on Space Data Systems

CDR Critical Design Review

CEOS Committee on Earth Observing Systems
CF Climate and Forecast (metadata convention)

CM Configuration Management

CM Center of Mass

CONUS Continental United States
COTS Commercial Off the Shelf

CR Change Request

DAAC Distributed Active Archive Center

DB Database

DBA Database Administrator

dB Decibels deg Degrees

deg/sec Degrees per second deg C Degrees Celsius

DEM Digital Elevation Model
DFM Design File Memorandum
DIU Digital Interface Unit

DN Data Number

DOORS Dynamic Object Oriented Requirements

DQC
Data Quality Control
DSK
Digital Skin Kernel
DVD
Digital Versatile Disc
EASE
Equal Area Scalable Earth

ECMWF European Centre for Medium Range Weather Forecasts

ECHO EOS Clearing House

ECI Earth Centered Inertial Coordinate System
ECR Earth Centered Rotating Coordinate System

ECR Engineering Change Request ECS EOSDIS Core System

EDOS EOS Data Operations System

EM Engineering Model
EOS Earth Observing System

EOSDIS Earth Observing System Data and Information System

EPO Education and Public Outreach

ESDIS Earth Science Data and Information System Project

ESDT Earth Science Data Type

ESSP Earth Science System Pathfinder

ET Ephemeris Time
EU Engineering Units
FOV Field of View

FRB Functional Requirements Baseline

FS Flight System
FSW Flight Software
F/T Freeze/Thaw

FTP File Transfer Protocol

Gbyte Gigabyte

GDS Ground Data System
GHA Greenwich Hour Angle

GHz Gigahertz

GLOSIM Global Simulation

GMAO Government Modeling and Assimilation Office

GMT Greenwich Mean Time GN Ground Network

GPMC Governing Program Management Council

GPP Gross Primary Production
GPS Global Positioning System
GSE Ground Support Equipment
GSFC Goddard Space Flight Center
HDF Hierarchical Data Format
HK Housekeeping (telemetry)

Hz Hertz

HSD Health and Status Data

ICE Integrated Control Electronics

ICESat Ice, Cloud and Land Elevation Satellite

IDL Interactive Data Language I&T Integration and Test

ICD Interface Control Document

IEEE Institute of Electrical and Electronics Engineers

IFOV Instantaneous Field of View

I/O Input/Output

IOC In-Orbit Checkout IRU Inertial Reference Unit

ISO International Organization for Standardization
IV&V Independent Verification and Validation
ITAR International Traffic in Arms Regulations

I&T Integration and Test
JPL Jet Propulsion Laboratory

kHz Kilohertz km Kilometers

LAN Local Area Network
LBT Loopback Trap
LEO Low Earth Orbit

LEOP Launch and Early Operations

LOE Level Of Effort
LOM Life Of Mission
LOS Loss of Signal
LSK Leap Seconds Kernel

LZPF Level Zero Processing Facility

m Meters MHz Megahertz

MIT Massachusetts Institute of Technology

MMR Monthly Management Review MOA Memorandum of Agreement MOC Mission Operations Center

MODIS Moderate Resolution Imaging Spectroradiometer

MOS Mission Operations System

m/s Meters per second ms Milliseconds MS Mission System

NAIF Navigation and Ancillary Information Facility
NASA National Aeronautics and Space Administration
NCEP National Centers for Environmental Protection

NCP North Celestial Pole

NCSA National Center for Supercomputing Applications

NEDT Noise Equivalent Diode Temperature

NEE Net Ecosystem Exchange NEN Near Earth Network

netCDF Network Common Data Form NFS Network File System/Server

NISN NASA Integrated Services Network

NRT Near Real Time

NOAA National Oceanic and Atmospheric Administration

NSIDC National Snow and Ice Data Center

NVM Non-Volatile Memory

NWP Numerical Weather Prediction

 $N\A$ Not applicable

OCO Orbiting Carbon Observatory

ORBNUM Orbit Number File

OODT Object Oriented Data Technology
ORR Operational Readiness Review
ORT Operational Readiness Test

OSSE Observing System Simulation Experiment

OSTC One Second Time Command

PALS Passive and Active L-Band System

PALSAR Phased Array L-Band Synthetic Aperture Radar

PcK Planetary Constants Kernel PDR Preliminary Design Review

PPPCS Pointing, Position, Phasing and Coordinate System

PR Problem Report

PRF Pulse Repetition Frequency
PRI Pulse Repetition Interval

PROM Programmable Read Only Memory PSD Product Specification Document

QA Quality Assurance

rad Radians

RAM Random Access Memory RBA Reflector Boom Assembly

RBD Rate Buffered Data RBE Radiometer Back End

RDD Release Description Document RDE Radiometer Digital Electronics

RF Radio Frequency
RFA Request For Action
RFE Radiometer Front End

RFI Radio Frequency Interference

RMS Root mean square
RSS Root sum square
ROM Read Only Memory
RPM revolutions per minute
RVI Radar Vegetation Index
SA System Administrator
SAR Synthetic Aperture Radar

S/C Spacecraft

SCE Spin Control Electronics

SCLK Spacecraft Clock

SDP Software Development Plan

SDS Science Data System
SDT Science Definition Team
SI International System

SITP System Integration and Test Plan SMAP Soil Moisture Active Passive SMEX Soil Moisture Experiment SMOS Soil Moisture and Ocean Salinity Mission

SMP Software Management Plan

SNR Signal to noise ratio SOC Soil Organic Carbon

SOM Software Operators Manual SQA Software Quality Assurance

SPDM Science Process and Data Management

SPG Standards Process Group

SPK Spacecraft Kernel

SQASoftware Quality AssuranceSPSScience Production SoftwareSRFScience Orbit Reference FrameSRRSystem Requirements ReviewSRTMShuttle Radar Topography MissionSSM/ISpecial Sensor Microwave/Imager

STP Software Test Plan

sec Seconds

TAI International Atomic Time
TB Brightness Temperature

TBC To Be Confirmed
TBD To Be Determined
TBR To Be Resolved

TCP/IP Transmission Control Protocol/Internet Protocol

TEC Total Electron Content

TM Trademark
TOA Time of Arrival
TPS Third Party Software

UML Unified Modeling Language U-MT University of Montana

USDA United States Department of Agriculture

UTC Coordinated Universal Time V&V Verification and Validation VWC Vegetation Water Content