# Soil Moisture Active Passive (SMAP) Mission

# **Enhanced Level 2 Passive Soil Moisture Product Specification Document**

**Prime Mission Release** 

**Steven Chan** 

Nov 13, 2018

JPL D-56291

National Aeronautics and Space Administration



Jet Propulsion Laboratory 4800 Oak Grove Drive Pasadena, California 91109-8099 California Institute of Technology

Copyright 2018 California Institute of Technology. U.S. Government sponsorship acknowledged. The research was carried out at the Jet Propulsion Laboratory, California Institute of Technology, under a contract with the National Aeronautics and Space Administration.

# Soil Moisture Active Passive (SMAP) Enhanced Level 2 Passive Soil Moisture Data Product Specification Document

**Prime Mission Release** 

Prepared by:

Steven Chan SMAP Algorithm Development Team

Approved by:

R. Scott Dunbar SMAP Algorithm Development Lead

Maher Hanna SMAP SDS Project Element Manager

Simon Yueh SMAP Project Scientist Date

Date

Date

Date

# DOCUMENT CHANGE LOG

REVISION	DATE	SECTIONS CHANGED	REASON FOR CHANGE (ECR #)
-	Nov 5, 2016		Initial Release
	Apr 30, 2018	4.6.3, 4.6.[19-22]	Prime Mission Release
	Nov 13, 2018	4.6.27	Synchronized code and PSD text

## TABLE OF CONTENTS

1	INTR	ODUCTION	6
	1.1 II	DENTIFICATION	6
		COPE	
	1.3 T	THE SMAP MISSION	6
		DATA PRODUCTS	
	1.5 L	2_SM_P_E OVERVIEW	10
2	DATA	A PRODUCT ORGANIZATION	11
	2.1 F	ILE FORMAT	11
	2.2 H	IDF5 NOTATION	11
	2.2.1	HDF5 File	11
	2.2.2	HDF5 Group	11
	2.2.3	HDF5 Dataset	12
	2.2.4	HDF5 Datatype	12
	2.2.5	HDF5 Dataspace	13
	2.2.6	HDF5 Attribute	13
	2.3 S	MAP FILE ORGANIZATION	13
	2.3.1	Structure	13
	2.3.2	Data	13
	2.3.3	Element Types	14
	2.3.4	File Level Metadata	15
	2.3.5	Local Metadata	15
	2.4 D	DATA DEFINITION STANDARDS	16
	2.4.1	Array Representation	17
	2.5 F	ILL/GAP VALUES	18
	2.6 F	LEXIBLE DATA DESIGN	20
3	EASE	2.0 GRID	21
4		DUCT DEFINITION	
-		OVERVIEW	
		RODUCT NAMES	
		OLUME	
		2 SM P E PRODUCT METADATA	
		Data Structure	
		ARAMETER DEFINITIONS	
	4.6.1	EASE row index	
		EASE_col_index	
	4.6.3	grid surface status	
	4.6.4	latitude	
	4.6.5	longitude	
	4.6.6	tb time seconds	
	4.6.7	tb_time_utc	
	4.6.8	latitude_centroid	

4.6.9	longitude centroid	.39
4.6.1	0 boresight incidence	.39
4.6.1	1 tb_h_corrected	.40
4.6.1	2 tb_v_corrected	.40
4.6.1	3 tb_3_corrected	.40
4.6.1	4 tb_4_corrected	.41
4.6.1	5 tb_qual_flag_h	.41
4.6.1	6 tb_qual_flag_v	.42
4.6.1	7 tb_qual_flag_3	.43
4.6.1	8 tb_qual_flag_4	.44
4.6.1		
4.6.2		
4.6.2		.46
4.6.2		
4.6.2		
4.6.2		
4.6.2		
4.6.2		
4.6.2		
4.6.2	0	
4.6.2		
4.6.3		
4.6.3		
4.6.3		
4.6.3		
4.6.3	4 roughness_coefficient	.52
REF	ERENCES	.53
5.1	REQUIREMENTS	.53
5.2	PLANS	.53
5.3	ALGORITHM THEORETICAL BASIS DOCUMENTS	.53
5.4	PRODUCT SPECIFICATION DOCUMENTS	.54
5.5	ENHANCED PRODUCTS (DECEMBER 2016)	.54
5.6	OTHERS	.55
APP	ENDIX A: ACRONYMS AND ABBREVIATIONS	.56

5

6

# **1 INTRODUCTION**

# 1.1 Identification

This is the Product Specification Document (PSD) for the SMAP Enhanced Level 2 Passive Soil Moisture Data Product for the Science Data System (SDS) of the Soil Moisture Active Passive (SMAP) project. The product provides gridded data of 6:00 am (descending) and 6:00 pm (ascending) SMAP radiometer-based soil moisture retrieval, ancillary data, and quality-assessment flags on a 9-km Earth-fixed grid. Only cells that are covered by the actual swath are written into the product.

# 1.2 Scope

This document describes the file format and data contents of the SMAP Enhanced Level 2 Passive Soil Moisture Data Product (hereafter referred to as 'L2\_SM\_P\_E' for brevity) for external software interfaces. The SMAP Science Data Management and Archive Plan Document provides a more comprehensive explanation of this product within the context of the SMAP instrument, algorithms, and software.

# 1.3 The SMAP Mission

The SMAP mission is a unique mission that combines passive (radiometer) and active (radar) observations to provide global mapping of soil moisture and freeze/thaw state with unprecedented accuracy, resolution, and coverage. The resulting space-based hydrosphere state measurements will improve:

- Understanding of the processes that link the terrestrial water, energy and carbon cycles
- Estimate of global water and energy fluxes at the land surface
- Measurement of net carbon flux in boreal landscapes
- Weather and climate forecast skill
- Flood prediction and drought monitoring capabilities

Table 1 is a summary of the SMAP instrument functional requirements derived from its science measurement needs. The goal is to combine the various positive attributes of the radar and radiometer observations, including spatial resolution, sensitivity to soil moisture, surface roughness, and vegetation, to estimate soil moisture at a resolution of 10 km and freeze-thaw state at a resolution of 1-3 km.

Scientific Measurement Requirements	Instrument Functional Requirements
Soil Moisture:	L-Band Radiometer (1.41 GHz):
$\sim \pm 0.04 \text{ m}3/\text{m}3$ volumetric accuracy (1-sigma)	Polarization: V, H, T <sub>3</sub> , and T <sub>4</sub>
in the top 5 cm for vegetation water content $\leq$ 5	Resolution: 40 km
kg/m <sup>2</sup>	Radiometric Uncertainty*: 1.3 K
Hydrometeorology at ~10 km resolution	<b>L-Band Radar (1.26 and 1.29 GHz)</b> :
Hydroclimatology at ~40 km resolution	Polarization: VV, HH, HV (or VH)
	Resolution: 10 km
	Relative accuracy*: 0.5 dB (VV and
	HH)
	Constant incidence angle** between
	35° and 50°
<u>Freeze/Thaw State</u> :	L-Band Radar (1.26 GHz & 1.29
Capture freeze/thaw state transitions in	<u>GHz)</u> :
integrated vegetation-soil continuum with two-	Polarization: HH
day precision at the spatial scale of landscape	Resolution: 3 km
variability (~3 km)	Relative accuracy*: 0.7 dB (1 dB per
	channel if 2 channels are used)
	Constant incidence angle** between
	35° and 50°
Sample diurnal cycle at consistent time of day	Swath Width: ~1000 km
(6 am/6 pm Equator crossing);	Minimize Faraday rotation
Global, ~3 day (or better) revisit;	(degradation factor at L-band)
Boreal, ~2 day (or better) revisit	
Observation over minimum of three annual	Baseline three-year mission life
cycles	
* Includes precision and calibration stability	
** Defined without regard to local topographic v	variation

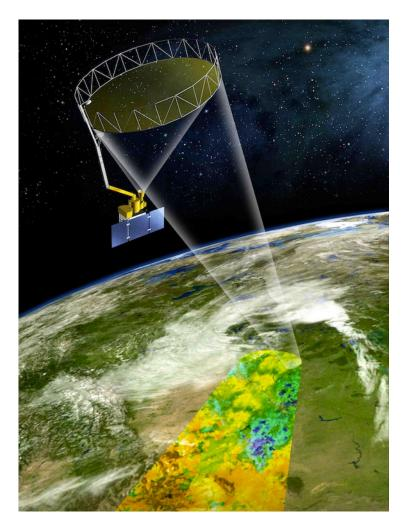
#### Table 1: SMAP Mission Requirements

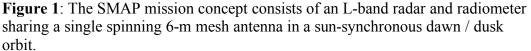
The SMAP instrument incorporates an L-band radar and an L-band radiometer that share a single feedhorn and parabolic mesh reflector. As shown in Figure 1, the reflector is offset from nadir and rotates about the nadir axis at 14.6 rpm (nominal), providing a conically scanning antenna beam with a surface incidence angle of approximately 40°. The provision of constant incidence angle across the swath simplifies data processing and enables accurate repeat-pass estimates of soil moisture and freeze/thaw change. The reflector has a diameter of 6 m, providing a radiometer 3 dB antenna footprint of 40 km (root-ellipsoidal-area). The real-aperture radar footprint is 30 km, defined by the two-way antenna beamwidth. The real-aperture radar and radiometer data will be collected globally during both ascending and descending passes.

To obtain the desired high spatial resolution, the radar employs range and Doppler discrimination. The radar data can be processed to yield resolution enhancement to 1-3 km spatial resolution over the outer 70% of the 1000-km swath. Data volume constraints prohibit

the downlinking of the entire radar data acquisition. Radar measurements that enable highresolution processing will be collected during the morning overpass over all land regions as well as over surrounding coastal oceans. During the evening overpass, data north of 45° N will be collected and processed to support robust detection of landscape freeze/thaw transitions. The SMAP baseline orbit parameters are:

- Orbit altitude: 685 km (2-3 day average revisit globally and 8-day exact repeat)
- Inclination: 98 degrees, sun-synchronous
- Local time of ascending node: 6 pm (6 am descending local overpass time)





The SMAP radiometer measures the four Stokes parameters,  $T_H$ ,  $T_V$ ,  $T_3$ , and  $T_4$  at 1.41 GHz. The  $T_H$  and  $T_V$  channels are the pure horizontally and vertically polarized brightness temperatures. The cross-polarized T<sub>3</sub>-channel measurement can be used to correct for possible

Faraday rotation caused by the ionosphere. Mission planners expect that the selection of the 6 am sun-synchronous SMAP orbit should minimize the effect of Faraday rotation.

Anthropogenic Radio Frequency Interference (RFI), principally from ground-based surveillance radars, can contaminate both radar and radiometer measurements at L-band. Early measurements and results from ESA's Soil Moisture and Ocean Salinity (SMOS) mission indicate that in some regions RFI is present and detectable. The SMAP radar and radiometer electronics and algorithms include design features to mitigate the effects of RFI. The SMAP radar utilizes selective filters and an adjustable carrier frequency to tune to predetermined RFI-free portions of the spectrum while on orbit. The SMAP radiometer will implement a combination of time and frequency diversity, kurtosis detection, and use of T<sub>4</sub> thresholds to detect and where possible mitigate RFI.

On July 7, 2015 the SMAP stopped operating, leaving the SMAP radiometer as the only operating instrument on the spacecraft. The following sections have been revised accordingly from the original PSD to acknowledge the current status of the SMAP observatory.

#### 1.4 Data Products

The SMAP products represent four levels of data processing. Level 1 products contain instrument related data. Level 1 products appear in granules that are based on half orbits of the SMAP satellite. The Northernmost and Southernmost orbit locations demarcate half orbit boundaries. Level 2 products contain output from geophysical retrievals that are based on instrument data. Level 2 products also appear in half orbit granules. Level 3 products contain global output of the Level 2 geophysical retrievals for an entire day. Level 4 products contain output from geophysical models that employ SMAP data.

Table 2 lists the official SMAP data products. The table specifies two sets of short names. The SMAP Mission product short names were adopted by the SMAP mission to identify products. Users will find those short names in SMAP mission documentation, SMAP product file names and in the product metadata. The Data Centers will use ECS short names to categorize data products in their local databases. ECS short names will also appear in SMAP product metadata.

Product	Description	Gridding (Resolution)	Latency	
L1A_Radiometer	Radiometer Data in Time-Order	-	12 hrs	
L1A_Radar	Radar Data in Time-Order	-	12 hrs	
L1B_TB	Radiometer T <sub>B</sub> in Time-Order	(36 x 47 km)	12 hrs	
L1B_TB_E	Radiometer <i>T<sub>B</sub></i> Interpolated on EASE Grid 2.0	9 km	12 hrs	In atmospheric Data
L1B S0 LoRes	Low Resolution Radar $\sigma_0$ in Time-Order	(5 x 30 km)	12 hrs	Instrument Data
L1C_S0_HiRes	High Resolution Radar $\sigma_0$ in Half-Orbits	1 km (1 – 3 km)	12 hrs	
L1C_TB	Radiometer T <sub>B</sub> in Half-Orbits	36 km	12 hrs	
L1C_TB_E	Radiometer T <sub>B</sub> in Half-Orbits, Enhanced	9 km	12 hrs	
L2_SM_A	Soil Moisture (Radar)	3 km	24 hrs	
L2_SM_P	Soil Moisture (Radiometer)	36 km	24 hrs	
L2_SM_P_E	Soil Moisture (Radiometer, Enhanced)	9 km	24 hrs	Science Data (Half-Orbit)
L2 SM AP	Soil Moisture (Radar + Radiometer)	9 km	24 hrs	
L2_SM_SP	Soil Moisture (Sentinel Radar + Radiometer)	3 km	Best effort	
L3_FT_A	Freeze/Thaw State (Radar)	3 km	50 hrs	
L3_FT_P	Freeze/Thaw State (Radiometer)	36 km	50 hrs	
L3_FT_P_E	Freeze/Thaw State (Radiometer, Enhanced)	9 km	50 hrs	
L3_SM_A	Soil Moisture (Radar)	3 km	50 hrs	Science Data (Daily Composite)
L3_SM_P	Soil Moisture (Radiometer)	36 km	50 hrs	(Daily Composite)
L3 SM P E	Soil Moisture (Radiometer, Enhanced)	9 km	50 hrs	
L3_SM_AP	Soil Moisture (Radar + Radiometer)	9 km	50 hrs	
L4_SM	Soil Moisture (Surface and Root Zone)	9 km	7 days	Science
L4_C	Carbon Net Ecosystem Exchange (NEE)	9 km	14 days	Value-Added

#### Table 2: Standard and Enhanced SMAP data products

# 1.5 L2\_SM\_P\_E Overview

The enhanced SMAP L2\_SM\_P\_E product is derived from the enhanced SMAP L1C\_TB\_E product, which represents interpolated data of the standard SMAP L1B\_TB product on a set of 9-km grids. To generate the enhanced L2\_SM\_P\_E product the processing software first ingests half-orbit granules (6:00 am and 6:00 pm) of the enhanced L1C\_TB\_E data. The ingested data are then inspected for retrievability criteria according to input data quality, ancillary data availability, and land cover conditions. When retrievability criteria are met, the software invokes retrieval algorithms to retrieve soil moisture. Only cells that are covered by the actual swath are written in the product.

The enhanced SMAP L2\_SM\_P\_E product contain gridded data of SMAP radiometer-based soil moisture retrieval, ancillary data, and quality-assessment flags on the global 9-km Equal-Area Scalable Earth (EASE 2.0) Grid designed by the National Snow and Ice Data Center (NSIDC).

# **2 DATA PRODUCT ORGANIZATION**

## 2.1 File Format

All SMAP standard products are in the Hierarchical Data Format version 5 (HDF5). The HDF5 is a general-purpose file format and programming library for storing scientific data. The National Center for Supercomputing Applications (NCSA) at the University of Illinois developed HDF to help scientists share data more easily. Use of the HDF library enables users to read HDF files regardless of the underlying computing environments. HDF files are equally accessible in Fortran, C/C++, and other high-level computation packages such as IDL or MATLAB.

The HDF Group, a spin-off organization of the NCSA, is responsible for development and maintenance of HDF. Users should reference The HDF Group website at <u>http://www.hdfgroup.org</u> to download HDF software and documentation.

# 2.2 HDF5 Notation

HDF5 represents a significant departure from the conventions of previous versions of HDF. The changes that appear in HDF5 provide flexibility to overcome many of the limitations of previous releases. The basic building blocks have been largely redefined, and are more powerful but less numerous. The key concepts of the HDF5 Abstract Data Model are Files, Groups, Datasets, Datatypes, Attributes and Property Lists. The following sections provide a brief description of each of these key HDF5 concepts.

#### 2.2.1 HDF5 File

A File is the abstract representation of a physical data file. Files are containers for HDF5 Objects. These Objects include Groups, Datasets, and Datatypes.

#### 2.2.2 HDF5 Group

Groups provide a means to organize the HDF5 Objects in HDF5 Files. Groups are containers for other Objects, including Datasets, named Datatypes and other Groups. In that sense, groups are analogous to directories that are used to categorize and classify files in standard operating systems.

The notation for files is identical to the notation used for Unix directories. The root Group is "/". A Group contained in root might be called "/myGroup." Like Unix directories, Objects appear in Groups through "links". Thus, the same Object can simultaneously be in multiple Groups.

#### 2.2.3 HDF5 Dataset

The Dataset is the HDF5 component that stores user data. Each Dataset associates with a Dataspace that describes the data dimensions, as well as a Datatype that describes the basic unit of storage element. A Dataset can also have Attributes.

#### 2.2.4 HDF5 Datatype

A Datatype describes a unit of data storage for Datasets and Attributes. Datatypes are subdivided into Atomic and Composite Types.

Atomic Datatypes are analogous to simple basic types in most programming languages. HDF5 Atomic Datatypes include Time, Bitfield, String, Reference, Opaque, Integer, and Float. Each atomic type has a specific set of properties. Examples of the properties associated with Atomic Datatypes are:

- Integers are assigned size, precision, offset, pad byte order, and are designated as signed or unsigned.
- Strings can be fixed or variable length, and may or may not be null-terminated.
- References are constructs within HDF5 Files that point to other HDF5 Objects in the same file.

HDF5 provides a large set of predefined Atomic Datatypes. Table 3 lists the Atomic Datatypes that are used in SMAP data products.

HDF5 Atomic Datatypes	Description
H5T STD U8LE	unsigned, 8-bit, little-endian integer
H5T_STD_U16LE	unsigned, 16-bit, little-endian integer
H5T_STD_U32LE	unsigned, 32-bit, little-endian integer
H5T_STD_U64LE	unsigned, 64-bit, little-endian integer
H5T_STD_I8LE	signed, 8-bit, little-endian integer
H5T_STD_I16LE	signed, 16-bit, little-endian integer
H5T_STD_I32LE	signed, 32-bit, little-endian integer
H5T_STD_I64LE	Signed, 64-bit, little-endian integer
H5T_IEEE_F32LE	32-bit, little-endian, IEEE floating point
H5T_IEEE_F64LE	64-bit, little-endian, IEEE floating point
H5T_C_S1	character string made up of one or more bytes

#### **Table 3**: HDF5 Atomic Datatypes

Composite Datatypes incorporate sets of Atomic datatypes. Composite Datatypes include Array, Enumeration, Variable Length and Compound.

• The Array Datatype defines a multi-dimensional array that can be accessed atomically.

- Variable Length presents a 1-D array element of variable length. Variable Length Datatypes are useful as building blocks of ragged arrays.
- Compound Datatypes are composed of named fields, each of which may be dissimilar Datatypes. Compound Datatypes are conceptually equivalent to structures in the C programming language.

Named Datatypes are explicitly stored as Objects within an HDF5 File. Named Datatypes provide a means to share Datatypes among Objects. Datatypes that are not explicitly stored as Named Datatypes are stored implicitly. They are stored separately for each Dataset or Attribute they describe. None of the SMAP data products employ Enumeration or Compound data types.

#### 2.2.5 HDF5 Dataspace

A Dataspace describes the rank and dimension of a Dataset or Attribute. For example, a "Scalar" Dataspace has a rank of 1 and a dimension of 1. Thus, all subsequent references to "Scalar" Dataspace in this document imply a single dimensional array with a single element.

Dataspaces provide considerable flexibility to HDF5 products. They incorporate the means to subset associated Datasets along any or all of their dimensions. When associated with specific properties, Dataspaces also provide the means for Datasets to expand as the application requires.

#### 2.2.6 HDF5 Attribute

An Attribute is a small aggregate of data that describes Groups or Datasets. Like Datasets, Attributes are also associated with a particular Dataspace and Datatype. Attributes cannot be subsetted or extended. Attributes themselves cannot have Attributes.

#### 2.3 SMAP File Organization

#### 2.3.1 Structure

SMAP data products follow a common convention for all HDF5 Files. Use of this convention provides uniformity of data access and interpretation.

The SMAP Project uses HDF5 Groups to provide an additional level of data organization. All metadata that pertain to the complete data granule are members of the "/Metadata" Group. All other data are organized within Groups that are designed specifically to handle the structure and content of each particular data product.

#### 2.3.2 **Data**

All data in HDF5 files are stored in individual Datasets. All of the Datasets in an SMAP product are assigned to an HDF5 Group. A standard field name is associated with each Dataset. The field name is a unique string identifier. The field name corresponds to the name of the data

element the Dataset stores. This document lists these names with the description of each data element that they identify.

Each Dataset is associated with an HDF5 Dataspace and an HDF5 Datatype. They provide a minimally sufficient set of parameters for reading the data using standard HDF5 tools.

#### 2.3.3 Element Types

SMAP HDF5 employs the Data Attribute "Type" to classify every data field as a specific data type. The "Type" is an embellishment upon the standard HDF5 Datatypes that is designed specifically to configure SMAP data products.

Table 4 lists all of the "Type" strings that appear in the SMAP data products. The table maps each SMAP "Type" to a specific HDF5 Datatype in both the HDF5 file and in the data buffer. The table also specifies the common conceptual data type that corresponds to the "Type" in SMAP executable code.

Туре	HDF5 Datatype (File)	HDF5 Datatype (Buffer)	Conceptual Type
Unsigned8	H5T_STD_U8LE	H5T_NATIVE_UCHAR	unsigned integer
Unsigned16	H5T_STD_U16LE	H5T_NATIVE_USHORT	unsigned integer
Unsigned24	H5T_STD_U16LE, with precision set to 24 bits, and size set to 3 bytes.	H5T_NATIVE_INT	unsigned integer
Unsigned32	H5T_STD_U32LE	H5T_NATIVE_UINT	unsigned integer
Unsigned64	H5T_STD_U64LE	H5T_NATIVE_ULLONG	unsigned integer
Signed8	H5T_STD_I8LE	H5T_NATIVE_SCHAR	signed integer
Signed16	H5T_STD_I16LE	H5T_NATIVE_SHORT	signed integer
Signed32	H5T_STD_I32LE	H5T_NATIVE_INT	signed integer
Signed64	H5T_STD_I64LE	H5T_NATIVE_LLONG	signed integer
Float32	H5T_IEEE_F32LE	H5T_NATIVE_FLOAT	floating point
Float64	H5T_IEEE_F64LE	H5T_NATIVE_DOUBLE	floating point
FixLenStr	H5T_C_S1	H5T_NATIVE_CHAR	character string
VarLenStr	H5T_C_S1, where the length is set to H5T_VARIABLE	H5T_NATIVE_CHAR	character string

#### **Table 4**: Element Type Definitions

SMAP HDF5 files employ two different types of string representation. "VarLenStr" are strings of variable length. "VarLenStr" provides greater flexibility to represent character strings. In an effort to make SMAP HDF5 more friendly to users who wish to use netCDF software, SMAP products restrict the use of "VarLenStr". "FixLenStr" are strings with a prescribed fixed-length. "FixLenStr" are useful for fixed length strings that are stored in large multi-dimension array. UTC time stamps are an excellent example of the type of data that store well in a "FixLenStr".

#### 2.3.4 File Level Metadata

All metadata that describe the full content of each granule of the SMAP data product are stored within the explicitly named "/Metadata" Group. SMAP metadata are handled using exactly the same procedures as those that are used to handle SMAP data. The contents of each Attribute that stores metadata conform to one of the SMAP Types. Like data, each metadata element is also assigned a shape. Most metadata elements are stored as scalars. A few metadata elements are stored as arrays.

SMAP data products represent file level metadata in two forms. One form appears in one or more Attributes within the Metadata Group. Combined, those Attributes contain a complete representation of the product metadata. The content conforms to the ISO 19115-2 models in ISO 19139 compliant XML.

The second form of the metadata appears in a set of HDF5 Groups under the "/Metadata" Group. Each of these HDF5 Groups represents one of the major classes in the ISO 19115-2 model. These HDF5 Groups contain a set of HDF5 Attributes. Each HDF5 Attributes represents a specific ISO attribute of the associated ISO class. Although this representation inherits design from the ISO model, it does not completely conform to the model. In many cases, the names of the HDF5 Attributes match those used in the ISO model. In some situations, names were changed to provide greater clarity to SMAP users who are not familiar with the ISO model. Furthermore, to ease metadata searches, the structure of Groups within Groups was limited to four levels.

#### 2.3.5 Local Metadata

SMAP standards incorporate additional metadata that describe each HDF5 Dataset within the HDF5 file. Each of these metadata elements appear in an HDF5 Attribute that is directly associated with the HDF5 Dataset. Wherever possible, these HDF5 Attributes employ names that conform to the Climate and Forecast (CF) conventions. Table 5 lists the CF names for the HDF5 Attributes that SMAP products typically employ.

CF Compliant Attribute Name	Description	Required?
units	Units of measure. Appendix E lists applicable units for various data elements in this product.	Yes

CF Compliant Attribute Name	Description	Required?
valid_max	The largest valid value for any element in the Dataset. The data type in valid_max matches the type of the associated Dataset. Thus, if the associated Dataset stores float32 values, the corresponding valid_max will also be float32.	No
valid_min	The smallest valid value for any element in the Dataset. The data type in valid_min matches the type of the associated Dataset. Thus, if the associated Dataset stores float32 values, the corresponding valid_min will also be float32.	No
_FillValue	Specification of the value that will appear in the Dataset when an element is missing or undefined. The data type of _FillValue matches the type of the associated Dataset. Thus, if the associated Dataset stores float32 values, the corresponding _FillValue will also be float32.	Yes for all numeric data types
long_name	A descriptive name that clearly describes the content of the associated Dataset.	Yes
coordinates	Identifies auxiliary coordinate variables in the data product.	No
flag_values	Provides a list of flag values that appear in bit flag variables. Should be used in conjunction with local HDF5 attribute <i>flag_meanings</i> . Only appears with bit flag variables.	No
flag_masks	Provides a list of bit fields that express Boolean or enumerated flags. Only appears with bit flag variables or enumerated data types.	No
flag_meanings	Provides descriptive words or phrases for each potential bit flag value. Should be used in conjunction with local HDF5 attribute <i>flag_values</i> .	No

# 2.4 Data Definition Standards

Section 4.6 of this document specifies the characteristics and definitions of every data element stored in this SMAP data product. Table 6 defines each of the specific characteristics that are listed in that section of this document. Some of these characteristics correspond with the SMAP HDF5 Attributes that are associated with each Dataset. Data element characteristics that correspond to SMAP HDF5 Attributes bear the same name. The remaining characteristics are descriptive data that help users better understand the data product content.

In some situations, a standard characteristic may not apply to a data element. In those cases, the field contains the character string 'n/a'. Hexadecimal representation sometimes indicates data content more clearly. Numbers represented in hexadecimal begin with the character string '0x'.

Characteristic	Definition
Туре	The data representation of the element within the storage medium. The storage class specification must conform to a valid SMAP type. The first column in table 3 lists all of the valid values that correspond to this characteristic.
Shape	The name of the shape data element that specifies the rank and dimension of a particular data set.
Valid_min	The expected minimum value for a data element. In most instances, data element values never fall below this limit. However, some data elements, particularly when they do not reflect normal geophysical conditions, may contain values that fall below this limit.
Valid_max	The expected maximum value for a data element. In most instances, data element values never exceed this limit. However, some data elements, particularly when they do not reflect normal geophysical conditions, may contain values that exceed this limit.
Valid Values	Some data elements may store a restricted set of values. In those instances, this listing specifies the values that the data element may store.
Nominal Value	Some data elements have an expected value. In those instances, this listing provides that expected value. Nominal values are particularly common among a subset of the metadata elements.
String Length	This characteristic specifies the length of the data string that represents a single instance of the data element. This characteristic appears exclusively for data elements of FixLenStr type.
Units	Units of measure. Typical values include "deg", "degC", "Kelvins", "m/s", "m", "m**2", "s" and "counts". Appendix A and Appendix E include references to important data measurement unit symbols.

#### 2.4.1 Array Representation

This document employs array notation to demonstrate and clarify the correspondence among data elements in different product data elements. The array notation adopted in this document is similar to the standards of the Fortran programming language. Indices are one based. Thus, the first index in each dimension is one. This convention is unlike C or C++, where the initial index in each dimension is zero. In multidimensional arrays, the leftmost subscript index changes most rapidly. Thus, in this document, array elements ARRAY(15,1,5) and ARRAY(16,1,5) are stored contiguously.

HDF5 is designed to read data seamlessly regardless of the computer language used to write an application. Thus, elements that are contiguous using the dimension notation in this document will appear in contiguous locations in arrays for reading applications in any language with an HDF5 interface.

This document differentiates among array indices based on relative contiguity of storage of elements referenced with consecutive numbers in that index position. A faster or fastest moving index implies that the elements with consecutive numbers in that index position are stored in relative proximity in memory. A slower or slowest moving index implies that the elements referenced with consecutive indices are stored more remotely in memory. For instance, given array element ARRAY(15,1,5) in Fortran, the first index is the fastest moving index and the third index is the slowest moving index. On the other hand, given array element array[4][0][14] in C, the first index is the slowest moving index and the third index is the fastest moving index.

## 2.5 Fill/Gap Values

SMAP data products employ fill and gap values to indicate when no valid data appear in a particular data element. Fill values ensure that data elements retain the correct shape. Gap values locate portions of a data stream that do not appear in the output data file.

Fill values appear in the SMAP L2\_SM\_P\_E Product when the L2\_SM\_P\_E SPS can process some, but not all, of the input data for a particular swath grid cell. Fill data may appear in the product in any of the following circumstances:

- One of Science Production Software (SPS) executables that generate the SMAP L2\_SM\_P\_E Product is unable to calculate a particular science or engineering data value. The algorithm encounters an error. The error disables generation of valid output. The SPS reports a fill value instead.
- Some of the required science or engineering algorithmic input are missing. Data over the region that contributes to particular grid cell may appear in only some of the input data streams. Since data are valuable, the L2\_SM\_P\_E Product records any outcome that can be calculated with the available input. Missing data appear as fill values.
- Non-essential information is missing from the input data stream. The lack of nonessential information does not impair the algorithm from generating needed output. The missing data appear as fill values.
- Fill values appear in the input radiometer L1C\_TB\_E product.

SMAP data products employ a specific set of data values to connote that an element is fill. The selected values that represent fill are dependent on the data type. Table 7 lists the values that represent fill in SMAP products based on data type:

Туре	Value	Pattern
Float32, Float64	-9999.0	Large, negative number
Signed8, NormSigned8	-127	Type minimum + 1
Signed16, NormSigned16	-32767	Type minimum + 1
Signed24	-8388607	Type minimum + 1
Signed32	-2147483647	Type minimum + 1
Signed64	-9223372036854775807	Type minimum + 1
Unsigned8	254	Type maximum - 1
Unsigned16	65534	Type maximum - 1
Unsigned24	16777214	Type maximum - 1
Unsigned32	4294967294	Type maximum - 1
Unsigned64	18446744073709551614	Type maximum - 1
FixedLenString, VarLenString	NA	Not available

Table 7:	Fill V	alues in	SMAP	Data	Products
	1 111 V (	alues m	DIVIT II	Data	TTOuucis

No valid value in the L2\_SM\_P\_E product is equal to the values that represent fill. If any exceptions should exist in the future, the L2\_SM\_P\_E content will provide a means for users to discern between elements that contain fill and elements that contain genuine data values. This document will also contain a description of the method used to ascertain which elements are fill and which elements are genuine.

The L2\_SM\_P\_E product records gaps when entire frames within the time span of a particular data granule do not appear. Gaps can occur under one of two conditions:

- One or more complete frames of data are missing from all data streams.
- The subset of input data that is available for a particular frame is not sufficient to process any frame output.

The L1C\_TB\_E Product records gaps in the product level metadata. The following conditions will indicate that no gaps appear in the data product:

- Only one instance of the attributes *Extent/rangeBeginningDateTime* and *Extent/rangeEndingDateTime* will appear in the product metadata.
- The character string stored in metadata element *Extent/rangeBeginningDateTime* will match the character string stored in metadata element *OrbitMeasuredLocation/halfOrbitStartDateTime*.
- The character string stored in metadata element *Extent/rangeEndingDateTime* will match the character string stored in metadata element *OrbitMeasuredLocation/halfOrbitStopDateTime*.

One of two conditions will indicate that gaps appear in the data product:

• The time period covered between *Extent/rangeBeginningDateTime* and *Extent/RangeEndingDateTime* does not cover the entire half orbit as specified in *OrbitMeasuredLocation/halfOrbitStartDateTime* and *OrbitMeasuredLocation/halfOrbitStartDateTime*.

• More than one pair of *Extent/rangeBeginningDateTime* and *Extent/rangeEndingDateTime* appears in the data product. Time periods within the time span of the half orbit that do not fall within the sets of *Extent/rangeBeginningDateTime* and *Extent/rangeEndingDateTime* constitute data gaps.

#### 2.6 Flexible Data Design

HDF5 format gives the SMAP Level Products a high degree of flexibility. This flexibility in turn gives SMAP end product users the capability to write software that does not need to be modified to accommodate unforeseeable changes in the SMAP products. Since changes to the products are certain to take place over the life of the SMAP mission, users are encouraged to use software techniques that take advantage of some of the features in HDF5.

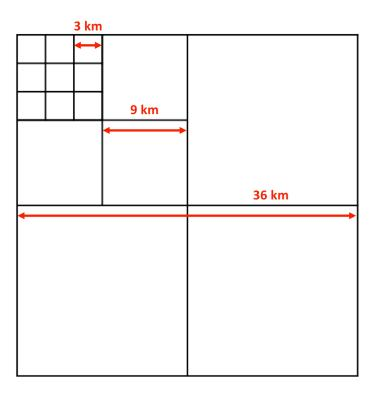
For example, users can write a product reader that selects only those product data elements they wish to read from an SMAP Level Product file. With the appropriate design, this software will not need to change, regardless of the number, the size, or the order of the current data product entries. Indeed, the only changes users need to implement would take place if they should choose to read a newly defined data element after a product upgrade.

For those users who wish to extract a specific subset of the data from an SMAP Product, the HDF5 routines H5Dopen and H5Dread (h5dopen\_f and h5dread\_f in FORTRAN) are very useful. H5Dopen requires two input parameters, the first is an HDF5 file/group identifier, the second is a character string that contains the name of a Dataset. H5Dopen returns the identifier for the specified Dataset in the product file. HDF5 routine H5Dread then uses the Dataset identifier to fetch the contents. H5Dread places the contents of the Dataset in a specified output variable.

Once the data element is located and read, users can generate standardized code that reads the metadata associated with each element. Users of the SMAP Level Products should employ the same methods to read metadata and standard data elements.

# 3 EASE 2.0 Grid

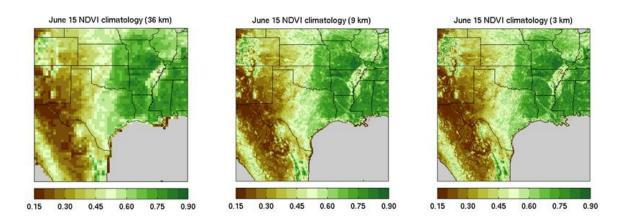
The data in the SMAP L2\_SM\_P\_E product are presented on a 9-km global projection. The projection is based on NSIDC EASE 2.0 Grid specifications for SMAP. The EASE 2.0 Grid has a flexible formulation. By adjusting one scaling parameter it is possible to generate a family of multi-resolution grids that "nest" within one another. The nesting can be made "perfect" in that smaller grid cells can be tessellated to form larger grid cells, as shown in Fig. 2.



**Figure 2**: Perfect nesting in EASE 2.0 Grid – smaller grid cells can be tessellated to form larger grid cells.

This feature of perfect nesting provides SMAP data products with a convenient common projection for both high-resolution radar observations (now unavailable) and low-resolution radiometer observations, as well as their derived geophysical products.

A nominal EASE 2.0 Grid dimension of 9 km has been selected for the enhanced L1C\_TB\_E and L2/3\_SM\_P\_E products. A comparison of EASE 2.0 Grid at these three grid resolutions is shown in Fig. 3.



**Figure 3**: Example of ancillary NDVI climatology data displayed on the SMAP 36-km, 9-km, and 3-km grids.

For brevity, the 9-km global EASE 2.0 Grid projection used by the enhanced L2/3\_SM\_P\_E is denoted as M09 thereafter in this document. An example of this projection is shown in Fig. 4. Each grid cell has a nominal area of about  $9 \times 9$  km<sup>2</sup>, regardless of longitudes and latitudes. Under this projection, all global data arrays have dimensions of 1624 rows and 3856 columns.

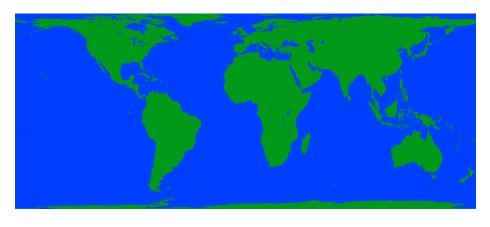


Figure 4: Global Cylindrical EASE 2.0 Grid projection (Figure credited to NSIDC)

# **4 PRODUCT DEFINITION**

# 4.1 Overview

The enhanced SMAP L2\_SM\_P\_E product is derived from the enhanced SMAP L1C\_TB\_E product, which represents interpolated data of the standard SMAP L1B\_TB product on a set of 9-km grids. To generate the enhanced L2\_SM\_P\_E product the processing software first ingests half-orbit granules (6:00 am and 6:00 pm) of the enhanced L1C\_TB\_E data. The ingested data are then inspected for retrievability criteria according to input data quality, ancillary data availability, and land cover conditions. When retrievability criteria are met, the software invokes retrieval algorithms to retrieve soil moisture. Only cells that are covered by the actual swath are written in the product.

The enhanced SMAP L2\_SM\_P\_E product contain gridded data of SMAP radiometer-based soil moisture retrieval, ancillary data, and quality-assessment flags on the global 9-km Equal-Area Scalable Earth (EASE 2.0) Grid designed by the National Snow and Ice Data Center (NSIDC).

## 4.2 Product Names

L2\_SM\_P\_E data product file names conform to the following convention:

**SMAP\_L2\_SM\_P\_E**[Orbit Number]\_[A|D]\_[First Date/Time Stamp]\_[Composite Release ID] [Product Counter].[extension]

*Example*: SMAP L2 SM P E 00934 D 20141225T074951 R00400 002.h5

Orbit Number	A five-digit sequential number of the orbit flown by the SMAP spacecraft when the data was acquired. Orbit 0 begins at launch.
Half Orbit Designator	'D' for 6:00 am descending pass; 'A' for 6:00 pm ascending pass
First Date/Time Stamp	Date/time stamp in Universal Coordinated Time (UTC) of the first data element that appears in the product. The stamp conforms to the YYYYMMDDThhmmss convention.
<i>Composite Release ID</i>	An ID that incorporates changes to any processing condition that might impact product results. The Composite Release ID contains three other shorter ID's: [R][Launch Indicator][Major ID][Minor ID]. The Launch Indicator distinguishes between pre-launch or pre- instrument commissioned data. ('0' for simulated or preliminary observations whereas '1' for observations at or after the time of instrument commissioning) A two-digit Major ID indicates major

	releases due to changes in algorithm or processing approach. A two-digit Minor ID indicates minor releases due to changes not considered by a change in Major ID.
Product Counter	A three-digit counter that tracks the number of times that a particular product type for a specific half orbit has been generated.
Extension	'.h5' for science product data and '.qa' for QA product data.

## 4.3 Volume

The following estimates represent the combined data volume of metadata and the actual science data of the product:

Daily volume: 613.25 MBytes

Yearly volume: 223.84 GBytes

## 4.4 L2\_SM\_P\_E Product Metadata

The metadata elements in the L2\_SM\_P\_E product appear in two forms. One form appears in one or more Attributes within the Metadata Group. Combined, those Attributes contain a complete representation of the product metadata. The content conforms to the ISO 19115-2 models in ISO 19139 compliant XML.

The second form of the metadata appears in a set of HDF5 groups under the Metadata Group. Each of these HDF5 Groups represents one of the major classes in the ISO structure. These groups contain a set of HDF5 attributes. Each HDF5 Attribute set represents a specific ISO attribute of the associated ISO class. Although this representation inherits design from the ISO model, it does not completely conform to the model. In many cases, the names of the HDF5 Attributes match those used in the ISO model. In some situations, names were changed to provide greater clarity to SMAP users who are not familiar with the ISO model. Furthermore, to ease metadata searches, the structure of Groups within Groups was limited to four levels.

Table 8 describes the subgroups of the Metadata group, and the attributes within each group. The first column of table 8 specifies a major class in the ISO 19115 metadata model. The second column provides the name of the HDF5 Group under "/Metadata" where attributes associated with the corresponding class will appear. The third column lists the names of the subgroups and attributes where specific metadata values appear. The fourth column provides valid values for each element. Constant values appear with no diacritical marks. Variable values are encapsulated by angle brackets. All of the metadata elements that appear in table 8 should also appear in every L2\_SM\_P\_E Product file.

# Table 8: Granule Level Metadata in the L2\_SM\_P\_E Product

Representative ISO Class	SMAP HDF5 Metadata Subgroup	SMAP HDF5 Subpath	SMAP HDF5 Attribute	Definition
		platform	antennaRotationRate	<the antenna="" in="" rate="" revolution<br="" rotation="">per minute (rpm)&gt;</the>
			description	The SMAP observatory houses an L-band radiometer that operates at 1.40 GHz and an L-band radar that operates at 1.26 GHz. The instruments share a rotating reflector antenna with a 6 meter aperture that scans over a 1000 km swath. The bus is a 3 axis stabilized spacecraft that provides momentum compensation for the rotating antenna.
			identifier	SMAP
MD_AcquisitionInformation	AcquisitionInformation	radar, radiometer	description	The SMAP radar instrument employs an L-band conically scanned system and SAR processing techniques to achieve moderate resolution (1 km) backscatter measurements over a very wide 1000 km swath.
			identifier	SMAP SAR
			type	L-band Synthetic Aperture Radar
		platformDocument, radarDocument, radiometerDocument	edition	<pre><the available="" document,="" edition="" general="" if="" of="" public.="" publication="" reference="" the="" to=""></the></pre>
			publicationDate	<the date="" of="" publication="" reference<br="" the="">document, if available to the general public.&gt;</the>
			title	<the of="" publication="" the="" the<br="" title="">reference document, if available to the general public.&gt;</the>
DQ_DataQuality	DataQuality	DomainConsistency	evaluationMethodType	<the data="" evaluation<br="" of="" quality="" type="">method. "directInternal" means the method of evaluating the quality of a dataset based</the>

			measureDescription	on inspection of items within the dataset, where all data required is internal to the dataset being evaluated.> <the description="" domain<br="" of="" the="">Consistency measurement.&gt;</the>
			nameOfMeasure	<the measurements="" name="" of="" the=""></the>
			unitOfMeasure	Percent
			value	<a 0="" 100="" and="" between="" measure=""></a>
			evaluationMethodType	<the data="" evaluation<br="" of="" quality="" type="">method. "directInternal" means the method of evaluating the quality of a dataset based on inspection of items within the dataset, where all data required is internal to the dataset being evaluated.&gt;</the>
		CompletenessOmission	measureDescription	<the completeness<br="" description="" of="" the="">Omission measurement.&gt;</the>
			nameOfMeasure	Percent of Missing Data
			unitOfMeasure	Percent
			value	<a 0="" 100="" and="" between="" measure=""></a>
			scope	<a data="" elements="" list="" of="" product,<br="" the="">that are used for DataQuality measurement&gt;</a>
			CompositeReleaseID	SMAP Composite Release ID associated with this data product>
			ECSVersionID	<identifier major="" specifies="" that="" version<br="">delivered to ECS (EOSDIS Core System). Value runs from 001 to 999&gt;</identifier>
			SMAPShortName	<the mission="" name<br="" product="" short="" smap="">of this data product.&gt;</the>
DS_Dataset/ MD_DataIdentification	DatasetIdentification		UUID	<a data="" each="" for="" granule.="" identifier="" unique="" universally=""></a>
			abstract	<a data="" description="" of="" product.="" short="" this=""></a>
			characterSet	utf8
			creationDate	<date created="" data="" file="" product="" this="" was="" when=""></date>
			credit	<identify authorship="" institutional="" of="" the="" the<br="">product generation software and the data system that automates its production.&gt;</identify>

		language         originatorOrganizationName         purpose         shortName         spatialRepresentationType         status         topicCategory         description	eng         Jet Propulsion Laboratory <the data="" description="" file.="" of="" product="" purpose="" the="" this=""> <the 8="" characters.="" data="" ecs="" in="" name="" of="" product="" short="" this="">         grid         onGoing         geoscientificInformation            <the and<="" description="" of="" spatial="" td="" the=""></the></the></the>
		purpose shortName spatialRepresentationType status topicCategory	<the description="" of="" purpose="" the="" this<br="">data product file.&gt; <the data="" ecs="" name="" of="" product<br="" short="" this="">in 8 characters.&gt; grid onGoing geoscientificInformation <the and<="" description="" of="" p="" spatial="" the=""></the></the></the>
		shortName spatialRepresentationType status topicCategory	data product file.> <the 8="" characters.="" data="" ecs="" in="" name="" of="" product="" short="" this="">         grid         onGoing         geoscientificInformation            <the and<="" description="" of="" spatial="" td="" the=""></the></the>
		spatialRepresentationType status topicCategory	in 8 characters.> grid onGoing geoscientificInformation <the and<="" description="" of="" spatial="" td="" the=""></the>
		status topicCategory	onGoing geoscientificInformation <the and<="" description="" of="" spatial="" td="" the=""></the>
		topicCategory	geoscientificInformation The description of the spatial and
			Control of the spatial and Control of the spa
		description	
		description	
			temporal extents of the data product.>
		eastBoundLongitude	<the boundary="" eastern="" most="" of="" spatial<br="" the="">extent the data product covers (Longitude measure between -180 degrees and 180 degrees)&gt;</the>
Extent		northBoundLatitude	<the boundary="" most="" northern="" of="" the<br="">spatial extent the data product covers (Latitude measure between -90 degrees and 90 degrees)&gt;</the>
		rangeBeginningDateTime	<character date<br="" indicates="" string="" that="" the="">and time of the initial data element in the product&gt;</character>
		rangeEndingDateTime	<character date<br="" indicates="" string="" that="" the="">and time of the final data element in the product.&gt;</character>
		southBoundLatitude	<the boundary="" most="" of="" southern="" the<br="">spatial extent the data product covers (Latitude measure between -90 degrees and 90 degrees)&gt;</the>
		westBoundLongitude	<the boundary="" most="" of="" spatial<br="" the="" western="">extent the data product covers (Longitude measure between -180 degrees and 180 degrees)&gt;</the>
		edition	<the definition="" document="" grid="" of="" the="" version=""></the>
GridSpatialRepresentation	GridDefinitionDocument	publicationDate	<the date="" definition="" document="" grid="" of="" publication="" the=""></the>
		title	<the definition="" document="" grid="" of="" the="" title=""></the>
	Representation	IRepresentation GridDefinitionDocument	IRepresentation GridDefinitionDocument IRepresentation GridDefinitionDocument IRepresentation

			description	<the definition<br="" description="" grid="" of="" the="">applied for the data product generation&gt;</the>
		GridDefinition	identifier	<the grid<br="" identifying="" name="" short="" the="">definition of this data product&gt;</the>
			cellGeometry	<indication area="" as="" data="" grid="" of="" or="" point=""></indication>
			controlPointAvailability	<indication control<br="" not="" of="" or="" whether="">points are available (0 implies not available and 1 implies available)&gt;</indication>
			dimensionSize	<the arrays="" dimension="" in<br="" of="" size="" the="">this specific projection are organized in this data product file&gt;</the>
			georeferencedParameters	<the conversion<br="" for="" parameters="" the="" used="">of the geographic location information to the map projection of interest&gt;</the>
			numberOfDimensions	<the arrays<br="" dimensions="" number="" of="" the="">in this specific projection are organized in this data product file&gt;</the>
			orientationParameterAvailability	<indication not="" of="" or="" orientation<br="" whether="">parameters are available (0 implies not available and 1 implies available)&gt;</indication>
			resolution	<the data="" each="" in="" kilometer="" point="" represents,="" resolution="" spatial=""></the>
			transformationParameterAvailability	<the indication="" of="" parameters<br="" the="" whether="">for transformation exists or not (0 implies not available and 1 implies available)&gt;</the>
		DEMSLP, LANDCOVER CLASS,	creationDate	<date ancillary="" corresponding="" created="" file="" input="" the="" was="" when=""></date>
		LANDCOVER_CLASS, LANDCOVER_CLASS_FRACTION_TOP3, LANDCOVER_CLASS_TOP3, MetadataConfiguration,	description	Maybe we should list 3 files in a single record; no need to duplicate the same information
		NDVI,	fileName	<the ancillary="" file.="" input="" name="" of="" the=""></the>
LI_Lineage/LE_Source	Lineage	NDVI_MAX, OutputConfiguration,	version	<the ancillary="" file.="" input="" number="" of="" the="" version=""></the>
	8.	PRECIP, RunConfiguration,		
		SNOW,		
		SOIL_TEXTURE_BULK, SOIL_TEXTURE_CLAY,		
		SOIL_TEXTURE_SAND,		
		SURFACE_ROUGHNESS_COEFF, TSURF,		

URBAN_FRACTION, WATER_FRACTION	
	24 1 24 1 1 24 1 1 20 1 24 1 24 1 24
DOI	<a associated="" digital="" identifier="" object="" with<br="">the input product. This field appears only for the Lineage class that describes the SMAP science data product.&gt;</a>
creationDate	<date corresponding="" input<br="" the="" when="">product file was created&gt;</date>
description	<description each="" files="" input="" of="" the="" used<br="">to generate this data product.&gt;</description>
L1C_TB, L2_SM_A fileName	<the corresponding="" input<br="" name="" of="" the="">product file.&gt;</the>
identifier	<the associated="" data="" input="" name="" product.="" science="" short="" smap="" the="" with=""></the>
resolution	<the data="" each="" in="" kilometer="" point="" represents,="" resolution="" spatial=""></the>
version	<the associated="" composite="" data="" id="" input="" product.="" smap="" the="" version="" with=""></the>
creationDate	<date ancillary<br="" corresponding="" the="" when="">input file was created&gt;</date>
InputConfiguration/L1C TB,	<description ancillary="" each="" file<br="" input="" of="">used to generate this data product.&gt;</description>
InputConfiguration/L2 SM A fileName	<the ancillary="" file.="" input="" name="" of="" the=""></the>
version	<the ancillary="" file.="" input="" number="" of="" the="" version=""></the>
SD_OrbitMeasuredLocation OrbitMeasuredLocation argumentOfPerigee	<the angle="" in="" of="" orbit="" plane="" smap<br="" the="">satellite between the point of perigee and ascending node. The angle is measured in the direction of spacecraft motion.&gt;</the>
cycleNumber	<the a="" cycle="" flies="" in="" satellite="" smap="" td="" that<=""></the>

			repeats after 117 orbits. This element specifies the cycle of orbits when the data were taken. First cycle is assigned the number 1.>
		eccentricity	<the eccentricity="" of="" orbit.="" satellite="" the=""></the>
		epoch	<the data="" effective="" in="" of="" the="" the<br="" time="">OrbitMeasuredLocation class. This may be identical to the equatorCrossingDateTime.&gt;</the>
		equatorCrossingDateTime	<a and<br="" date="" specifies="" stamp="" that="" the="" time="">time of ascending node crossing for the current orbit.&gt;</a>
		equatorCrossingLongitude	<the ascending="" crossing="" current="" for="" longitude="" node="" of="" orbit.="" the=""></the>
		halfOrbitStartDateTime	<a and<br="" date="" specifies="" stamp="" that="" the="" time="">time of the instant the spacecraft crosses either the southernmost point or the northernmost point in its path, marking the beginning of the half orbit.&gt;</a>
		halfOrbitStopDateTime	<a and<br="" date="" specifies="" stamp="" that="" the="" time="">time of the instant the spacecraft crosses either the southernmost point or the northernmost point in its path, marking the end of the half orbit.&gt;</a>
		inclination	<the angle="" between="" of<br="" orbital="" plane="" the="">the spacecraft and the equatorial plane of the Earth. An angle greater than 90 degrees indicates a orbit retrograde path.&gt;</the>
	meanMotion	<the angular="" be<br="" constant="" speed="" that="" would="">required for a body travelling in an undisturbed elliptical orbit with the specified semimajor axis to complete one revolution in the actual orbital period, expressed as a number of revolutions per day.&gt;</the>	
	orbitDirection	SMAP Level 1 and Level 2 products appear in half orbit granules. This element provides direction of orbital path relative to equatorial plane. Values are "ascending" or "descending">	
	orbitPathNumber	< The SMAP satellite flies in a cycle the repeats after 117 orbits. This element specifies which of the 117 possible paths the spacecraft flew when the data in the file were acquired. The orbitPathNumber	

			varies from 1 to 117.>
		orbitPeriod	<time a="" complete="" orbit.="" required="" spacecraft="" to=""></time>
		referenceCRS	<a coordinate="" description="" of="" reference<br="" the="">system used to describe spacecraft orbital data.&gt;</a>
	revNumber	<the beginning="" count="" from="" of="" of<br="" orbits="">mission to the orbit that the spacecraft flew when the data in the file were acquired. Orbit zero begins at launch and extends until the spacecraft crosses the southernmost point in its path for the first time. Orbit one commences at that instant.&gt;</the>	
		rightAscensionAscendingNode	<the angle="" eastward="" equatorial="" on="" plan<br="" the="">from the vernal equinox to the orbit ascending node.&gt;</the>
		semiMajorAxis	<the axis="" length="" of="" orbit.="" semi-major="" spacecraft="" the=""></the>
	ProcessStep	ATBDDate	<time atbd="" date="" of="" release="" specifies="" stamp="" that="" the=""></time>
		ATBDTitle	<the atbd="" of="" the="" title=""></the>
		ATBDVersion	<version atbd.="" for="" identifier="" the=""></version>
		FrozenGroundFractionLowerThreshold	<the algorithm="" in="" scientific="" software="" the="" threshold="" used="" value=""></the>
		FrozenGroundFractionUpperThreshold	<the algorithm="" in="" scientific="" software="" the="" threshold="" used="" value=""></the>
		IceFractionLowerThreshold	<the algorithm="" in="" scientific="" software="" the="" threshold="" used="" value=""></the>
LI_Lineage/LE_ProcessStep		IceFractionUpperThreshold	<the algorithm="" in="" scientific="" software="" the="" threshold="" used="" value=""></the>
		MountainousTerrainLowerThreshold	<the algorithm="" in="" scientific="" software="" the="" threshold="" used="" value=""></the>
		MountainousTerrainUpperThreshold	<the algorithm="" in="" scientific="" software="" the="" threshold="" used="" value=""></the>
		 RainFractionLowerThreshold	<the algorithm="" in="" scientific="" software="" the="" threshold="" used="" value=""></the>
		RainFractionUpperThreshold	<the algorithm="" in="" scientific="" software="" the="" threshold="" used="" value=""></the>
		 SWVersionID	<a identifier="" runs<br="" software="" that="" version="">from 001 to 999&gt;</a>
		SnowFractionLowerThreshold	<the algorithm="" in="" scientific="" software="" the="" threshold="" used="" value=""></the>

			<the in="" scientific<="" th="" the="" threshold="" used="" value=""></the>
		SnowFractionUpperThreshold	algorithm software>
	UrbanFractionLowerThreshold	<the algorithm="" in="" scientific="" software="" the="" threshold="" used="" value=""></the>	
	UrbanFractionUpperThreshold	<the algorithm="" in="" scientific="" software="" the="" threshold="" used="" value=""></the>	
		VWCLowerThreshold	<the algorithm="" in="" scientific="" software="" the="" threshold="" used="" value=""></the>
		VWCUpperThreshold	<pre><the algorithm="" in="" scientific="" software="" the="" threshold="" used="" value=""></the></pre>
		WaterFractionLowerThreshold	Solution of the second seco
		WaterFractionUpperThreshold	Solution of the scientific algorithm software
		algorithmDate	<date associated="" current="" of<br="" version="" with="">the algorithm.&gt;</date>
		algorithmDescription	<descriptive about="" algorithm(s)="" in<br="" text="" the="">the product generation software for this data product.&gt;</descriptive>
		algorithmSelection	<the algorithm(s)="" applied="" data="" generate="" product.="" this="" to=""></the>
		algorithmTitle	<the algorithm="" data="" for="" name="" of="" product.="" representative="" the="" this=""></the>
		algorithmVersionID	<li><li>Identifier that specifies the current algorithm version. Value runs from 001 to 999&gt;</li></li>
		documentDate	<release date="" description="" document.="" for="" software="" the=""></release>
		documentVersion	<version description="" document.="" for="" identifier="" software="" the=""></version>
		documentation	<a description<br="" reference="" software="" to="">document.&gt;</a>
		epochJulianDate	<julian date="" epoch="" j2000,<br="" of="" the="">2451545&gt;</julian>
		epochUTCDateTime	<ul><li><utc date="" epoch="" j2000,<="" li="" of="" the="" time=""><li>2000-01-01T11:58:55.816Z&gt;</li></utc></li></ul>
		identifier	<name generation="" of="" product="" software<br="" the="">for this data product&gt;</name>
	parameterVersionID	<identifier current<br="" specifies="" that="" the="">version of processing parameters. Value runs from 001 to 999.&gt;</identifier>	
		processDescription	<short data="" description="" of="" processing<br="" the="">concept by the product generation software.&gt;</short>

		processor	<name facility="" generation="" of="" product="" the=""></name>
		softwareDate	<a date="" specifies="" stamp="" that="" when<br="">software used to generate this product was released.&gt;</a>
		softwareTitle	<the facility="" generation="" of="" product="" the="" title=""></the>
		stepDateTime	< A character string that specifies the date and the time when the product was generated.>
		timeVariableEpoch	<the epoch="" for="" of="" the="" the<br="" time="" variable="">SMAP mission&gt;</the>
		SMAPShortName	<the data="" mission="" name="" of="" product="" product.="" short="" smap="" this=""></the>
		characterSet	utf8
DS Series/MD DataIdentifi	ProductSpecificationDocu ment	edition	<edition for="" identifier="" product<br="" the="">Specification Document&gt;</edition>
cation		language	eng
		publicationDate	<date of="" product<br="" publication="" the="">Specification Document&gt;</date>
		title	<pre> <the document="" of="" product="" specification="" the="" title=""></the></pre>
		MissingSamples	<the data="" in="" missing="" number="" of="" products="" samples="" this=""></the>
	QA	OutOfBoundsSamples	<the are="" boundary="" exceeding="" number="" of="" predefined="" samples="" that="" the=""></the>
DQ_DataQuality		QAPercentOutOfBoundsData	<percent are="" exceeding<br="" of="" samples="" that="" the="">the predefined boundary with respect to the total samples in this data product&gt;</percent>
		TotalSamples	<the all="" data="" in="" number="" of="" product="" samples="" this=""></the>
DS_Dataset/MD_DataIdenti fication	QADatasetIdentification	abstract	An ASCII product that contains statistical information on data product results. These statistics enable data producers and users to assess the quality of the data in the data product granule.
		 creationDate	<the date="" generated.="" product="" qa="" that="" the="" was=""></the>
		fileName	<the name="" of="" product.="" qa=""></the>

		CompositeReleaseID	SMAP Composite Release ID that identifies the release used to generate this data product>	
		abstract	<a data="" description="" of="" product="" series.="" short="" this=""></a>	
		characterSet	utf8	
		credit	<identify authorship="" institutional="" of="" the="" the<br="">product generation software and the data system that automates its production.&gt;</identify>	
		format	HDF5	
	SeriesIdentification	formatVersion	<the for<br="" hdf5="" library="" of="" the="" used="" version="">the product generation&gt;</the>	
		identifier_product_DOI	<digital 1c<br="" for="" identifier="" level="" object="" the="">S0 HiRes Product&gt;</digital>	
		language	eng	
		longName	<the (up="" 80="" characters="" data="" long="" long)="" name="" of="" product="" this="" to=""></the>	
DS_Series/MD_DataIdentifi		maintenanceAndUpdateFrequency	As needed	
cation		maintenanceDate	<specifies a="" anticipated="" be="" date="" might="" next="" product="" the="" this="" to="" update="" when=""></specifies>	
		mission	Soil Moisture Active Passive (SMAP)	
		otherCitiationDetails	JIRA RAD-166	
		pointOfContact	<the daac="" data="" distributed="" from.="" is="" name="" of="" product="" the="" this=""></the>	
		purpose	<the data="" description="" file.="" of="" product="" purpose="" the="" this=""></the>	
		resourceProviderOrganizationName	National Aeronautics and Space Administration	
		revisionDate	<date and="" data="" generate="" of="" product.="" release="" software="" that="" the="" this="" time="" to="" used="" was=""></date>	
		shortName	<the data="" ecs="" name="" of="" product<br="" short="" this="">in 8 characters.&gt;</the>	
		spatialRepresentationType	grid	
		status	onGoing	
		topicCategory	geoscientificInformation	

## 4.5 Data Structure

The enhanced SMAP L2\_SM\_P\_E product is derived from the enhanced SMAP L1C\_TB\_E product. To generate the enhanced L2\_SM\_P\_E product the processing software ingests the 6:00 am descending half-orbit and 6:00 pm ascending half-orbit granules of the enhanced L1C\_TB\_E data. The ingested data are then inspected for retrievability criteria according to input data quality, ancillary data availability, and land cover conditions. When retrievability criteria are met, the software invokes the baseline retrieval algorithm to generate soil moisture retrieval. Only cells that are covered by the actual swath for a given projection are written in the product. The final enhanced SMAP L2\_SM\_P\_E product contains 6:00 am (descending) and 6:00 pm (ascending) gridded data of SMAP radiometer-based soil moisture retrieval, ancillary data, and quality-assessment flags on the global 9-km EASE 2.0 Grid designed by NSIDC for SMAP. This organization is reflected schematically in Fig. 5:

L2_SM_P_E			
	M09 Global		
	EASE 2.0 Grid		
	1 <b>-</b> D		
	Array1		
	1 <b>-</b> D		
	Array2		
	•		
	1-D		
	ArrayN		

Figure 5: L2\_SM\_P\_E data organization.

Table 9 describes the output parameters of a typical L2\_SM\_P\_E descending half-orbit granule. All data element arrays are one-dimensional with a size *N*, where *N* is the number of valid cells from the radiometer swath that appear on the grid.

Output Parameter	Precision	Byte	Unit	Method	Section
EASE_row_index	Uint16	2	N\A	2	4.6.1
EASE_col_index	Uint16	2	N\A	2	4.6.2
grid_surface_status	Uint16	2	N\A	7	4.6.3
latitude	Float32	4	Degree	2	4.6.4
longitude	Float32	4	Degree	2	4.6.5
tb_time_seconds	Float64	8	Second	1	4.6.6
tb_time_utc	Char24	24	N\A	1	4.6.7
latitude_centroid	Float32	4	Degree	1	4.6.8
longitude_centroid	Float32	4	Degree	1	4.6.9

Table 9: L2\_SM\_P\_E output parameters

boresight_incidence	Float32	4	Degree	1	4.6.10
tb h corrected	Float32	4	Kelvin	1	4.6.11
tb v corrected	Float32	4	Kelvin	1	4.6.12
tb 3 corrected	Float32	4	Kelvin	1	4.6.13
tb 4 corrected	Float32	4	Kelvin	1	4.6.14
tb qual flag h	Uint16	2	N\A	4	4.6.15
tb_qual_flag_v	Uint16	2	N\A N\A	4	4.6.16
		2	N\A N\A	4	
tb_qual_flag_3	Uint16	2		4	4.6.17
tb_qual_flag_4	Uint16		N\A Kalain		4.6.18
tb_h_uncorrected	Float32	4	Kelvin	1	4.6.19
tb_v_uncorrected	Float32	4	Kelvin	1	4.6.20
surface_water_fraction_mb_h	Float32	4	N\A	1	4.6.21
surface_water_fraction_mb_v	Float32	4	N\A	1	4.6.22
soil_moisture_error	Float32	4	m3/m3	4 or 6	4.6.23
soil_moisture	Float32	4	m3/m3	4	4.6.24
soil_moisture_option1	Float32	4	m3/m3	4	4.6.24
soil_moisture_option2	Float32	4	m3/m3	4	4.6.24
soil_moisture_option3	Float32	4	m3/m3	4	4.6.24
soil_moisture_option4	Float32	4	m3/m3	4	4.6.24
soil_moisture_option5	Float32	4	m3/m3	4	4.6.24
vegetation_opacity	Float32	4	N\A	6	4.6.25
vegetation_opacity_option1	Float32	4	N\A	6	4.6.25
vegetation_opacity_option2	Float32	4	N\A	6	4.6.25
vegetation_opacity_option3	Float32	4	N\A	5	4.6.25
vegetation_opacity_option4	Float32	4	N\A	5	4.6.25
vegetation_opacity_option5	Float32	4	N\A	5	4.6.25
retrieval_qual_flag	Uint16	2	N\A	4	4.6.26
retrieval_qual_flag_option1	Uint16	2	N\A	4	4.6.26
retrieval_qual_flag_option2	Uint16	2	N\A	4	4.6.26
retrieval_qual_flag_option3	Uint16	2	N\A	4	4.6.26
retrieval_qual_flag_option4	Uint16	2	N\A	4	4.6.26
retrieval qual flag option5	Uint16	2	N\A	4	4.6.26
surface flag	Uint16	2	N\A	4	4.6.27
surface_flag_option1	Uint16	2	N\A	4	4.6.27
surface flag option2	Uint16	2	N\A	4	4.6.27
surface_flag_option3	Uint16	2	N\A	4	4.6.27
surface flag option4	Uint16	2	N\A	4	4.6.27
surface flag option5	Uint16	2	N\A	4	4.6.27
vegetation water content	Float32	4	kg/m2	6	4.6.28
surface temperature	Float32	4	Kelvin	6	4.6.29
static water body fraction	Float32	4	N\A	6	4.6.30
radar_water_body_fraction	Float32	4	N\A	6	4.6.31
freeze thaw fraction	Float32	4	N\A	6	4.6.32
albedo	Float32	4	N\A	6	4.6.33
utoodo	11000.52	T	11/21	0	1.0.55

roughness_coefficient	Float32	4	N\A	6	4.6.34
-----------------------	---------	---	-----	---	--------

Method:

- 1. From L1C\_TB\_E.
- 2. From 9-km EASE 2.0 Grid array definition.
- 3. Value corrected for the presence of water wherever water/land areal fraction is below a threshold. When the fraction is zero, no correction is performed.
- 4. Determined by L2\_SM\_P\_E processing software.
- 5. Available only with option algorithms that use two polarization channels.
- 6. From external ancillary data whose location and time stamp coincide with those of the input data.
- 7. Nearest-neighbor interpolation.

## 4.6 Parameter Definitions

## 4.6.1 **EASE\_row\_index**

Row index of a 9-km EASE 2.0 grid cell. In most grid cells, both fore-looking L1C\_TB\_E data and aft-looking L1C\_TB\_E data are available for soil moisture retrieval. But when one group (*e.g.*, fore-looking group) is not available, the GridRow parameter of the other group (*e.g.*, aft-looking group) will be written into this parameter.

Precision:	Uint16
Dimensions:	N = Number of grid cells covered by the swath
Valid_min:	0
Valid_max:	1623 (Global Cylindrical projection)
Unit:	N\A

## 4.6.2 **EASE\_col\_index**

Column index of a 9-km EASE 2.0 grid cell. In most grid cells, both fore-looking L1C\_TB\_E data and aft-looking L1C\_TB\_E data are available for soil moisture retrieval. But when one group (*e.g.*, fore-looking group) is not available, the GridCol parameter of the other group (*e.g.*, aft-looking group) will be written into this parameter.

Precision:	Uint16
Dimensions:	N = Number of grid cells covered by the swath
Valid_min:	0
Valid_max:	3855 (Global Cylindrical projection)
Unit:	N\A

## 4.6.3 grid\_surface\_status

Surface type (land or water) as determined by the antenna boresight location.

Precision:	Uint16
Dimension:	N = Number of grid cells covered by the swath
Valid_min:	0; indicates land
Valid_max:	1; indicates water
Unit:	N\A

#### 4.6.4 latitude

Latitude of the center of a 9-km EASE 2.0 grid cell.

Precision:	Float32
Dimensions:	N = Number of grid cells covered by the swath
Valid_min:	-90.0
Valid_max:	+90.0
Unit:	Degree

### 4.6.5 longitude

Longitude of the center of a 9-km EASE 2.0 grid cell.

Precision:	Float32
Dimensions:	N = Number of grid cells covered by the swath
Valid_min:	-180.0
Valid_max:	+180.0
Unit:	Degree

#### 4.6.6 **tb\_time\_seconds**

Arithmetic average of the UTC acquisition times as reported in the fore- and aft-looking groups in the input L1C\_TB\_E granule. The result is expressed in J2000 seconds (the number of seconds since 11:58:55.816 on January 1, 2000 UT).

Precision:	Float64
Dimensions:	N = Number of grid cells covered by the swath
Valid_min:	0
Valid_max:	N\A
Unit:	Second

#### 4.6.7 **tb\_time\_utc**

Arithmetic average of the UTC acquisition times in ASCII string representation as reported in the fore- and aft-looking groups in the input L1C\_TB\_E granule. The result is expressed in J2000 seconds (the number of seconds since 11:58:55.816 on January 1, 2000 UT).

Precision:	Char24
Dimensions:	N = Number of grid cells covered by the swath
Valid_min:	'2015-01-31T00:00:00.000Z'
Valid max:	N\A
Unit:	N\A

#### 4.6.8 latitude\_centroid

Arithmetic average of the latitudes of L1B\_TB observations interpolated at a 9-km EASE 2.0 grid cell as reported in the fore- and aft-looking groups in the input L1C TB E granule.

Precision:	Float32
Dimensions:	N = Number of grid cells covered by the swath
Valid_min:	-90.0
Valid_max:	+90.0
Unit:	Degree

#### 4.6.9 longitude\_centroid

Arithmetic average of the longitudes of L1B\_TB observations interpolated at a 9-km EASE 2.0 grid cell as reported in the fore- and aft-looking groups in the input L1C\_TB\_E granule.

Precision:	Float32
Dimensions:	N = Number of grid cells covered by the swath
Valid_min:	-180.0
Valid_max:	+180.0
Unit:	Degree

#### 4.6.10 **boresight\_incidence**

Arithmetic average of the boresight incidence of L1B\_TB observations interpolated at a 9-km EASE 2.0 grid cell as reported in the fore- and aft-looking groups in the input L1C\_TB\_E granule. The incidence angle is defined as the included angle between the antenna boresight vector and the normal to the Earth's surface.

Precision: Float32

Dimensions:	N = Number of grid cells covered by the swath
Valid_min:	0.0
Valid_max:	90.0
Unit:	Degree

#### 4.6.11 tb\_h\_corrected

L1B\_TB's horizontally polarized brightness temperature interpolated at a 9-km EASE 2.0 grid cell as reported in the fore- and aft-looking groups in the input L1C\_TB\_E granule. Wherever water fraction is below a threshold, water brightness temperature correction is applied to this parameter prior to L2\_SM\_P\_E inversion.

Precision:	Float32
Dimensions:	N = Number of grid cells covered by the swath
Valid_min:	0.0
Valid_max:	340.0
Unit:	Kelvin

#### 4.6.12 tb\_v\_corrected

L1B\_TB's vertically polarized brightness temperature interpolated at a 9-km EASE 2.0 grid cell as reported in the fore- and aft-looking groups in the input L1C\_TB\_E granule. Wherever water fraction is below a threshold, water brightness temperature correction is applied to this parameter prior to L2 SM P E inversion.

Precision:	Float32
Dimensions:	N = Number of grid cells covered by the swath
Valid_min:	0.0
Valid_max:	340.0
Unit:	Kelvin

#### 4.6.13 tb\_3\_corrected

L1B\_TB's 3rd Stokes parameter interpolated at a 9-km EASE 2.0 grid cell as reported in the fore- and aft-looking groups in the input L1C\_TB\_E granule. Wherever water fraction is below a threshold, water brightness temperature correction is applied to this parameter prior to L2\_SM\_P\_E inversion.

Precision:	Float32
Dimensions:	N = Number of grid cells covered by the swath
Valid_min:	-50.0
Valid_max:	50.0

Unit: Kelvin

### 4.6.14 tb\_4\_corrected

L1B\_TB's 4th Stokes parameter interpolated at a 9-km EASE 2.0 grid cell as reported in the fore- and aft-looking groups in the input L1C\_TB\_E granule. Wherever water fraction is below a threshold, water brightness temperature correction is applied to this parameter prior to L2 SM P E inversion.

Precision:	Float32
Dimensions:	N = Number of grid cells covered by the swath
Valid_min:	-50.0
Valid_max:	50.0
Unit:	Kelvin

#### 4.6.15 tb\_qual\_flag\_h

A 16-bit binary string of 1's and 0's formed by applying a Boolean 'OR' operation between the same data fields from both the fore- and aft-looking groups in the input L1C\_TB\_E granule. A '0' indicates that both the fore-looking and aft-looking observations in L1C\_TB\_E met a given quality criterion as described in L1B\_TB\_E's tb\_qual\_flag\_h data field; a '1' indicates that the same criterion was not met by either the fore-looking or aft-looking (or both) observations in L1C\_TB\_E. Bit position '0' refers to the least significant digit.

Precision:	Uint16
Dimensions:	N = Number of grid cells covered by the swath
Valid_min:	0
Valid_max:	65,536
Unit:	N\A

<b>Bit Position</b>	Bit Value and Interpretation
0	0 = Observation has acceptable quality
0	1 = Observation does not have acceptable quality
1	0 = Observation within physical range
1	1 = Observation beyond physical range
2	0 = RFI was not detected in the observation
2	1 = RFI was detected in the observation
2	0 = RFI was detected and corrected in the observation
3	1 = RFI was detected but not correctable in the observation
4	0 = Observation had acceptable NEDT
	1 = Observation did not have acceptable NEDT
5	0 = Direct sun correction was successful
	1 = Direct sun correction was not successful

6	0 = Reflected sun correction was successful
	1 = Reflected sun correction was not successful
7	0 = Reflected moon correction was successful
/	1 = Reflected moon correction was not successful
8	0 = Direct galaxy correction was successful
0	1 = Direct galaxy correction was not successful
9	0 = Reflected galaxy correction was successful
9	1 = Reflected galaxy correction was not successful
10	0 = Atmosphere correction was successful
10	1 = Atmosphere correction was not successful
11	0 = Faraday rotation correction was successful
11	1 = Faraday rotation correction was not successful
10	0 = Observation was a valid value
12	1 = Observation was a null value
13	0 = Water correction was not performed
13	1 = Water correction was performed
14	$0 = TA minus TA_FILTERED$ was less than a threshold
	1 = TA minus TA_FILTERED was greater than a threshold
15	0 = Observation was free of RFI
	1 = Observation was RFI contaminated

### 4.6.16 tb\_qual\_flag\_v

A 16-bit binary string of 1's and 0's formed by applying a Boolean 'OR' operation between the same data fields from both the fore- and aft-looking groups in the input L1C\_TB\_E granule. A '0' indicates that both the fore-looking and aft-looking observations in L1C\_TB\_E met a given quality criterion as described in L1B\_TB\_E's tb\_qual\_flag\_v data field; a '1' indicates that the same criterion was not met by either the fore-looking or aft-looking (or both) observations in L1C\_TB\_E. Bit position '0' refers to the least significant digit.

Precision:	Uint16
Dimensions:	N = Number of grid cells covered by the swath
Valid_min:	0
Valid_max:	65,536
Unit:	N\A

<b>Bit Position</b>	Bit Value and Interpretation
0	0 = Observation has acceptable quality
	1 = Observation does not have acceptable quality
1	0 = Observation within physical range
	1 = Observation beyond physical range
2	0 = RFI was not detected in the observation
2	1 = RFI was detected in the observation

3	0 = RFI was detected and corrected in the observation
	1 = RFI was detected but not correctable in the observation
4	0 = Observation had acceptable NEDT
	1 = Observation did not have acceptable NEDT
5	0 = Direct sun correction was successful
5	1 = Direct sun correction was not successful
6	0 = Reflected sun correction was successful
0	1 = Reflected sun correction was not successful
7	0 = Reflected moon correction was successful
/	1 = Reflected moon correction was not successful
8	0 = Direct galaxy correction was successful
0	1 = Direct galaxy correction was not successful
9	0 = Reflected galaxy correction was successful
9	1 = Reflected galaxy correction was not successful
10	0 = Atmosphere correction was successful
10	1 = Atmosphere correction was not successful
11	0 = Faraday rotation correction was successful
11	1 = Faraday rotation correction was not successful
10	0 = Observation was a valid value
12	1 = Observation was a null value
12	0 = Water correction was not performed
13	1 = Water correction was performed
1.4	$0 = TA$ minus TA_FILTERED was less than a threshold
14	1 = TA minus TA_FILTERED was greater than a threshold
15	0 = Observation was free of RFI
	1 = Observation was RFI contaminated

#### 4.6.17 tb\_qual\_flag\_3

A 16-bit binary string of 1's and 0's formed by applying a Boolean 'OR' operation between the same data fields from both the fore- and aft-looking groups in the input L1C\_TB\_E granule. A '0' indicates that both the fore-looking and aft-looking observations in L1C\_TB\_E met a given quality criterion as described in L1B\_TB\_E's tb\_qual\_flag\_3 data field; a '1' indicates that the same criterion was not met by either the fore-looking or aft-looking (or both) observations in L1C\_TB\_E. Bit position '0' refers to the least significant digit.

Precision:	Uint16
Dimensions:	N = Number of grid cells covered by the swath
Valid_min:	0
Valid_max:	65,536
Unit:	N\A

Bit Position Bit Value and Interpretation	
---	--

0	0 = Observation has acceptable quality
	1 = Observation does not have acceptable quality
1	0 = Observation within physical range
	1 = Observation beyond physical range
2	0 = RFI was not detected in the observation
2	1 = RFI was detected in the observation
3	0 = RFI was detected and corrected in the observation
3	1 = RFI was detected but not correctable in the observation
4	0 = Observation had acceptable NEDT
4	1 = Observation did not have acceptable NEDT
5	0 = Direct sun correction was successful
5	1 = Direct sun correction was not successful
C	0 = Reflected sun correction was successful
6	1 = Reflected sun correction was not successful
7	0 = Reflected moon correction was successful
7	1 = Reflected moon correction was not successful
0	0 = Direct galaxy correction was successful
8	1 = Direct galaxy correction was not successful
9	0 = Reflected galaxy correction was successful
9	1 = Reflected galaxy correction was not successful
10	0 = Atmosphere correction was successful
10	1 = Atmosphere correction was not successful
11	intentionally left undefined
11	·
12	0 = Observation was a valid value
12	1 = Observation was a null value
13	0 = Observation was within half orbit
15	1 = Observation was outside half orbit
14	$0 = TA minus TA_FILTERED$ was less than a threshold
	$1 = TA minus TA_FILTERED$ was greater than a threshold
15	0 = Observation was free of RFI
	1 = Observation was RFI contaminated

## 4.6.18 tb\_qual\_flag\_4

A 16-bit binary string of 1's and 0's formed by applying a Boolean 'OR' operation between the same data fields from both the fore- and aft-looking groups in the input L1C\_TB\_E granule. A '0' indicates that both the fore-looking and aft-looking observations in L1C\_TB\_E met a given quality criterion as described in L1B\_TB\_E's tb\_qual\_flag\_4 data field; a '1' indicates that the same criterion was not met by either the fore-looking or aft-looking (or both) observations in L1C\_TB\_E. Bit position '0' refers to the least significant digit.

Precisio Uint16

n:	
Dimensi	N = Number of grid cells covered by the swath
ons:	
Valid_m	0
in:	
Valid_m	65,536
ax:	
Unit:	N\A

Bit Position	Bit Value and Interpretation
0	0 = Observation has acceptable quality
	1 = Observation does not have acceptable quality
1	0 = Observation within physical range
	1 = Observation beyond physical range
2	0 = RFI was not detected in the observation
	1 = RFI was detected in the observation
3	0 = RFI was detected and corrected in the observation
	1 = RFI was detected but not correctable in the observation
4	0 = Observation had acceptable NEDT
	1 = Observation did not have acceptable NEDT
5	0 = Direct sun correction was successful
	1 = Direct sun correction was not successful
6	0 = Reflected sun correction was successful
	1 = Reflected sun correction was not successful
7	0 = Reflected moon correction was successful
	1 = Reflected moon correction was not successful
8	0 = Direct galaxy correction was successful
	1 = Direct galaxy correction was not successful
9	0 = Reflected galaxy correction was successful
	1 = Reflected galaxy correction was not successful
10	0 = Atmosphere correction was successful
	1 = Atmosphere correction was not successful
11	intentionally left undefined
12	0 = Observation was a valid value
	1 = Observation was a null value
13	0 = Observation was within half orbit
	1 = Observation was outside half orbit
14	$0 = TA minus TA_FILTERED$ was less than a threshold
	1 = TA minus TA_FILTERED was greater than a threshold
15	0 = Observation was free of RFI
	1 = Observation was RFI contaminated

#### 4.6.19 **tb\_h\_uncorrected**

L1B\_TB's horizontally polarized brightness temperature interpolated at a 9-km EASE 2.0 grid cell as reported in the fore- and aft-looking groups in the input L1C\_TB\_E granule. No water correction is performed to this parameter.

Precision:	Float32
Dimensions:	N = Number of grid cells covered by the swath
Valid_min:	0.0
Valid_max:	340.0
Unit:	Kelvin

#### 4.6.20 tb\_v\_uncorrected

L1B\_TB's vertically polarized brightness temperature interpolated at a 9-km EASE 2.0 grid cell as reported in the fore- and aft-looking groups in the input L1C\_TB\_E granule. No water correction is performed to this parameter.

Precision:	Float32
Dimensions:	N = Number of grid cells covered by the swath
Valid_min:	0.0
Valid_max:	340.0
Unit:	Kelvin

#### 4.6.21 surface\_water\_fraction\_mb\_h

Water fraction with the SMAP radiometer main-beam (mb) IFOV weighted by antenna gain pattern at the horizontal polarization.

Precision:	Float32
Dimension:	N = Number of grid cells covered by the swath
Valid_min:	0.0
Valid_max:	1.0
Unit:	N\A

#### 4.6.22 surface\_water\_fraction\_mb\_v

Water fraction with the SMAP radiometer main-beam (mb) IFOV weighted by antenna gain pattern at the vertical polarization.

Precision:	Float32
Dimension:	N = Number of grid cells covered by the swath
Valid_min:	0.0
Valid_max:	1.0
Unit:	N\A

#### 4.6.23 soil\_moisture\_error

Estimated '1-sigma' error of the retrieved soil\_moisture using the baseline retrieval algorithm.

Precision:	Float32
Dimensions:	N = Number of grid cells covered by the swath
Valid_min:	0.02
Valid_max:	Soil porosity
Unit:	m3/m3

## 4.6.24 soil\_moisture, soil\_moisture\_option[1-5]

Estimated soil moisture as returned by the L2\_SM\_P\_E processing software. The *soil\_moisture* field is internally linked to the output produced by the baseline algorithm (option 2 as of now).

Precision:	Float32
Dimensions:	N = Number of grid cells covered by the swath
Valid_min:	0.02
Valid_max:	Soil porosity
Unit:	m3/m3
Legend:	Option 1: Single Channel Algorithm (H-pol)
	Option 2: Single Channel Algorithm (V-pol)
	Option 3: Dual Polarization Algorithm
	Option 4: Microwave Polarization Ratio Algorithm (H-pol)
	Option 5: Microwave Polarization Ratio Algorithm (V-pol)

## 4.6.25 vegetation\_opacity, vegetation\_opacity\_option[1-5]

Estimated vegetation opacity as returned by the L2\_SM\_P\_E processing software. Note that this parameter is the same 'tau' parameter normalized by the cosine of the incidence angle in the 'tau-omega' model. That's,

$$\tau = \frac{b \ VWC}{\cos \theta}$$

The *vegetation\_opacity* field is internally linked to the output produced by the baseline algorithm (option 2 as of now).

Precision:	Float32
Dimensions:	N = Number of grid cells covered by the swath
Valid_min:	0.01
Valid_max:	5.00
Unit:	N\A
Legend:	Option 1: Single Channel Algorithm (H-pol)
	Option 2: Single Channel Algorithm (V-pol)
	Option 3: Dual Polarization Algorithm
	Option 4: Microwave Polarization Ratio Algorithm (H-pol)
	Option 5: Microwave Polarization Ratio Algorithm (V-pol)

#### 4.6.26 retrieval\_qual\_flag, retrieval\_qual\_flag\_option[1-5]

A 16-bit binary string of 1's and 0's that indicate whether retrieval was performed or not at a given grid cell. When retrieval was performed, it contains additional bits to further indicate the exit status and quality of the retrieval. A summary of bit definition of the *retrieval\_qual\_flag* field is listed below. The *retrieval\_qual\_flag* field is internally linked to the output produced by the baseline algorithm (option 2 as of now).

Precision:	Uint16
Dimensions:	N = Number of grid cells covered by the swath
Valid_min:	0
Valid_max:	65,536
Unit:	N\A
Legend:	Option 1: Single Channel Algorithm (H-pol)
	Option 2: Single Channel Algorithm (V-pol)
	Option 3: Dual Polarization Algorithm
	Option 4: Microwave Polarization Ratio Algorithm (H-pol)
	Option 5: Microwave Polarization Ratio Algorithm (V-pol)

Bit	<b>Retrieval Information</b>	Bit Value and Interpretation
0 Recommended Quality		0: Soil moisture retrieval has recommended quality
0	Recommended Quality	1: Soil moisture retrieval doesn't have recommended quality
1	Detrieval Attempted	0: Soil moisture retrieval was attempted
1	Retrieval Attempted	1: Soil moisture retrieval was skipped
2		0: Soil moisture retrieval was successful
Z	Retrieval Successful	1: Soil moisture retrieval was not successful
2	2 Detriver 1 Service of set	0: Freeze/thaw state retrieval was successful
3	Retrieval Successful	1: Freeze/thaw state retrieval was not successful

4-15 Undefined 0 (not used in L2_SM_P_E)
--

#### 4.6.27 surface\_flag, surface\_flag\_option[1-5]

A 16-bit binary string of 1's and 0's that indicate the presence or absence of certain surface conditions at a grid cell. In Table 10, a '0' indicates the presence of a surface condition favorable to soil moisture retrieval. Each surface condition is numerically compared against two non-negative thresholds: T1 and T2, where T1 < T2. In most cases, when a surface condition is found to be below T1, retrieval is attempted and flagged for recommended quality. Between T1 and T2, retrieval is still attempted but flagged for uncertain quality. Above T2, retrieval is skipped. A summary of surface conditions and their thresholds are listed below. The *surface\_flag* field is internally linked to the output produced by the baseline algorithm (option 2 as of now).

Precision:	Uint16
Dimensions:	N = Number of grid cells covered by the swath
Valid_min:	0
Valid_max:	65,536
Unit:	N\A
Legend:	Option 1: Single Channel Algorithm (H-pol)
	Option 2: Single Channel Algorithm (V-pol)
	Option 3: Dual Polarization Algorithm
	Option 4: Microwave Polarization Ratio Algorithm (H-pol)
	Option 5: Microwave Polarization Ratio Algorithm (V-pol)

**Table 10**: L2\_SM\_P\_E surface condition bit flag definition. Bit position '0' refers to the least significant bit. Final bit positions and definitions are subject to future revision and expansion as needed.

Bit	Surface Condition	T1	T2	Bit Value and Interpretation
0	Static Water	0.05	0.50	<ul> <li>0: Water areal fraction ≤ T1 and IGBP wetland fraction &lt; 0.5:</li> <li>Retrieval attempted for fraction ≤ T2</li> <li>1: Otherwise:</li> <li>Retrieval skipped for fraction &gt; T2</li> </ul>
1	Radar-derived Water Fraction	0.05	0.50	<ul> <li>0: Water areal fraction ≤ T1 and IGBP wetland fraction &lt; 0.5:</li> <li>Retrieval attempted for fraction ≤ T2</li> <li>1: Otherwise.</li> <li>Retrieval skipped for fraction &gt; T2</li> </ul>
2	Coastal Proximity	N\A	1.0	0: Distance to nearby significant water bodies > T2 (number of 36-km grid cells) 1: Otherwise.

3	Urban Area	0.25	1.00	<ul> <li>0: Urban areal fraction ≤ T1:</li> <li>Retrieval attempted for fraction ≤ T2</li> <li>1: Otherwise:</li> <li>Retrieval skipped for fraction &gt; T2</li> </ul>
4	Precipitation	2.78e-04 (equivalent to 1.0 mm/hr)	7.06e-03 (equivalent to 25.4 mm/hr)	<ul> <li>0: Precipitation rate ≤ T1:</li> <li>Retrieval attempted for rate ≤ T2</li> <li>1: Otherwise:</li> <li>Retrieval skipped for rate &gt; T2</li> </ul>
5	Snow	0.05	0.50	<ul> <li>0: Snow areal fraction ≤ T1:</li> <li>Retrieval attempted for fraction ≤ T2</li> <li>1: Otherwise:</li> <li>Retrieval skipped for fraction &gt; T2</li> </ul>
6	Permanent Ice	0.05	0.50	<ul> <li>0: Ice areal fraction ≤ T1:</li> <li>Retrieval attempted for fraction ≤ T2</li> <li>1: Otherwise:</li> <li>Retrieval skipped for fraction &gt; T2</li> </ul>
7	Frozen Ground (from radiometer- derived FT state)	0.05	0.50	<ul> <li>0: Frozen ground areal fraction ≤ T1:</li> <li>Retrieval attempted for fraction ≤ T2</li> <li>1: Otherwise:</li> <li>Retrieval skipped for fraction &gt; T2</li> </ul>
8	Frozen Ground (from modeled effective soil temperature)	0.05	0.50	<ul> <li>0: Frozen ground areal fraction ≤ T1:</li> <li>Retrieval attempted for fraction ≤ T2</li> <li>1: Otherwise:</li> <li>Retrieval skipped for fraction &gt; T2</li> </ul>
9	Mountainous Terrain	3°	6°	0: Slope standard deviation ≤ T1 1: Otherwise.
10	Dense Vegetation	5.0	30.0	<ul> <li>0: VWC ≤ T1:</li> <li>Retrieval attempted for VWC ≤ T2</li> <li>1: Otherwise:</li> <li>Retrieval skipped for VWC &gt; T2</li> </ul>
11	Nadir Region / Undefined		ined	0 (not used in the product)
12-15	Undefined			0

## 4.6.28 vegetation\_water\_content

Estimated vegetation water content. This parameter is used as an input ancillary data parameter to the L2\_SM\_P\_E processing software when the baseline algorithm is used.

Precision:	Float32
Dimensions:	N = Number of grid cells covered by the swath
Valid_min:	0.0
Valid_max:	30.0
Unit:	kg/m2

#### 4.6.29 surface\_temperature

Estimated effective soil temperature (averaged over the top 5-cm soil layer). This parameter is used as an input ancillary data parameter to the L2\_SM\_P\_E processing software for both the baseline and option algorithms.

Precision:	Float32
Dimensions:	N = Number of grid cells covered by the swath
Valid_min:	253.15
Valid max:	313.15
Unit:	Kelvin

#### 4.6.30 static\_water\_body\_fraction

Static water body fraction. If there are NW water pixels and NL land pixels within a 36-km grid cell, this parameter refers to the fraction of NW / (NW + NL).

Precision:	Float32
Dimensions:	N = Number of grid cells covered by the swath
Valid_min:	0.0
Valid_max:	1.0
Unit:	N\A

#### 4.6.31 radar\_water\_body\_fraction

Radar-derived water body fraction. If there are NW water pixels and NL land pixels within a 36-km grid cell, this parameter refers to the fraction of NW / (NW + NL). Since the failure of the SMAP radar this field has been set to the *static water body fraction* field.

Precision:	Float32
Dimensions:	N = Number of grid cells covered by the swath
Valid_min:	0.0
Valid_max:	1.0
Unit:	N\A

## 4.6.32 freeze\_thaw\_fraction

Freeze/thaw fraction. If there are NF frozen ground pixels and NT thawed land pixels within a 36-km grid cell, this parameter refers to the fraction of NF / (NF + NT). Since the failure of the SMAP radar this field has been derived from external soil temperature ancillary data.

Precision: Float32

Dimensions:	N = Number of grid cells covered by the swath
Valid_min:	0.0
Valid max:	1.0
Unit:	N\A

#### 4.6.33 albedo

Single-scattering albedo. Note that this parameter is the same 'omega' parameter in the 'tauomega' model for a given polarization channel.

Precision:	Float32
Dimensions:	N = Number of grid cells covered by the swath
Valid_min:	0.0
Valid_max:	1.0
Unit:	N\A

## 4.6.34 roughness\_coefficient

Roughness coefficient. Note that this parameter is the same 'h' coefficient in the 'tau-omega' model for a given polarization channel.

Precision:	Float32
Dimensions:	N = Number of grid cells covered by the swath
Valid_min:	0.0
Valid max:	3.0
Unit:	N\A

# **5 REFERENCES**

## 5.1 Requirements

- SMAP Level 1 Mission Requirements and Success Criteria. (Appendix O to the Earth Systematic Missions Program Plan: Program-Level Requirements on the Soil Moisture Active Passive Project.). NASA Headquarters/Earth Science Division, Washington, DC.
- SMAP Level 2 Science Requirements. SMAP Project, JPL D-45955, Jet Propulsion Laboratory, Pasadena, CA.
- SMAP Level 3 Science Algorithms and Validation Requirements. SMAP Project, JPL D-45993, Jet Propulsion Laboratory, Pasadena, CA.
- SMAP Level 3 Mission System Requirements. SMAP Project, JPL D-45962, Jet Propulsion Laboratory, Pasadena, CA.
- SMAP Level 4 Science Data System Requirements. SMAP Project, JPL D-61680, Jet Propulsion Laboratory, Pasadena, CA.

## 5.2 Plans

- SMAP Science Data Management and Archive Plan. SMAP Project, JPL D-45973, Jet Propulsion Laboratory, Pasadena, CA.
- SMAP Science Data Calibration and Validation Plan. SMAP Project, JPL D-52544, Jet Propulsion Laboratory, Pasadena, CA.
- SMAP Applications Plan. SMAP Project, JPL D-53082, Jet Propulsion Laboratory, Pasadena, CA.
- SMAP Science Data System Management Plan. SMAP Project, Jet Propulsion Laboratory, Pasadena, CA.
- SMAP Project Implementation Plan. SMAP Project, JPL D-45939, Jet Propulsion Laboratory, Pasadena, CA.

## **5.3** Algorithm Theoretical Basis Documents

- SMAP Algorithm Theoretical Basis Document: L1B and L1C Radar Products. SMAP Project, JPL D-53052, Jet Propulsion Laboratory, Pasadena, CA.
- SMAP Algorithm Theoretical Basis Document: L1B Radiometer Product. SMAP Project, GSFC-SMAP-006, NASA Goddard Space Flight Center, Greenbelt, MD.
- SMAP Algorithm Theoretical Basis Document: L1C Radiometer Product. SMAP Project, JPL D-53053, Jet Propulsion Laboratory, Pasadena, CA.
- SMAP Algorithm Theoretical Basis Document: L2 & L3 Radar Soil Moisture (Active) Products. SMAP Project, JPL D-66479, Jet Propulsion Laboratory, Pasadena, CA.
- SMAP Algorithm Theoretical Basis Document: L2 & L3 Radiometer Soil Moisture (Passive) Products. SMAP Project, JPL D-66480, Jet Propulsion Laboratory, Pasadena, CA.

- SMAP Algorithm Theoretical Basis Document: L2 & L3 Radar/Radiometer Soil Moisture (Active/Passive) Products. SMAP Project, JPL D-66481, Jet Propulsion Laboratory, Pasadena, CA.
- SMAP Algorithm Theoretical Basis Document: L3 Radar Freeze/Thaw (Active) Product. SMAP Project, JPL D-66482, Jet Propulsion Laboratory, Pasadena, CA.
- SMAP Algorithm Theoretical Basis Document: L4 Surface and Root-Zone Soil Moisture Product. SMAP Project, JPL D-66483, Jet Propulsion Laboratory, Pasadena, CA.
- SMAP Algorithm Theoretical Basis Document: L4 Carbon Product. SMAP Project, JPL D-66484, Jet Propulsion Laboratory, Pasadena, CA.

## 5.4 Product Specification Documents

- SMAP Level 1A Radar Product Specification Document. SMAP Project, JPL D-72543, Jet Propulsion Laboratory, Pasadena, CA.
- SMAP Level 1B Radar (L1C\_S0\_LoRes) Product Specification Document. SMAP Project, JPL D-72544, Jet Propulsion Laboratory, Pasadena, CA.
- SMAP Level 1A Radiometer Product Specification Document. SMAP Project, JPL D-92340, Jet Propulsion Laboratory, Pasadena, CA.
- SMAP Level 1B Radiometer (L1B\_TB) Product Specification Document. SMAP Project, JPL D-72552, Jet Propulsion Laboratory, Pasadena, CA.
- SMAP Level 1C Radiometer (L1C\_TB) Product Specification Document. SMAP Project, JPL D-72545, Jet Propulsion Laboratory, Pasadena, CA.
- SMAP Level 2 Active Soil Moisture (L2\_SM\_A) Product Specification Document. SMAP Project, JPL D-72546, Jet Propulsion Laboratory, Pasadena, CA.
- SMAP Level 2 Passive Soil Moisture (L2\_SM\_P) Product Specification Document. SMAP Project, JPL D-72547, Jet Propulsion Laboratory, Pasadena, CA.
- SMAP Level 2 Active/Passive Soil Moisture (L2\_SM\_AP) Product Specification Document. SMAP Project, JPL D-72548, Jet Propulsion Laboratory, Pasadena, CA.
- SMAP Level 3 Freeze-Thaw (L3\_FT\_A) Product Specification Document. SMAP Project, JPL D-72549, Jet Propulsion Laboratory, Pasadena, CA.
- SMAP Level 3 Active Soil Moisture (L3\_SM\_A) Product Specification Document. SMAP Project, JPL D-72550, Jet Propulsion Laboratory, Pasadena, CA.
- SMAP Level 3 Passive Soil Moisture (L3\_SM\_P) Product Specification Document. SMAP Project, JPL D-72551, Jet Propulsion Laboratory, Pasadena, CA.
- SMAP Level 3 Active/Passive Soil Moisture (L3\_SM\_AP) Product Specification Document. SMAP Project, JPL D-72552, Jet Propulsion Laboratory, Pasadena, CA.
- SMAP Level 4 Carbon (L4\_C) Product Specification Document. SMAP Project, Jet Propulsion Laboratory, Pasadena, CA.
- SMAP Level 4 Soil Moisture (L4\_SM) Product Specification Document. SMAP Project, Jet Propulsion Laboratory, Pasadena, CA.

# **5.5** Enhanced Products (December 2016)

• SMAP Level 1B\_TB\_E Product Specification Document, JPL D-56289, Jet Propulsion

Laboratory, Pasadena, CA.

- SMAP Level 1C\_TB\_E Product Specification Document. SMAP Project, JPL D-56290, Jet Propulsion Laboratory, Pasadena, CA.
- SMAP Level 2\_SM\_P\_E Product Specification Document. SMAP Project, JPL D-56291, Jet Propulsion Laboratory, Pasadena, CA.
- SMAP Level 3\_SM\_P\_E Product Specification Document. SMAP Project, JPL D-56292, Jet Propulsion Laboratory, Pasadena, CA.
- SMAP Level 3 Freeze-Thaw Passive Product Specification Document (L3\_FT\_P).
   SMAP Project, JPL D-56293, Jet Propulsion Laboratory, Pasadena, CA.
- SMAP Level 3 Enhanced Freeze-Thaw Passive Product Specification Document (L3\_FT\_P\_E). SMAP Project, JPL D-56294, Jet Propulsion Laboratory, Pasadena, CA.

## 5.6 Others

- Interface Control Document Between the Soil Moisture Active Passive (SMAP) Science Data System (SDS) and the Alaska Satellite Facility (ASF) and National Snow and Ice Data Center (NSIDC) Distributed Active Archive Centers (DAACs), Goddard Space Flight Center.
- SMAP Pointing, Positioning, Phasing and Coordinate Systems, Volume 0: Definitions and Principle Coordinate Systems. SMAP Project, JPL D-46018, Jet Propulsion Laboratory, Pasadena, CA.
- ISO 19115:2003(E) International Standard Geographic Information Metadata, May 1, 2003.
- ISO 19115-2:2009 International Standard Geographic Information Part 2:Extensions for imagery and gridded data, December 12, 2009.
- ISO 19139:2007 International Standard Geographic Information Metadata XML schema implementation, May 14 2009.
- Introduction to HDF5, The HDF Group. URL: <u>http://www.hdfgroup.org/HDF5/doc/H5.intro.html</u>
- HDF5: API Specification Reference Manual, The HDF Group. URL: http://www.hdfgroup.org/HDF5/doc/RM/RM\_H5Front.html
- HDF5 User's Guide Release 1.8.9, The HDF Group. URL: http://hdfgroup.com/HDF5/doc/UG
- NetCDF Climate and Forecast (CF) Metadata Conventions, Version 1.6, December 5, 2011.
- EASE-Grid 2.0: Incremental but Significant Improvements for Earth-Gridded Data Sets, Brodzik, M.J., et. al., National Snow and Ice Data Center, Cooperative Institute of Environmental Sciences, University of Colorado, ISPRS International Journal of Geo-Information, ISSN 2220-9964, DOI: 10.3390/igji1010032.

# **6** APPENDIX A: ACRONYMS AND ABBREVIATIONS

This is the standard Soil Moisture Active Passive (SMAP) Science Data System (SDS) list of acronyms and abbreviations. Not all of these acronyms and abbreviations appear in every SMAP SDS document.

ADT	Algorithm Development Team
AMSR	Advanced Microwave Scanning Radiometer
ANSI	American National Standards Institute
APF	Algorithm Parameter File
ARS	Agricultural Research Service
ASF	Alaska Satellite Facility
ATBD	Algorithm Theoretical Basis Document
ATLO	Assembly Test Launch and Operations
BFPQ	Block Floating Point Quantization
BIC	Beam Index Crossing
CARA	Criticality and Risk Assessment
CBE	Current Best Estimate
CCB	Configuration Control Board
CCSDS	Consultative Committee on Space Data Systems
CDR	Critical Design Review
CEOS	Committee on Earth Observing Systems
CF	Climate and Forecast (metadata convention)
CM	Configuration Management
CM	Center of Mass
CONUS	Continental United States
COTS	Commercial Off the Shelf
CR	Change Request
DAAC	Distributed Active Archive Center
DRAC	Database
DBA	Database Administrator
dB	Decibels
deg	Degrees
deg/sec	Degrees per second
deg C	Degrees Celsius
DEM	Digital Elevation Model
DFM	Design File Memorandum
DIU	Digital Interface Unit
DN	Data Number
DOORS	Dynamic Object Oriented Requirements
DOORS	Data Quality Control
DSK	Digital Skin Kernel
DVD	Digital Versatile Disc
EASE	Equal Area Scalable Earth
ECMWF	European Centre for Medium Range Weather Forecasts
	Buropean Centre for Medium Range Weather Polecasts

ECHO	EOS Clearing House
ECI	Earth Centered Inertial Coordinate System
ECR	Earth Centered Rotating Coordinate System
ECR	Engineering Change Request
ECS	EOSDIS Core System
EDOS	EOS Data Operations System
EDOS EM	
EOS	Engineering Model
	Earth Observing System
EOSDIS EPO	Earth Observing System Data and Information System Education and Public Outreach
ESDIS	Earth Science Data and Information System Project
ESDT	Earth Science Data Type
ESSP	Earth Science System Pathfinder
ET	Ephemeris Time
EU	Engineering Units
FOV	Field of View
FRB	Functional Requirements Baseline
FS	Flight System
FSW	Flight Software
F/T	Freeze/Thaw
FTP	File Transfer Protocol
Gbyte	Gigabyte
GDS	Ground Data System
GHA	Greenwich Hour Angle
GHz	Gigahertz
GLOSIM	Global Simulation
GMAO	Government Modeling and Assimilation Office
GMT	Greenwich Mean Time
GN	Ground Network
GPMC	Governing Program Management Council
GPP	Gross Primary Production
GPS	Global Positioning System
GSE	Ground Support Equipment
GSFC	Goddard Space Flight Center
HDF	Hierarchical Data Format
HK	Housekeeping (telemetry)
Hz	Hertz
HSD	Health and Status Data
ICE	Integrated Control Electronics
ICESat	Ice, Cloud and Land Elevation Satellite
IDL	Interactive Data Language
I&T	Integration and Test
ICD	Interface Control Document
IEEE	Institute of Electrical and Electronics Engineers
IFOV	Instantaneous Field of View
I/O	Input/Output

IOCIn-Orbit CheckoutIRUInertial Reference UnitISOInternational Organization for StandardizationIV&VIndependent Verification and ValidationITARInternational Traffic in Arms RegulationsI&TIntegration and TestJPLJet Propulsion LaboratorykHzKilohertzkmKilometersLANLocal Area NetworkLBTLoopback TrapLFOLow Earth OrbitLEOLow Earth OrbitLOELevel Of EffortLOMLife Of MissionLOSLoss of SignalLSKLeap Seconds KernelLZPFLevel Zero Processing FacilitymMetersMHzMonthly Management ReviewMOAMemorandum of AgreementMOCMission Operations SystemMOSMission Operations SystemMAFNavigation and Ancillary Information FacilityMSMeters per secondMSMission Operations SystemNAIFNavigation and Ancillary Information FacilityNASANational Center for Environmental ProtectionNCPNorth Celestial PoleNCSANational Center for Supercomputing ApplicationsNEDTNose Equivalent Diode TemperatureNEDNetwork Common Data FormNFSNetwork Common Data FormNFSNetwork Common Data FormNFSNetwork Common Data FormNFSNASA Integrated Services NetworkNKTNear Real TimeNOAA <td< th=""><th>IRUInertial Reference UnitISOInternational Organization for StandardizationIV&amp;VIndependent Verification and ValidationITARInternational Traffic in Arms RegulationsI&amp;TIntegration and TestJPLJet Propulsion LaboratorykHzKilohertzkmKilometersLANLocal Area NetworkLBTLoopback TrapLEOLow Earth OrbitLEOPLaunch and Early OperationsLOELevel Of EffortLOMLife Of MissionLOSLoss of SignalLSKLeap Seconds KernelLZPFLevel Zero Processing FacilitymMetersMHzMegahertzMITMassachusetts Institute of TechnologyMMRMonthly Management ReviewMOAMeerorandum of AgreementMOCMission Operations SystemMOSMission SystemMAIFNavigation and Ancillary Information Facility</th><th></th></td<>	IRUInertial Reference UnitISOInternational Organization for StandardizationIV&VIndependent Verification and ValidationITARInternational Traffic in Arms RegulationsI&TIntegration and TestJPLJet Propulsion LaboratorykHzKilohertzkmKilometersLANLocal Area NetworkLBTLoopback TrapLEOLow Earth OrbitLEOPLaunch and Early OperationsLOELevel Of EffortLOMLife Of MissionLOSLoss of SignalLSKLeap Seconds KernelLZPFLevel Zero Processing FacilitymMetersMHzMegahertzMITMassachusetts Institute of TechnologyMMRMonthly Management ReviewMOAMeerorandum of AgreementMOCMission Operations SystemMOSMission SystemMAIFNavigation and Ancillary Information Facility	
ISOInternational Organization for StandardizationIV&VIndependent Verification and ValidationITARInternational Traffic in Arms RegulationsI&TIntegration and TestJPLJet Propulsion LaboratorykHzKilohertzkmKilohertzkmLocal Area NetworkLBTLoopback TrapLEOLow Earth OrbitLEOLevel Of EffortLOMLife of MissionLOSLoss of SignalLSKLeap Seconds KernelLZPFLevel Zero Processing FacilitymMetersMHzMegahertzMHZMegahertzMITMassachusetts Institute of TechnologyMMRMonthly Management ReviewMOAMemorandum of AgreementMOCMission Operations Systemm/SMeters per secondmsMillisecondsMSMission SystemNAIFNavigation and Ancillary Information FacilityNAFNational Centers for Environmental ProtectionNCPNorise Equivalent Diode TemperatureNEDTNoise Equivalent Diode TemperatureNETNet Ecosystem ExchangeNAIFNational Center for Supercomputing ApplicationsNEDTNoise Equivalent Diode TemperatureNEENet Ecosystem ExchangeNAIFNational Center for Supercomputing ApplicationsNEDTNoise Equivalent Diode TemperatureNEENet Ecosystem ExchangeNENNASA Integrated Services Network<	ISOInternational Organization for StandardizationIV&VIndependent Verification and ValidationITARInternational Traffic in Arms RegulationsI&TIntegration and TestJPLJet Propulsion LaboratorykHzKilohertzkmKilometersLANLocal Area NetworkLBTLoopback TrapLEOLow Earth OrbitLEOLow Earth OrbitLOELevel Of EffortLOMLife Of MissionLOSLoss of SignalLSKLeap Seconds KernelLZPFLevel Zero Processing FacilitymMetersMHzMegahertzMITMassachusetts Institute of TechnologyMMRMonthly Management ReviewMOAMemorandum of AgreementMOCMission Operations SystemMSMission SystemNAIFNavigation and Ancillary Information Facility	
IV&VIndependent Verification and ValidationITARInternational Traffic in Arms RegulationsI&TIntegration and TestJPLJet Propulsion LaboratoryKHzKilohertzkmKilohertzkmLocal Area NetworkLBTLoopback TrapLEOLow Earth OrbitLEOLow Earth OrbitLOFLevel Of EffortLOMLife Of MissionLOSLoss of SignalLSKLeap Seconds KernelLZPFLevel Zero Processing FacilitymMetersMHzMegahertzMITMassachusetts Institute of TechnologyMMRMonthly Management ReviewMOAMemorandum of AgreementMOSMission Operations Systemm'sMeters per secondmsMillisecondsMSMission SystemNAIFNavigation and Ancillary Information FacilityNASANational Center for Environmental ProtectionNCPNorth Celestial PoleNCSANational Center for Supercomputing ApplicationsNEDTNoise Equivalent Diode TemperatureNESNet Ecosystem ExchangeNENNear Earth NetworkNETNear Ear	IV&VIndependent Verification and ValidationITARInternational Traffic in Arms RegulationsI&TIntegration and TestJPLJet Propulsion LaboratorykHzKilohertzkmKilometersLANLocal Area NetworkLBTLoopback TrapLEOLow Earth OrbitLEOPLaunch and Early OperationsLOELevel Of EffortLOMLife Of MissionLOSLoss of SignalLSKLeap Seconds KernelLZPFLevel Zero Processing FacilitymMetersMHzMegahertzMITMassachusetts Institute of TechnologyMMRMonthly Management ReviewMOOCMission Operations Systemm/sMeters per secondmsMillisecondsMSMission SystemNAIFNavigation and Ancillary Information Facility	
ITARInternational Traffic in Arms RegulationsI&TIntegration and TestJPLJet Propulsion LaboratoryKHZKilohertzkmKilohertzLANLocal Area NetworkLBTLoopback TrapLEOLow Earth OrbitLEOPLaunch and Early OperationsLOELevel Of EffortLOMLife Of MissionLSKLeap Seconds KernelLZPFLevel Zero Processing FacilitymMetersMHzMegahertzMTTMassachusetts Institute of TechnologyMMRMonthly Management ReviewMOAMemorandum of AgreementMOCMission Operations SystemmsMillisecondsMSMission Operations SystemMASMeters per secondMSMillisecondsMSMillisecondsMSMillisecondsMSMillisecondsMSMission Operations SystemMAFNational Center for Supercomputing ApplicationsNCPNorth Celestial PoleNCSANational Center for Supercomputing ApplicationsNEDTNoise Equivalent Diode TemperatureNESNet Earth NetworkNEENet Earth NetworkNETNear Earth NetworkNETNear Earth NetworkNEANNear Earth NetworkNEANNear Earth NetworkNEANNear Earth NetworkNEANNear Earth NetworkNEANNear Real TimeNOAANatio	ITARInternational Traffic in Arms RegulationsI&TIntegration and TestJPLJet Propulsion LaboratorykHzKilohertzkmKilometersLANLocal Area NetworkLBTLoopback TrapLEOLow Earth OrbitLEOPLaunch and Early OperationsLOELevel Of EffortLOMLife Of MissionLOSLoss of SignalLSKLeap Seconds KernelLZPFLevel Zero Processing FacilitymMetersMHzMegahertzMITMassachusetts Institute of TechnologyMMRMonthly Management ReviewMOAMeterate Resolution Imaging SpectroradiomedMOSMission Operations Systemm/sMeters per secondmsMillisecondsMSMission SystemNAIFNavigation and Ancillary Information Facility	
I&TIntegration and TestJPLJet Propulsion LaboratorykHzKilohertzkmKilometersLANLocal Area NetworkLBTLoopback TrapLEOLow Earth OrbitLEOLevel Of EffortLOMLife Of MissionLOSLeas Sof SignalLSKLeap Seconds KernelLZPFLevel Zero Processing FacilitymMetersMHzMegahertzMTMassachusetts Institute of TechnologyMMRMonthly Management ReviewMOAMemorandum of AgreementMOSMission Operations Systemm/sMeters secondsMITNavigation and Ancillary Information FacilityMOSMission Operations SystemMAFNational Aeronautics and Space AdministrationNCPNorth Celestial PoleNCSANational Center for Supercomputing ApplicationsNEDTNoise Equivalent Diode TemperatureNESNet Ecosystem ExchangeNEDTNear Earth NetworkNet COSFNetwork File System/ServerNISNNASA Integrated Services NetworkNRTNear Real TimeNOAANational Oceanic and Atmospheric AdministrationNSDCNational Snow and Ice Data Center	I&TIntegration and TestJPLJet Propulsion LaboratorykHzKilohertzkmKilometersLANLocal Area NetworkLBTLoopback TrapLEOLow Earth OrbitLEOPLaunch and Early OperationsLOELevel Of EffortLOMLife Of MissionLOSLoss of SignalLSKLeap Seconds KernelLZPFLevel Zero Processing FacilitymMetersMHzMegahertzMITMassachusetts Institute of TechnologyMMRMonthly Management ReviewMOAMemorandum of AgreementMOCMission Operations Systemm/sMeters per secondMSMission SystemNAIFNavigation and Ancillary Information FacilityNAIFNavigation and Ancillary Information Facility	
JPLJet Propulsion LaboratorykHzKilohertzkmKilometersLANLocal Area NetworkLBTLoopback TrapLEOLow Earth OrbitLEOLow Earth OrbitLEOLevel Of EffortLOMLife Of MissionLOSLoss of SignalLSKLeap Seconds KernelLZPFLevel Zero Processing FacilitymMetersMHzMegahertzMITMassachusetts Institute of TechnologyMMRMonthly Management ReviewMOAMemorandum of AgreementMOCMission Operations Systemm/SMeters per secondMSMision SystemMASMision SystemMOAMeters per secondMSMission Operations SystemMSMision SystemNAIFNavigation and Ancillary Information FacilityNAFNational Centers for Environmental ProtectionNCPNorth Celestial PoleNCSANational Center for Supercomputing ApplicationsNEDTNoise Equivalent Diode TemperatureNEENet Ecosystem ExchangeNENNear Earth NetworknetCDFNetwork Common Data FormNFSNetwork File System/ServerNISNNASA Integrated Services NetworkNRTNear Real TimeNOAANational Oceanic and Atmospheric AdministrationNSDCNational Snow and Ice Data Center	JPLJet Propulsion LaboratorykHzKilohertzkmKilometersLANLocal Area NetworkLBTLoopback TrapLEOLow Earth OrbitLEOPLaunch and Early OperationsLOELevel Of EffortLOMLife Of MissionLOSLoss of SignalLSKLeap Seconds KernelLZPFLevel Zero Processing FacilitymMetersMHzMegahertzMITMassachusetts Institute of TechnologyMMRMonthly Management ReviewMOAMemorandum of AgreementMOCMission Operations Systemm/sMeters per secondMSMission SystemNAIFNavigation and Ancillary Information Facility	
kHzKilohertzkmKilometersLANLocal Area NetworkLBTLoopback TrapLEOLow Earth OrbitLEOLow Earth OrbitLEOLevel Of EffortLOMLife Of MissionLOSLoss of SignalLSKLeap Seconds KernelLZPFLevel Zero Processing FacilitymMetersMHzMegahertzMITMassachusetts Institute of TechnologyMMRMonthly Management ReviewMOAMemorandum of AgreementMOCMission Operations CenterMODISModerate Resolution Imaging SpectroradiometerMOSMission SystemMAIFNavigation and Ancillary Information FacilityNAIFNavigation and Ancillary Information FacilityNASANational Center for Supercomputing ApplicationsNEDTNoise Equivalent Diode TemperatureNEDNet Ecosystem ExchangeNENNear Earth NetworknetCDFNetwork Common Data FormNFSNetwork Common Data CenterNOAANational Oceanic and Atmospheric AdministrationNSIDCNational Snow and Ice Data Center	kHzKilohettzkmKilometersLANLocal Area NetworkLBTLoopback TrapLEOLow Earth OrbitLEOPLaunch and Early OperationsLOELevel Of EffortLOMLife Of MissionLOSLoss of SignalLSKLeap Seconds KernelLZPFLevel Zero Processing FacilitymMetersMHzMegahertzMITMassachusetts Institute of TechnologyMMRMonthly Management ReviewMOAMemorandum of AgreementMOCMission Operations Systemm/sMeters per secondmsMillisecondsMSMission SystemNAIFNavigation and Ancillary Information Facility	
kmKilometersLANLocal Area NetworkLBTLoopback TrapLEOLow Earth OrbitLEOLow Earth OrbitLEOLevel Of EffortLOMLife Of MissionLOSLoss of SignalLSKLeavel Zero Processing FacilitymMetersMHzMegahertzMITMassachusetts Institute of TechnologyMMRMonthly Management ReviewMOAMemorandum of AgreementMOCMission Operations SystemmsMiliscondsMSMission SystemMSMission SystemNAIFNavigation and Ancillary Information FacilityNAIFNavigation and Ancillary Information FacilityNASANational Center for Supercomputing ApplicationsNCPNorth Celestial PoleNCSANational Center for Supercomputing ApplicationsNEDTNoise Equivalent Diode TemperatureNESNet Ecosystem ExchangeNENNear Earth NetworknetCDFNetwork Common Data FormNFSNetwork Common Data FormNFSNetwork Common Data FormNFSNetwork Common Data FormNFSNetwork Common Data CenterNOAANational Oceanic and Atmospheric AdministrationNSDCNational Snow and Ice Data Center	kmKilometersLANLocal Area NetworkLBTLoopback TrapLEOLow Earth OrbitLEOPLaunch and Early OperationsLOELevel Of EffortLOMLife Of MissionLOSLoss of SignalLSKLeap Seconds KernelLZPFLevel Zero Processing FacilitymMetersMHzMegahertzMITMassachusetts Institute of TechnologyMMRMonthly Management ReviewMOAMemorandum of AgreementMOCMission Operations Systemm/sMeters per secondmsMillisecondsMSMission SystemNAIFNavigation and Ancillary Information Facility	
LANLocal Area NetworkLBTLoopback TrapLEOLow Earth OrbitLEOLevel Of EffortLOELevel Of EffortLOMLife Of MissionLOSLoss of SignalLSKLeap Seconds KernelLZPFLevel Zero Processing FacilitymMetersMHzMegahertzMITMassachusetts Institute of TechnologyMMRMonthly Management ReviewMOAMemorandum of AgreementMOCMission Operations Systemm/SMeters per secondmsMilisecondsMSMission Accillary Information FacilityNAIFNavigation and Ancillary Information FacilityNASANational Center for Supercomputing ApplicationsNCPNorth Celestial PoleNCSANational Center for Supercomputing ApplicationsNEDTNoise Equivalent Diode TemperatureNESNet Ecosystem ExchangeNENNear Earth NetworknetCDFNetwork Common Data FormNFSNetwork Common Data CenterNOAANational Oceanic and Atmospheric AdministrationNSDCNational Snow and Ice Data Center	LANLocal Area NetworkLBTLoopback TrapLEOLow Earth OrbitLEOPLaunch and Early OperationsLOELevel Of EffortLOMLife Of MissionLOSLoss of SignalLSKLeap Seconds KernelLZPFLevel Zero Processing FacilitymMetersMHzMegahertzMITMassachusetts Institute of TechnologyMMRMonthly Management ReviewMOAMemorandum of AgreementMOCMission Operations Systemm/sMeters per secondmsMillisecondsMSMission SystemNAIFNavigation and Ancillary Information Facility	
LBTLoopback TrapLEOLow Earth OrbitLEOPLaunch and Early OperationsLOELevel Of EffortLOMLife Of MissionLOSLoss of SignalLSKLeap Seconds KernelLZPFLevel Zero Processing FacilitymMetersMHzMegahertzMITMassachusetts Institute of TechnologyMMRMonthly Management ReviewMOAMemorandum of AgreementMOCMission Operations CenterMODISModerate Resolution Imaging SpectroradiometerMOSMission Systemm/sMeters per secondMSMilisecondsMSMisional Aeronautics and Space AdministrationNCEPNational Centers for Environmental ProtectionNCPNoth Celestial PoleNCSANational Center for Supercomputing ApplicationsNEDTNoise Equivalent Diode TemperatureNESNet Earth NetworknetCDFNetwork Common Data FormNFSNetwork File System/ServerNISNNASA Integrated Services NetworkNRTNear Real TimeNOAANational Oceanic and Atmospheric AdministrationNSDCNational Snow and Ice Data Center	LBTLoopback TrapLEOLow Earth OrbitLEOPLaunch and Early OperationsLOELevel Of EffortLOMLife Of MissionLOSLoss of SignalLSKLeap Seconds KernelLZPFLevel Zero Processing FacilitymMetersMHzMegahertzMITMassachusetts Institute of TechnologyMMRMonthly Management ReviewMOAMemorandum of AgreementMOCMission Operations CenterMODISModerate Resolution Imaging SpectroradiomedMOSMission Operations Systemm/sMillisecondsMSMission SystemNAIFNavigation and Ancillary Information FacilityNASANational Aeronautics and Space Administration	
LEOLow Earth OrbitLEOPLaunch and Early OperationsLOELevel Of EffortLOMLife Of MissionLOSLoss of SignalLSKLeap Seconds KernelLZPFLevel Zero Processing FacilitymMetersMHzMegahertzMITMassachusetts Institute of TechnologyMMRMonthly Management ReviewMOAMemorandum of AgreementMOCMission Operations CenterMODISModerate Resolution Imaging SpectroradiometerMOSMission Operations SystemmsMillisecondsMSMeters for Environmental ProtectionNCPNational Aeronautics and Space AdministrationNCEPNational Center for Supercomputing ApplicationsNEDTNoise Equivalent Diode TemperatureNEENet Ecosystem ExchangeNENNear Earth NetworknetCDFNetwork Common Data FormNFSNetwork File System/ServerNISNNASA Integrated Services NetworkNRTNear Real TimeNOAANational Oceanic and Atmospheric AdministrationNSIDCNational Oceanic and Ice Data Center	LEOLow Earth OrbitLEOPLaunch and Early OperationsLOELevel Of EffortLOMLife Of MissionLOSLoss of SignalLSKLeap Seconds KernelLZPFLevel Zero Processing FacilitymMetersMHzMegahertzMITMassachusetts Institute of TechnologyMMRMonthly Management ReviewMOAMemorandum of AgreementMOCMission Operations CenterMODISModerate Resolution Imaging SpectroradiomedMOSMission Operations Systemm/sMeters per secondMSMission SystemNAIFNavigation and Ancillary Information FacilityNASANational Aeronautics and Space Administration	
LEOPLaunch and Early OperationsLOELevel Of EffortLOMLife Of MissionLOSLoss of SignalLSKLeap Seconds KernelLZPFLevel Zero Processing FacilitymMetersMHzMegahertzMITMassachusetts Institute of TechnologyMMRMonthly Management ReviewMOAMemorandum of AgreementMOCMission Operations CenterMODISModerate Resolution Imaging SpectroradiometerMOSMission SystemMAIFNavigation and Ancillary Information FacilityNASANational Aeronautics and Space AdministrationNCEPNational Center for Supercomputing ApplicationsNEDTNoise Equivalent Diode TemperatureNEENet Ecosystem ExchangeNENNear Earth NetworknetCDFNetwork Common Data FormNFSNetwork File System/ServerNISNNASA Integrated Services NetworkNRTNear Real TimeNOAANational Oceanic and Atmospheric AdministrationNSIDCNational Oceanic and Atmospheric Administration	LEOPLaunch and Early OperationsLOELevel Of EffortLOMLife Of MissionLOSLoss of SignalLSKLeap Seconds KernelLZPFLevel Zero Processing FacilitymMetersMHzMegahertzMITMassachusetts Institute of TechnologyMMRMonthly Management ReviewMOAMemorandum of AgreementMOCMission Operations CenterMODISModerate Resolution Imaging SpectroradiomedMOSMission Operations Systemm/sMeters per secondMSMission SystemNAIFNavigation and Ancillary Information Facility	
LOELevel Of EffortLOMLife Of MissionLOSLoss of SignalLSKLeap Seconds KernelLZPFLevel Zero Processing FacilitymMetersMHzMegahertzMITMassachusetts Institute of TechnologyMMRMonthly Management ReviewMOAMemorandum of AgreementMOCMission Operations CenterMODISModerate Resolution Imaging SpectroradiometerMOSMission Operations Systemm/sMeters per secondMSMission SystemNAIFNavigation and Ancillary Information FacilityNASANational Aeronautics and Space AdministrationNCEPNorth Celestial PoleNCSANational Center for Supercomputing ApplicationsNEDTNoise Equivalent Diode TemperatureNEENet Ecosystem ExchangeNENNear Earth NetworknetCDFNetwork Common Data FormNFSNetwork File System/ServerNISNNASA Integrated Services NetworkNRTNear Real TimeNOAANational Oceanic and Atmospheric Administration	LOELevel Of EffortLOMLife Of MissionLOSLoss of SignalLSKLeap Seconds KernelLZPFLevel Zero Processing FacilitymMetersMHzMegahertzMITMassachusetts Institute of TechnologyMMRMonthly Management ReviewMOAMemorandum of AgreementMOCMission Operations CenterMODISModerate Resolution Imaging SpectroradiomedMOSMission Operations Systemm/sMeters per secondmsMillisecondsMSMission SystemNAIFNavigation and Ancillary Information FacilityNASANational Aeronautics and Space Administration	
LOMLife Of MissionLOSLoss of SignalLSKLeap Seconds KernelLZPFLevel Zero Processing FacilitymMetersMHzMegahertzMITMassachusetts Institute of TechnologyMMRMonthly Management ReviewMOAMemorandum of AgreementMOCMission Operations CenterMODISModerate Resolution Imaging SpectroradiometerMOSMission Operations Systemm/sMeters per secondmsMillisecondsMSAANational Aeronautics and Space AdministrationNCPNational Centers for Environmental ProtectionNCPNorth Celestial PoleNCSANational Center for Supercomputing ApplicationsNEDTNoise Equivalent Diode TemperatureNEENet Ecosystem ExchangeNENNear Earth NetworknetCDFNetwork Common Data FormNFSNetwork File System/ServerNISNNASA Integrated Services NetworkNRTNear Real TimeNOAANational Oceanic and Atmospheric Administration	LOMLife Of MissionLOSLoss of SignalLSKLeap Seconds KernelLZPFLevel Zero Processing FacilitymMetersMHzMegahertzMITMassachusetts Institute of TechnologyMMRMonthly Management ReviewMOAMemorandum of AgreementMOCMission Operations CenterMODISModerate Resolution Imaging SpectroradiomeMOSMission Operations Systemm/sMeters per secondmsMillisecondsMSMission SystemNAIFNavigation and Ancillary Information FacilityNASANational Aeronautics and Space Administration	
LOSLoss of SignalLSKLeap Seconds KernelLZPFLevel Zero Processing FacilitymMetersMHzMegahertzMITMassachusetts Institute of TechnologyMMRMonthly Management ReviewMOAMemorandum of AgreementMOCMission Operations CenterMODISModerate Resolution Imaging SpectroradiometerMOSMission Operations Systemm/sMeters per secondmsMillisecondsMSMission SystemNAIFNavigation and Ancillary Information FacilityNASANational Aeronautics and Space AdministrationNCEPNorth Celestial PoleNCSANational Center for Supercomputing ApplicationsNEDTNoise Equivalent Diode TemperatureNEENet Ecosystem ExchangeNENNear Earth NetworknetCDFNetwork Common Data FormNFSNetwork File System/ServerNISNNASA Integrated Services NetworkNRTNear Real TimeNOAANational Oceanic and Atmospheric Administration	LOSLoss of SignalLSKLeap Seconds KernelLZPFLevel Zero Processing FacilitymMetersMHzMegahertzMITMassachusetts Institute of TechnologyMMRMonthly Management ReviewMOAMemorandum of AgreementMOCMission Operations CenterMOSMission Operations Systemm/sMeters per secondmsMillisecondsMSMission SystemNAIFNavigation and Ancillary Information FacilityNASANational Aeronautics and Space Administration	
LSKLeap Seconds KernelLZPFLevel Zero Processing FacilitymMetersMHzMegahertzMITMassachusetts Institute of TechnologyMMRMonthly Management ReviewMOAMemorandum of AgreementMOCMission Operations CenterMODISModerate Resolution Imaging SpectroradiometerMOSMission Operations Systemm/sMeters per secondmsMillisecondsMSMission SystemNAIFNavigation and Ancillary Information FacilityNASANational Aeronautics and Space AdministrationNCEPNational Centers for Environmental ProtectionNCPNorth Celestial PoleNCSANational Center for Supercomputing ApplicationsNEDTNoise Equivalent Diode TemperatureNEENet Ecosystem ExchangeNENNear Earth NetworknetCDFNetwork Common Data FormNFSNetwork File System/ServerNISNNASA Integrated Services NetworkNRTNear Real TimeNOAANational Oceanic and Atmospheric Administration	LSKLeap Seconds KernelLZPFLevel Zero Processing FacilitymMetersMHzMegahertzMITMassachusetts Institute of TechnologyMMRMonthly Management ReviewMOAMemorandum of AgreementMOCMission Operations CenterMODISModerate Resolution Imaging SpectroradiomeMOSMission Operations Systemm/sMeters per secondmsMillisecondsMSMission SystemNAIFNavigation and Ancillary Information FacilityNASANational Aeronautics and Space Administration	
LZPFLevel Zero Processing FacilitymMetersMHzMegahertzMITMassachusetts Institute of TechnologyMMRMonthly Management ReviewMOAMemorandum of AgreementMOCMission Operations CenterMODISModerate Resolution Imaging SpectroradiometerMOSMission Operations Systemm/sMeters per secondmsMillisecondsMSMission SystemNAIFNavigation and Ancillary Information FacilityNASANational Aeronautics and Space AdministrationNCEPNational Centers for Environmental ProtectionNCPNorth Celestial PoleNCSANational Center for Supercomputing ApplicationsNEDTNoise Equivalent Diode TemperatureNEENet Ecosystem ExchangeNENNear Earth NetworknetCDFNetwork Common Data FormNFSNetwork File System/ServerNISNNASA Integrated Services NetworkNRTNear Real TimeNOAANational Oceanic and Atmospheric AdministrationNSIDCNational Snow and Ice Data Center	LZPFLevel Zero Processing FacilitymMetersMHzMegahertzMITMassachusetts Institute of TechnologyMMRMonthly Management ReviewMOAMemorandum of AgreementMOCMission Operations CenterMODISModerate Resolution Imaging SpectroradiomeMOSMission Operations Systemm/sMeters per secondmsMillisecondsMSMission SystemNAIFNavigation and Ancillary Information FacilityNASANational Aeronautics and Space Administration	
mMetersMHzMegahertzMITMassachusetts Institute of TechnologyMMRMonthly Management ReviewMOAMemorandum of AgreementMOCMission Operations CenterMODISModerate Resolution Imaging SpectroradiometerMOSMission Operations Systemm/sMeters per secondmsMillisecondsMSMission SystemNAIFNavigation and Ancillary Information FacilityNASANational Aeronautics and Space AdministrationNCEPNational Centers for Environmental ProtectionNCPNorth Celestial PoleNCSANational Center for Supercomputing ApplicationsNEDTNoise Equivalent Diode TemperatureNEENet Ecosystem ExchangeNENNear Earth NetworknetCDFNetwork Common Data FormNFSNetwork File System/ServerNISNNASA Integrated Services NetworkNRTNear Real TimeNOAANational Oceanic and Atmospheric Administration	mMetersMHzMegahertzMITMassachusetts Institute of TechnologyMMRMonthly Management ReviewMOAMemorandum of AgreementMOCMission Operations CenterMODISModerate Resolution Imaging SpectroradiomeMOSMission Operations Systemm/sMeters per secondmsMillisecondsMSMission SystemNAIFNavigation and Ancillary Information FacilityNASANational Aeronautics and Space Administration	
MHzMegahertzMITMassachusetts Institute of TechnologyMMRMonthly Management ReviewMOAMemorandum of AgreementMOCMission Operations CenterMODISModerate Resolution Imaging SpectroradiometerMOSMission Operations Systemm/sMeters per secondmsMillisecondsMSMission SystemNAIFNavigation and Ancillary Information FacilityNASANational Aeronautics and Space AdministrationNCEPNational Centers for Environmental ProtectionNCPNorth Celestial PoleNCSANational Center for Supercomputing ApplicationsNEDTNoise Equivalent Diode TemperatureNEENet Ecosystem ExchangeNENNear Earth NetworknetCDFNetwork Common Data FormNFSNetwork File System/ServerNISNNASA Integrated Services NetworkNRTNear Real TimeNOAANational Oceanic and Atmospheric Administration	MHzMegahertzMITMassachusetts Institute of TechnologyMMRMonthly Management ReviewMOAMemorandum of AgreementMOCMission Operations CenterMODISModerate Resolution Imaging SpectroradiomeMOSMission Operations Systemm/sMeters per secondmsMillisecondsMSMission SystemNAIFNavigation and Ancillary Information FacilityNASANational Aeronautics and Space Administration	
MITMassachusetts Institute of TechnologyMMRMonthly Management ReviewMOAMemorandum of AgreementMOCMission Operations CenterMODISModerate Resolution Imaging SpectroradiometerMOSMission Operations Systemm/sMeters per secondmsMillisecondsMSMission SystemNAIFNavigation and Ancillary Information FacilityNASANational Aeronautics and Space AdministrationNCEPNational Centers for Environmental ProtectionNCPNorth Celestial PoleNCSANational Center for Supercomputing ApplicationsNEDTNoise Equivalent Diode TemperatureNEENet Ecosystem ExchangeNENNear Earth NetworknetCDFNetwork Common Data FormNFSNetwork File System/ServerNISNNASA Integrated Services NetworkNRTNear Real TimeNOAANational Oceanic and Atmospheric AdministrationNSIDCNational Snow and Ice Data Center	MITMassachusetts Institute of TechnologyMMRMonthly Management ReviewMOAMemorandum of AgreementMOCMission Operations CenterMODISModerate Resolution Imaging SpectroradiomeMOSMission Operations Systemm/sMeters per secondmsMillisecondsMSMission SystemNAIFNavigation and Ancillary Information FacilityNASANational Aeronautics and Space Administration	
MMRMonthly Management ReviewMOAMemorandum of AgreementMOCMission Operations CenterMODISModerate Resolution Imaging SpectroradiometerMOSMission Operations Systemm/sMeters per secondmsMillisecondsMSMission SystemNAIFNavigation and Ancillary Information FacilityNASANational Aeronautics and Space AdministrationNCEPNational Centers for Environmental ProtectionNCPNorth Celestial PoleNCSANational Center for Supercomputing ApplicationsNEDTNoise Equivalent Diode TemperatureNEENet Ecosystem ExchangeNENNear Earth NetworknetCDFNetwork Common Data FormNFSNetwork File System/ServerNISNNASA Integrated Services NetworkNRTNear Real TimeNOAANational Oceanic and Atmospheric AdministrationNSIDCNational Snow and Ice Data Center	MMRMonthly Management ReviewMOAMemorandum of AgreementMOCMission Operations CenterMODISModerate Resolution Imaging SpectroradiomeMOSMission Operations Systemm/sMeters per secondmsMillisecondsMSMission SystemNAIFNavigation and Ancillary Information FacilityNASANational Aeronautics and Space Administration	
MOAMemorandum of AgreementMOCMission Operations CenterMODISModerate Resolution Imaging SpectroradiometerMOSMission Operations Systemm/sMeters per secondmsMillisecondsMSMission SystemNAIFNavigation and Ancillary Information FacilityNASANational Aeronautics and Space AdministrationNCEPNational Centers for Environmental ProtectionNCPNorth Celestial PoleNCSANational Center for Supercomputing ApplicationsNEDTNoise Equivalent Diode TemperatureNEENet Ecosystem ExchangeNENNear Earth NetworknetCDFNetwork Common Data FormNFSNetwork File System/ServerNISNNASA Integrated Services NetworkNRTNear Real TimeNOAANational Oceanic and Atmospheric AdministrationNSIDCNational Snow and Ice Data Center	MOAMemorandum of AgreementMOCMission Operations CenterMODISModerate Resolution Imaging SpectroradiomeMOSMission Operations Systemm/sMeters per secondmsMillisecondsMSMission SystemNAIFNavigation and Ancillary Information FacilityNASANational Aeronautics and Space Administration	
MOCMission Operations CenterMODISModerate Resolution Imaging SpectroradiometerMOSMission Operations Systemm/sMeters per secondmsMillisecondsMSMission SystemNAIFNavigation and Ancillary Information FacilityNASANational Aeronautics and Space AdministrationNCEPNational Centers for Environmental ProtectionNCPNorth Celestial PoleNCSANational Center for Supercomputing ApplicationsNEDTNoise Equivalent Diode TemperatureNEENet Ecosystem ExchangeNFSNetwork Common Data FormNFSNetwork File System/ServerNISNNASA Integrated Services NetworkNRTNear Real TimeNOAANational Oceanic and Atmospheric AdministrationNSIDCNational Snow and Ice Data Center	MOCMission Operations CenterMODISModerate Resolution Imaging SpectroradiomeMOSMission Operations Systemm/sMeters per secondmsMillisecondsMSMission SystemNAIFNavigation and Ancillary Information FacilityNASANational Aeronautics and Space Administration	
MODISModerate Resolution Imaging SpectroradiometerMOSMission Operations Systemm/sMeters per secondmsMillisecondsMSMission SystemNAIFNavigation and Ancillary Information FacilityNASANational Aeronautics and Space AdministrationNCEPNational Centers for Environmental ProtectionNCPNorth Celestial PoleNCSANational Center for Supercomputing ApplicationsNEDTNoise Equivalent Diode TemperatureNEENet Ecosystem ExchangeNENNear Earth NetworknetCDFNetwork Common Data FormNFSNetwork File System/ServerNISNNASA Integrated Services NetworkNRTNear Real TimeNOAANational Oceanic and Atmospheric AdministrationNSIDCNational Snow and Ice Data Center	MODISModerate Resolution Imaging SpectroradiomeMOSMission Operations Systemm/sMeters per secondmsMillisecondsMSMission SystemNAIFNavigation and Ancillary Information FacilityNASANational Aeronautics and Space Administration	
MOSMission Operations Systemm/sMeters per secondmsMillisecondsMSMission SystemNAIFNavigation and Ancillary Information FacilityNASANational Aeronautics and Space AdministrationNCEPNational Centers for Environmental ProtectionNCPNorth Celestial PoleNCSANational Center for Supercomputing ApplicationsNEDTNoise Equivalent Diode TemperatureNEENet Ecosystem ExchangeNENNear Earth NetworknetCDFNetwork Common Data FormNFSNetwork File System/ServerNISNNASA Integrated Services NetworkNRTNear Real TimeNOAANational Oceanic and Atmospheric AdministrationNSIDCNational Snow and Ice Data Center	MOSMission Operations Systemm/sMeters per secondmsMillisecondsMSMission SystemNAIFNavigation and Ancillary Information FacilityNASANational Aeronautics and Space Administration	ter
m/sMeters per secondmsMillisecondsMSMission SystemNAIFNavigation and Ancillary Information FacilityNASANational Aeronautics and Space AdministrationNCEPNational Centers for Environmental ProtectionNCPNorth Celestial PoleNCSANational Center for Supercomputing ApplicationsNEDTNoise Equivalent Diode TemperatureNEENet Ecosystem ExchangeNENNear Earth NetworknetCDFNetwork Common Data FormNFSNetwork File System/ServerNISNNASA Integrated Services NetworkNRTNear Real TimeNOAANational Oceanic and Atmospheric AdministrationNSIDCNational Snow and Ice Data Center	m/sMeters per secondmsMillisecondsMSMission SystemNAIFNavigation and Ancillary Information FacilityNASANational Aeronautics and Space Administration	
msMillisecondsMSMission SystemNAIFNavigation and Ancillary Information FacilityNASANational Aeronautics and Space AdministrationNCEPNational Centers for Environmental ProtectionNCPNorth Celestial PoleNCSANational Center for Supercomputing ApplicationsNEDTNoise Equivalent Diode TemperatureNEENet Ecosystem ExchangeNENNear Earth NetworknetCDFNetwork Common Data FormNFSNetwork File System/ServerNISNNASA Integrated Services NetworkNRTNear Real TimeNOAANational Oceanic and Atmospheric AdministrationNSIDCNational Snow and Ice Data Center	msMillisecondsMSMission SystemNAIFNavigation and Ancillary Information FacilityNASANational Aeronautics and Space Administration	
NAIFNavigation and Ancillary Information FacilityNASANational Aeronautics and Space AdministrationNCEPNational Centers for Environmental ProtectionNCPNorth Celestial PoleNCSANational Center for Supercomputing ApplicationsNEDTNoise Equivalent Diode TemperatureNEENet Ecosystem ExchangeNENNear Earth NetworknetCDFNetwork Common Data FormNFSNetwork File System/ServerNISNNASA Integrated Services NetworkNRTNear Real TimeNOAANational Oceanic and Atmospheric AdministrationNSIDCNational Snow and Ice Data Center	NAIFNavigation and Ancillary Information FacilityNASANational Aeronautics and Space Administration	
NAIFNavigation and Ancillary Information FacilityNASANational Aeronautics and Space AdministrationNCEPNational Centers for Environmental ProtectionNCPNorth Celestial PoleNCSANational Center for Supercomputing ApplicationsNEDTNoise Equivalent Diode TemperatureNEENet Ecosystem ExchangeNENNear Earth NetworknetCDFNetwork Common Data FormNFSNetwork File System/ServerNISNNASA Integrated Services NetworkNRTNear Real TimeNOAANational Oceanic and Atmospheric AdministrationNSIDCNational Snow and Ice Data Center	NAIFNavigation and Ancillary Information FacilityNASANational Aeronautics and Space Administration	
NCEPNational Centers for Environmental ProtectionNCPNorth Celestial PoleNCSANational Center for Supercomputing ApplicationsNEDTNoise Equivalent Diode TemperatureNEENet Ecosystem ExchangeNENNear Earth NetworknetCDFNetwork Common Data FormNFSNetwork File System/ServerNISNNASA Integrated Services NetworkNRTNear Real TimeNOAANational Oceanic and Atmospheric AdministrationNSIDCNational Snow and Ice Data Center		
NCEPNational Centers for Environmental ProtectionNCPNorth Celestial PoleNCSANational Center for Supercomputing ApplicationsNEDTNoise Equivalent Diode TemperatureNEENet Ecosystem ExchangeNENNear Earth NetworknetCDFNetwork Common Data FormNFSNetwork File System/ServerNISNNASA Integrated Services NetworkNRTNear Real TimeNOAANational Oceanic and Atmospheric AdministrationNSIDCNational Snow and Ice Data Center		n
NCSANational Center for Supercomputing ApplicationsNEDTNoise Equivalent Diode TemperatureNEENet Ecosystem ExchangeNENNear Earth NetworknetCDFNetwork Common Data FormNFSNetwork File System/ServerNISNNASA Integrated Services NetworkNRTNear Real TimeNOAANational Oceanic and Atmospheric AdministrationNSIDCNational Snow and Ice Data Center	NCEP National Centers for Environmental Protection	
NEDTNoise Equivalent Diode TemperatureNEENet Ecosystem ExchangeNENNear Earth NetworknetCDFNetwork Common Data FormNFSNetwork File System/ServerNISNNASA Integrated Services NetworkNRTNear Real TimeNOAANational Oceanic and Atmospheric AdministrationNSIDCNational Snow and Ice Data Center	NCP North Celestial Pole	
NEENet Ecosystem ExchangeNENNear Earth NetworknetCDFNetwork Common Data FormNFSNetwork File System/ServerNISNNASA Integrated Services NetworkNRTNear Real TimeNOAANational Oceanic and Atmospheric AdministrationNSIDCNational Snow and Ice Data Center	NCSA National Center for Supercomputing Application	ons
NENNear Earth NetworknetCDFNetwork Common Data FormNFSNetwork File System/ServerNISNNASA Integrated Services NetworkNRTNear Real TimeNOAANational Oceanic and Atmospheric AdministrationNSIDCNational Snow and Ice Data Center	1 1	
netCDFNetwork Common Data FormNFSNetwork File System/ServerNISNNASA Integrated Services NetworkNRTNear Real TimeNOAANational Oceanic and Atmospheric AdministrationNSIDCNational Snow and Ice Data Center	· ·	
NFSNetwork File System/ServerNISNNASA Integrated Services NetworkNRTNear Real TimeNOAANational Oceanic and Atmospheric AdministrationNSIDCNational Snow and Ice Data Center	NEN Near Earth Network	
NISNNASA Integrated Services NetworkNRTNear Real TimeNOAANational Oceanic and Atmospheric AdministrationNSIDCNational Snow and Ice Data Center	netCDF Network Common Data Form	
NRTNear Real TimeNOAANational Oceanic and Atmospheric AdministrationNSIDCNational Snow and Ice Data Center	•	
NOAANational Oceanic and Atmospheric AdministrationNSIDCNational Snow and Ice Data Center	6	
NSIDC National Snow and Ice Data Center		
	-	ation
NVM Non-Volatile Memory		
	NVM Non-Volatile Memory	
NWPNumerical Weather Prediction		
N\A Not applicable	N\A Not applicable	

000	Out it is a Cout on Othermore and
OCO ODDNUM	Orbiting Carbon Observatory
ORBNUM	Orbit Number File
OODT	Object Oriented Data Technology
ORR	Operational Readiness Review
ORT	Operational Readiness Test
OSSE	Observing System Simulation Experiment
OSTC	One Second Time Command
PALS	Passive and Active L-Band System
PALSAR	Phased Array L-Band Synthetic Aperture Radar
PcK	Planetary Constants Kernel
PDR	Preliminary Design Review
PPPCS	Pointing, Position, Phasing and Coordinate System
PR	Problem Report
PRF	Pulse Repetition Frequency
PRI	Pulse Repetition Interval
PROM	Programmable Read Only Memory
PSD	• • • •
	Product Specification Document
QA	Quality Assurance
rad	Radians
RAM	Random Access Memory
RBA	Reflector Boom Assembly
RBD	Rate Buffered Data
RBE	Radiometer Back End
RDD	Release Description Document
RDE	Radiometer Digital Electronics
RF	Radio Frequency
RFA	Request For Action
RFE	Radiometer Front End
RFI	Radio Frequency Interference
RMS	Root mean square
RSS	Root sum square
ROM	Read Only Memory
RPM	revolutions per minute
RVI	Radar Vegetation Index
SA	System Administrator
SAR	Synthetic Aperture Radar
S/C	Spacecraft
S/C	Spin Control Electronics
SCLK	Spacecraft Clock
	1
SDP	Software Development Plan
SDS	Science Data System
SDT	Science Definition Team
SI	International System
SITP	System Integration and Test Plan
SMAP	Soil Moisture Active Passive
SMEX	Soil Moisture Experiment

SMOS	Soil Moisture and Ocean Salinity Mission
SMP	Software Management Plan
SNR	Signal to noise ratio
SOC	Soil Organic Carbon
SOM	Software Operators Manual
SQA	Software Quality Assurance
SPDM	Science Process and Data Management
SPG	Standards Process Group
SPK	Spacecraft Kernel
SQA	Software Quality Assurance
SPS	Science Production Software
SRF	Science Orbit Reference Frame
SRR	System Requirements Review
SRTM	Shuttle Radar Topography Mission
SSM/I	Special Sensor Microwave/Imager
STP	Software Test Plan
sec	Seconds
TAI	International Atomic Time
ТВ	Brightness Temperature
TBC	To Be Confirmed
TBD	To Be Determined
TBR	To Be Resolved
TCP/IP	Transmission Control Protocol/Internet Protocol
TEC	Total Electron Content
ТМ	Trademark
TOA	Time of Arrival
TPS	Third Party Software
UML	Unified Modeling Language
U-MT	University of Montana
USDA	United States Department of Agriculture
UTC	Coordinated Universal Time
V&V	Verification and Validation
VWC	Vegetation Water Content